

City of Kingston, NY OPEN SPACE PLAN

Public Visioning Workshop September 25, 2018









Welcome!

City of Kingston Open Space Plan Visioning Workshop

This project has received technical assistance from the NYSDEC Hudson River Estuary Program, and funding from an Estuary Grant.







Thank you for attending!

Agenda Tonight

5:00-5:30pm

5:30-7:00pm

7:00-7:30pm 8:00pm Intro Presentation

Resource Prioritization & Map Table Discussions


Summary Wrap Up

Library Closes





What is an Open Space Plan?



Surface, ground, watersheds, aquifers, aquifer recharge areas, floodplains, wetlands and vernal pools







10/11/01

4. Landforms and Natural Features: Features that define the landscape's character (e.g., Shawangunk Ridge)

Ulster County Open Space Resources



7. Recreation Resources: rural and urban parks, shorelines, fishing and hunting areas, trails, and tourism sites (e.g., Ulster Landing Park)



6. Cultural and Historic Resources Federal, state and locally designated

structures, sites and districts (e.g., Kingston Rondout Waterfront District)

5. Ecological Communities:

diversity of species and ecosystems. exceptional forest or plant community, unique and wildlife habitats; wetlands, shorelines (e.g., Black Creek)



CANCELLA &

mont

the part of the



What is an Open Space Plan?

Open space plans and conservation are about identifying what areas of your community are most important to protect for longterm growth and resource planning.





What is an Open Space Plan?

An **Open Space Plan** can help:

- Protect safe drinking water
- Improve flood control
- Maintain habitats for wildlife
- Reduce noise pollution
- Improve air quality
- Provide outdoor recreation
- Conserve important farmland
- Conserve scenic resources
- Steer future zoning policy
- Protect property values







The Role of the Public

Public input is crucial to this plan. The public can assist the Committee in:

- Confirming resource inventory
- Identifying community priorities and values
- Developing plan concepts
- Synthesizing a vision
- Reviewing the draft plan
- Refining the final plan
- Helping to promote the implementation of these ideas after adoption



Common Types of Recommendations

- Identifying the priority areas of town for permanent conservation or park space.
- Ways to improve access to existing open space, park and water resources.
- Identifying potential future trail connections and outdoor recreational opportunities.
- Increasing public awareness and support of local open spaces and natural resources.



Kingston, NY

Common Types of Recommendations

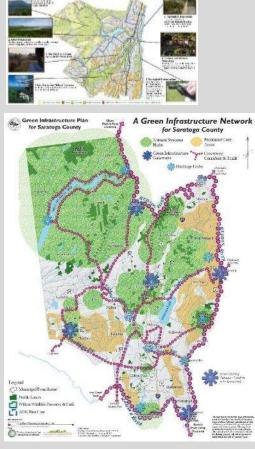
- Provide guidance for landowners who may want to conserve land.
- Strategies for funding land acquisition.
- Identification of current zoning issues which conflict with open space goals.
- Identifying ways zoning code could be modified to help protect open space resources.





VISION MAP





Ulster County Open Space Resources

PLAN DOCUMENT

TOWN OF SAUGERTIES



DRAFT - DECEMBER 2009

This project was funded by the New York State Department of Environmental Conservation's Hudson River Estuary Grants Program



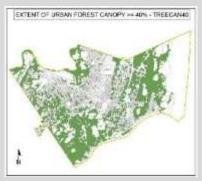




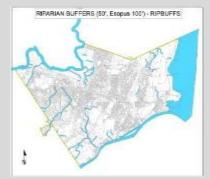


Natural Resource Inventory

FORESTS



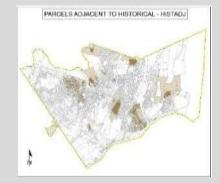
RIPARIAN BUFFERS



PARKLAND PARCELS (Brown) ADJACENT TO PARKS (Grown) - PARKADJ



HISTORIC SITES



LAND BIOLOGY



RECREATION AMENITIES



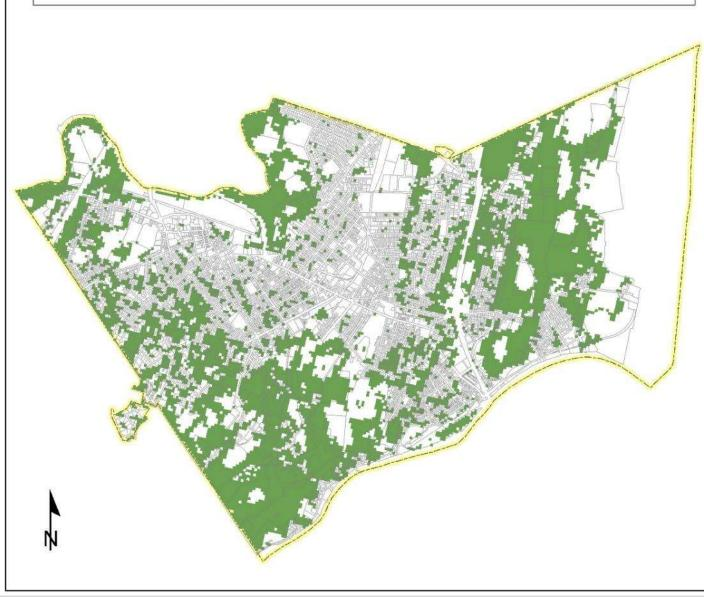
AQUATIC BIOLOGY





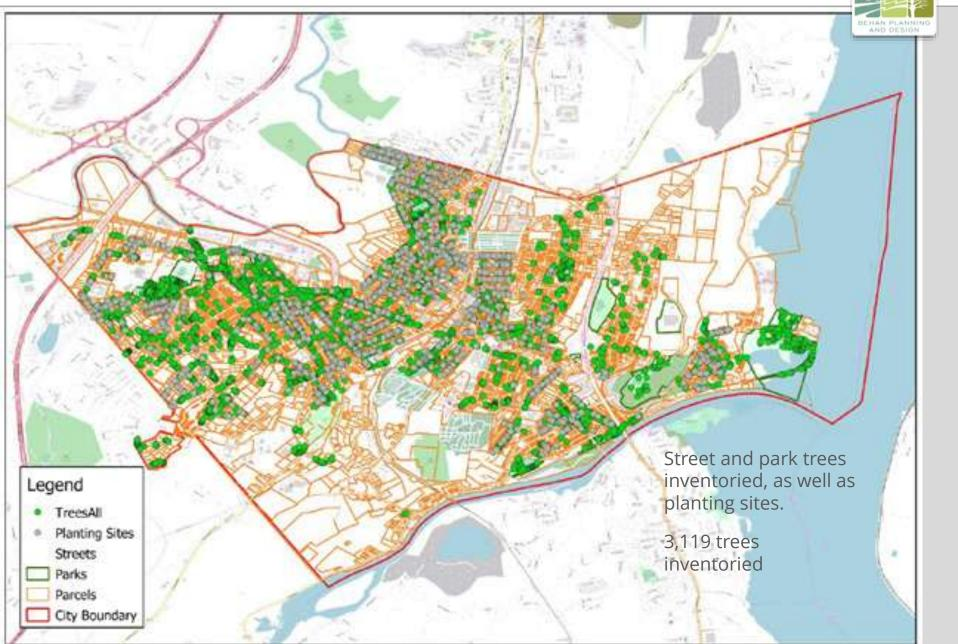


EXTENT OF URBAN FOREST CANOPY >= 40% - TREECAN40



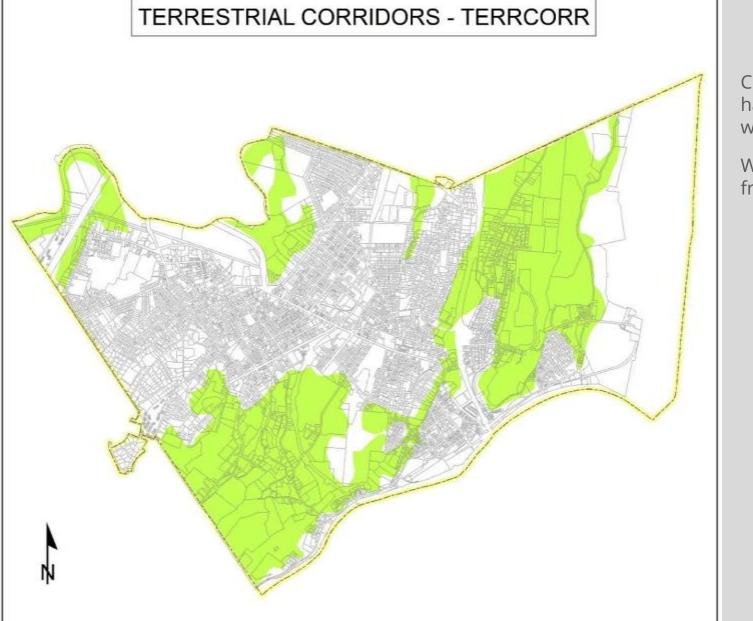
Contains significant tree canopy – greater than 40% coverage.











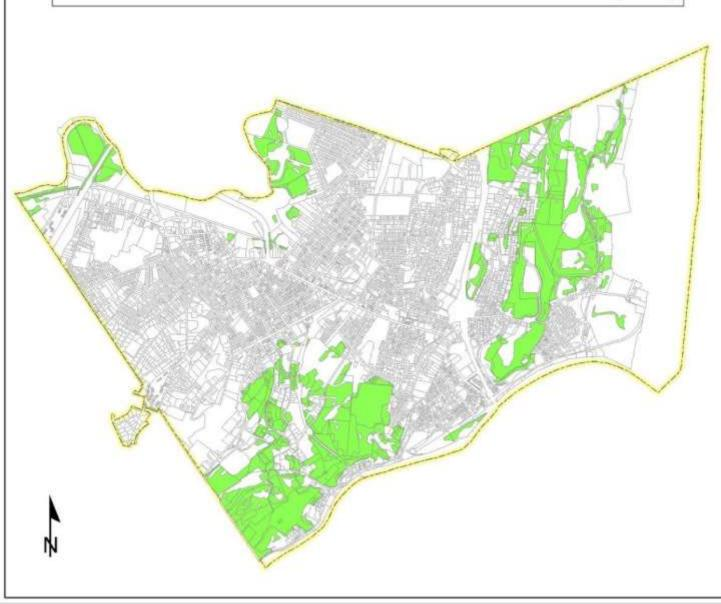
Connected areas of habitat allowing wildlife movement.

Want to avoid fragmentation.





BIOLOGICALLY IMPORTANT AREA - TERRESTRIAL (BIAT)



Contains upland areas identified with significant regional biological importance.

Non-tidal, nonaquatic habitat.

Upland hardwood forest

Upland mixed forest

Upland conifer forest

Rocky barren

Upland shrubland

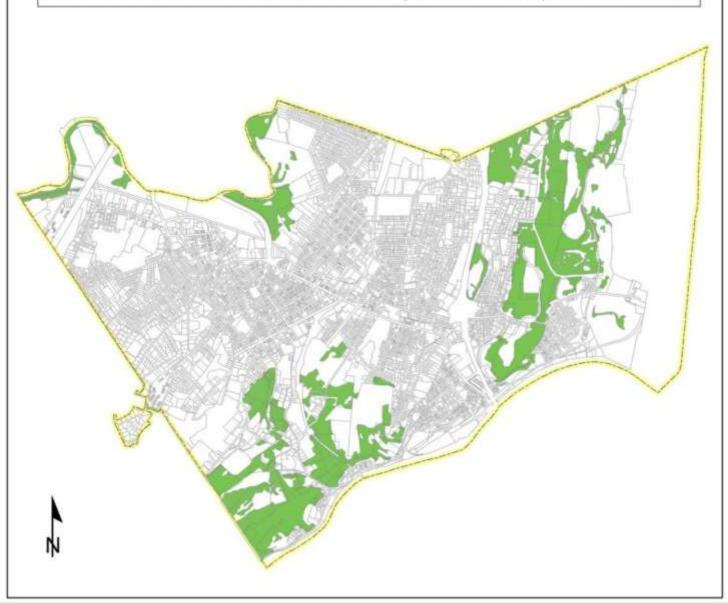
Upland meadow

Calcareous crest





MATRIX OF DOMINANT HABITAT (Urban Forest)- HABMATRIX

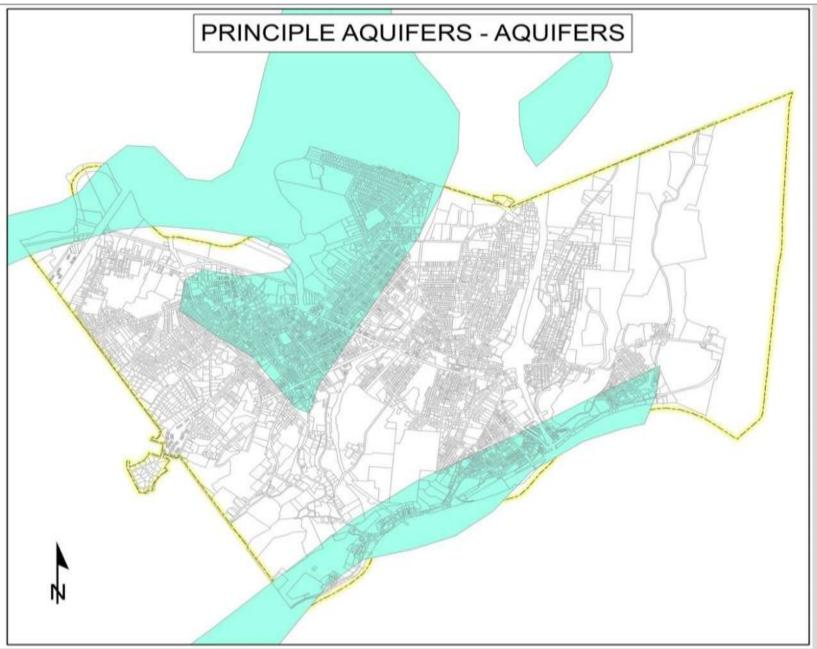


Contains areas identified with unique or underrepresented habitat types.

Upland hardwood forest

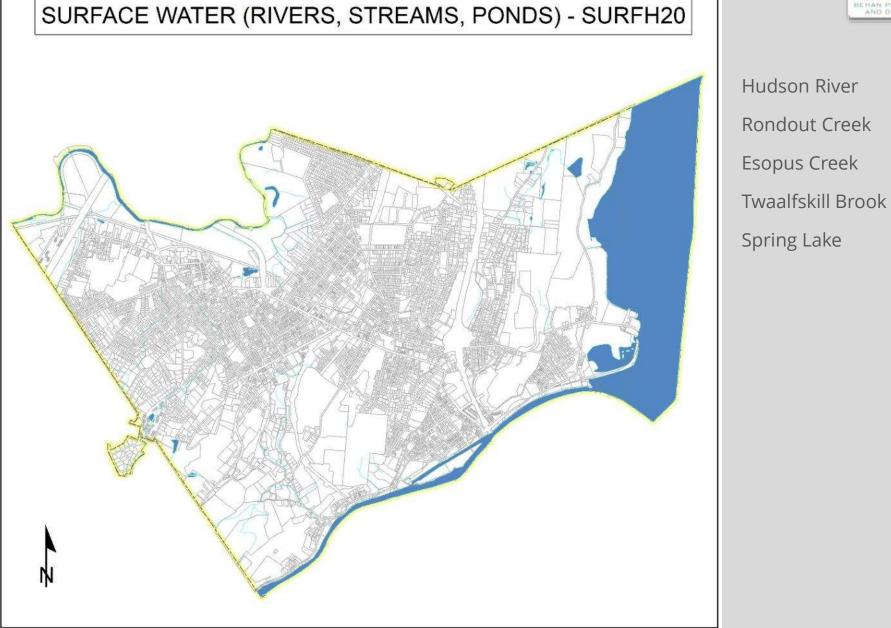






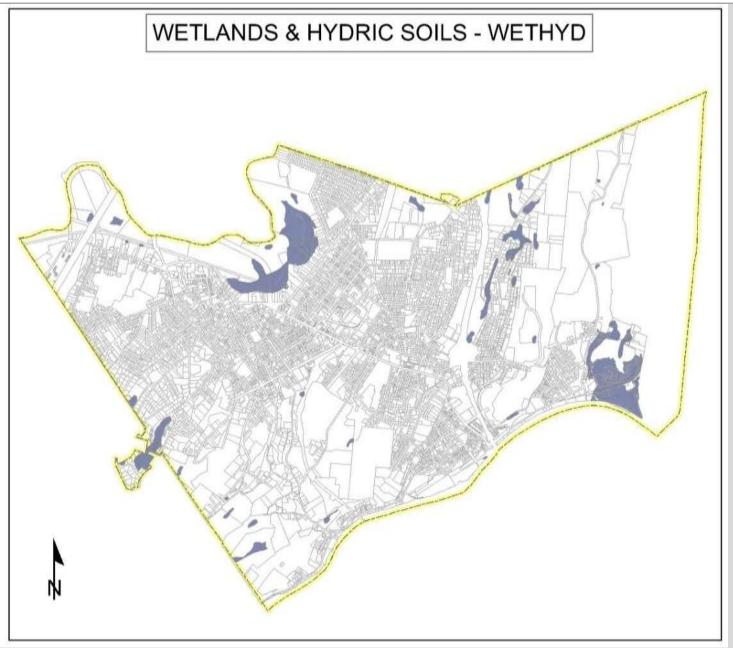












Important for filtering out pollutants from water

Help to mitigate flooding

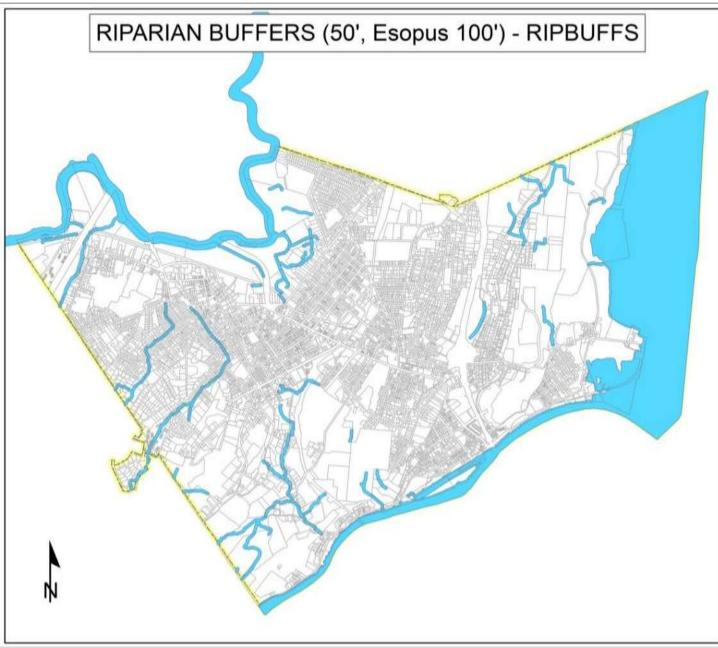
Critical habitat areas

Hydric soils are permanently or seasonally saturated

Help with the formation of hydrophitic plants







Vegetated areas adjacent to streams and rivers.

Helps to shade and protect waterway

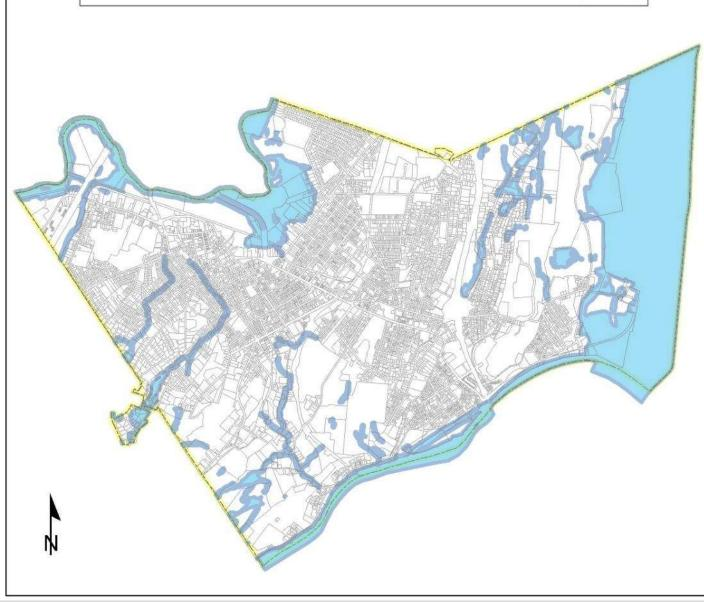
Filters pollutants

Protects local water quality.





BIOLOGICALLY IMPORTANT AREA - AQUATIC (BIAA)



Contains areas identified with significant regional biological importance.

Aquatic habitats

Wetlands

Hardwood and shrub swamp

Riparian zones

Water bodies

Submerged aquatic vegetation

Water chestnut

Marsh

Rare plants



Legend

Kingston, NY

OPEN SPACE PLAN





Location Key

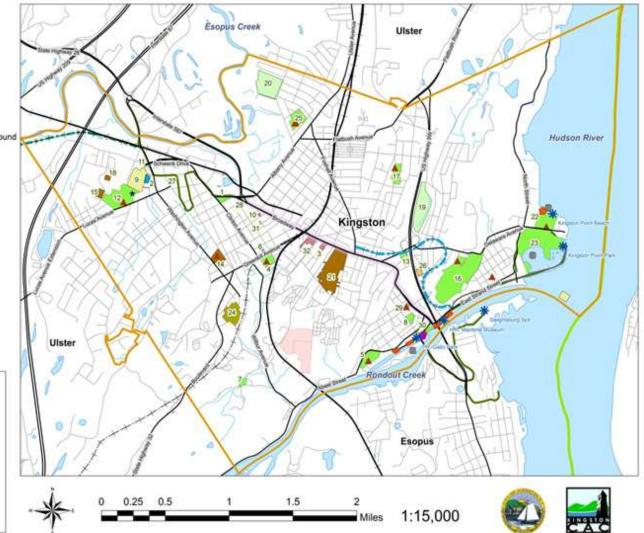
1= Academy Green 2= Andretta Pool
The Cost of States of the States of the States of States
승규가 많은 것이 다 가지 않는 것이 같이 많이 많이 많이 많이 많이 많이 많이 많이 했다.
3= Andy Murphy Midtown Center
4= Barmann Park
5= Block Park
6= Boys & Girls Club
7= Clearwater Park
8= Cornell Parl
9= Dietz Stadium
10= Everette Hodge Center
11= Firemans Park
12= Forsyth Park
13= Fourth Ward Memorial
14= George Washinton School & Playground
15≈ Harry L. Edson Elementary School
16= Hasbrouck Park
17= Hutton Park
18= J. Watson Bailey Middle School
19= J.R. Schultz Complex
20= Kingston Armory
21= Kingston High School
22= Kingston Point Beach
23= Kingston Point Park
24= Lawton Park
25≈ Loughran Park
26= Murray Street Basketball Courts
27= Peace Park
28= Policemans Park
29= Rondout Neighborhood Center
30= T.R. Gallo Park
31= Van Buren Street Park
32= YMCA

Recreational Map of Kingston, NY

Recreational amenities of the City of Kingston, Ulster County, New York. The primary data sets were from Kingston Parks and Recreation Department knowledge, records and data derived from the Recreational Master Plan. Greenway data is from the Hudson River Valley Greenway. This map was produced as part of a Natural Resources Inventory for the City of Kingston. For more information refer to the complete data inventory or contact Kingston Conservation Advisory Council. (845) 481-7339, kingstonCAC@kingston-ny.gov, http://kingston-ny.gov/kingstoncac



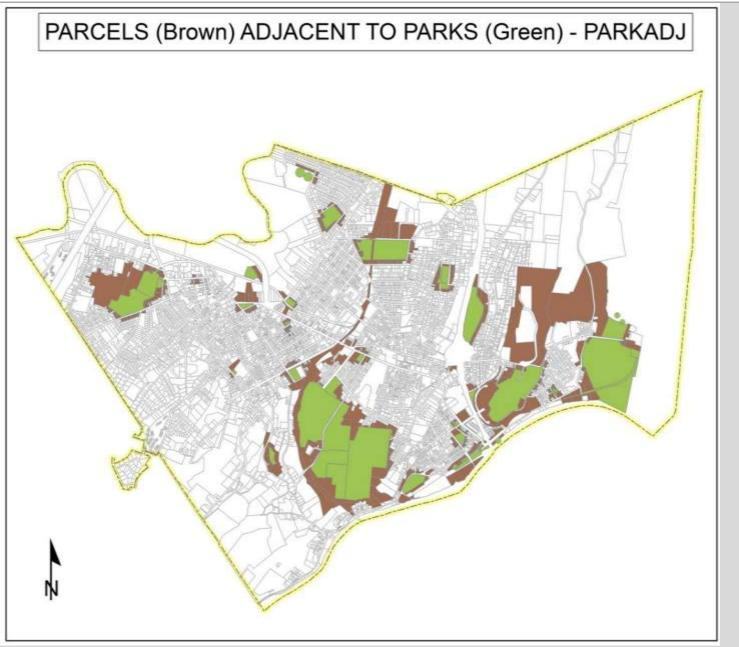
Recreational Amenities of Kingston, NY



Map Created By Matthew Akin Updatet: J. Mickelson 03/06/17







Includes parks and playgrounds

Cemeteries

Also indicates surrounding parcels which may be of interest





PARCELS ADJACENT TO HISTORICAL - HISTADJ

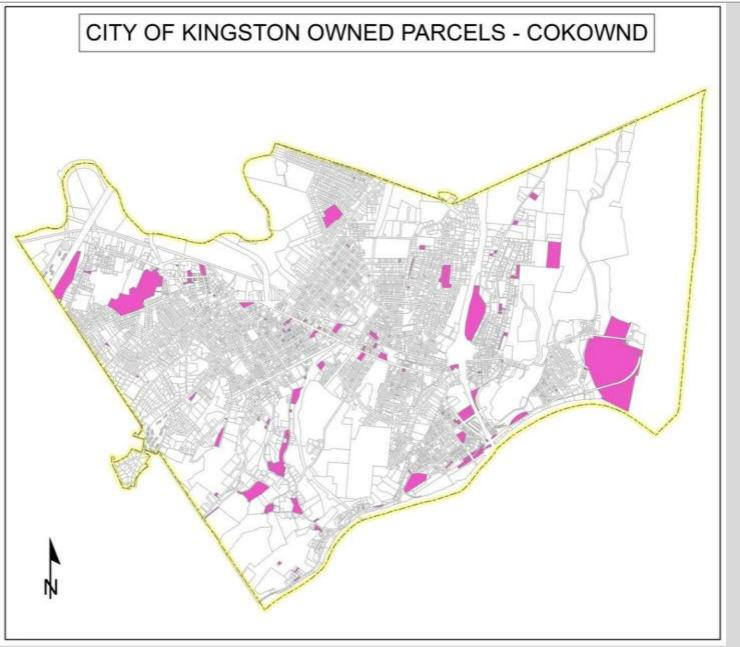


Includes protected historical property, district or feature

Also includes adjacent parcels which may be of interest







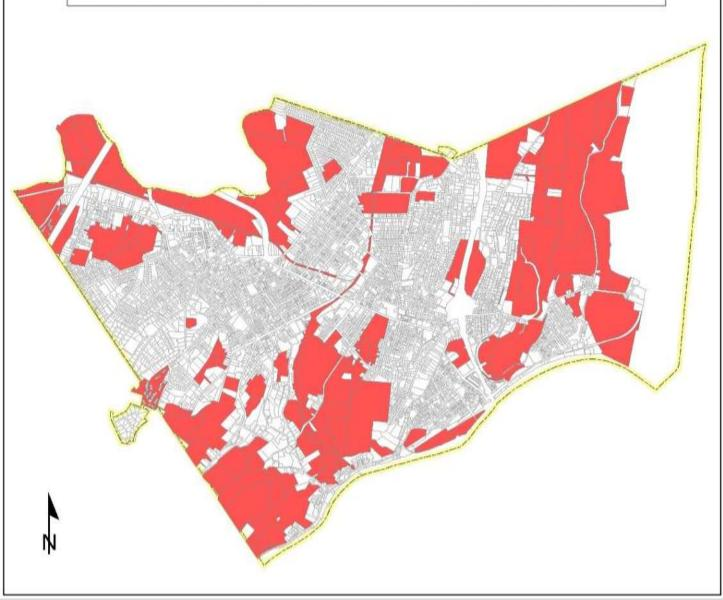
Properties owned by the City of Kingston

May have opportunity for future parks or open space





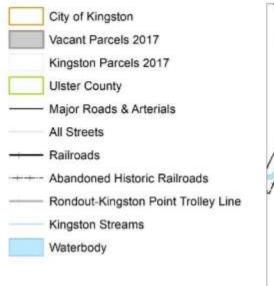
CITY OF KINGSTON PARCELS >= 5AC - PCLGTEQ5AC







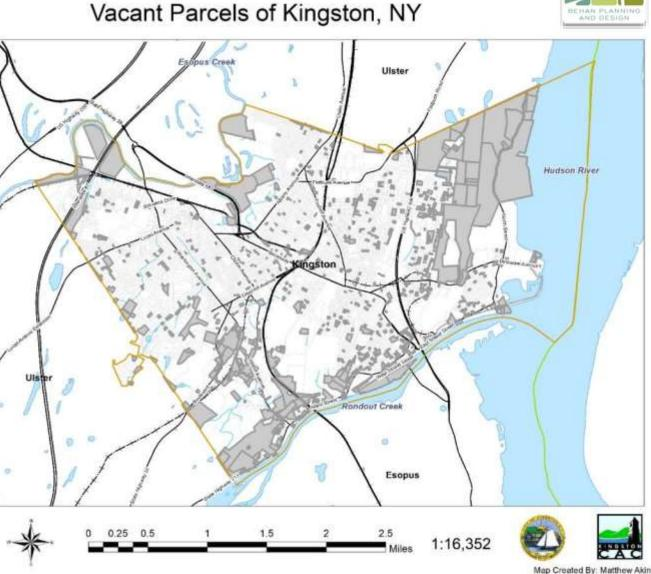
Legend



Vacant Parcels of Kingston, NY

Vacant parcels in the City of Kingston, Ulster County, New York. The data set was derived from tax parcels from the Ulster County GIS Database from their 2017 release. This map was produced as part of a Natural Resources Inventory for the City of Kingston. For more information refer to the complete data inventory or contact Kingston Conservation Advisory Council. (845) 481-7339, kingstonCAC@kingston-ny.gov, http://kingston-ny.gov/kingstoncac

June 2018

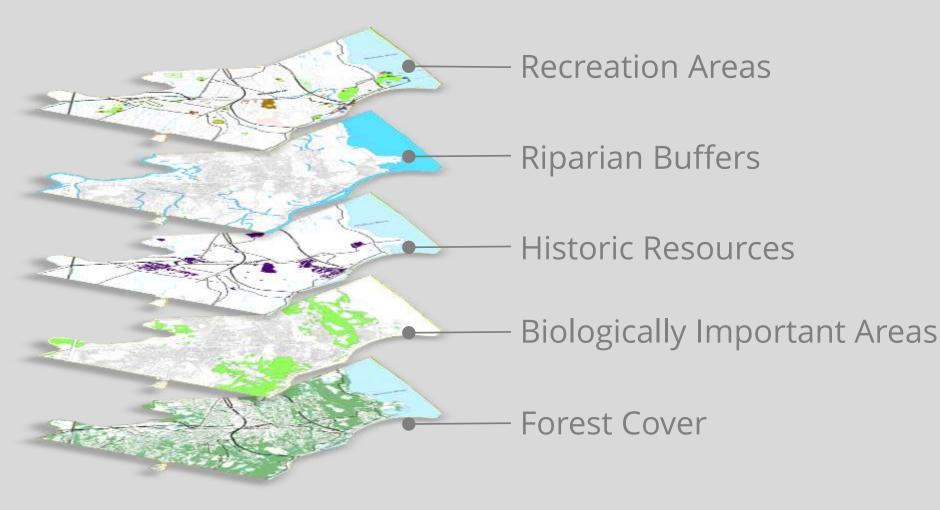


Map Updated by: J. Mickelson 2018





Using The Inventory – Spatial Analysis







Using The Inventory – Spatial Analysis



GIS suitability analysis looks at scoring elements of the inventory based on community importance.

Overlapping Resources = Priority Areas

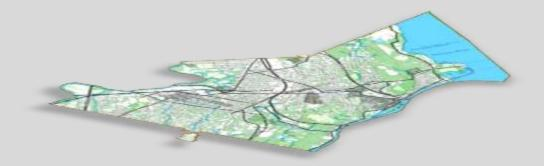




Using The Inventory – Spatial Analysis

This provides us with a technical assessment of resource priority areas...

...but we need **you** to help us identify priorities and specific areas or ideas which are important to the community.







Two Exercises Tonight

Prioritization of Resources – How much do you value the protection / improvement of the different natural and cultural resources in Kingston?

Table Mapping Discussions – Discussions at individual tables about specific areas of the city.

- Kingston City Overall
- Downtown Kingston urban center





Prioritization of Resources



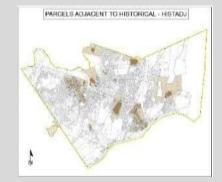


RIPARIAN BUFFERS

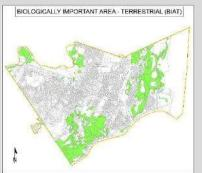


PARKLAND

HISTORIC SITES



LAND BIOLOGY



RECREATION AMENITIES



AQUATIC BIOLOGY



Where would you spend money to preserve / improve?





Prioritization of Resources

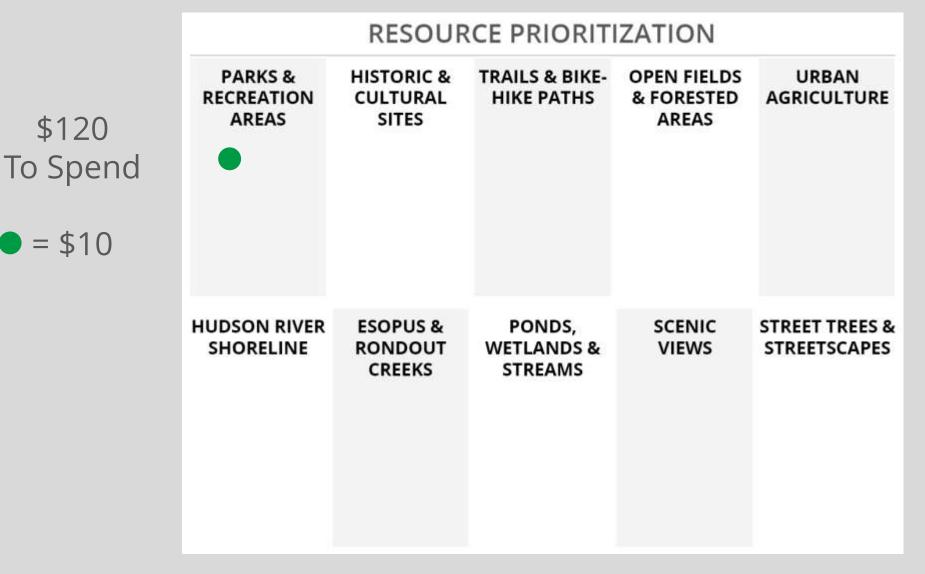






Table Mapping Discussions

City Overall



City Center

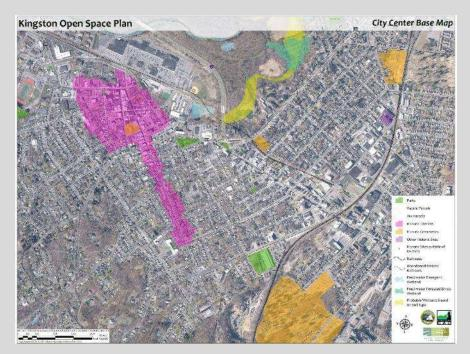




Table Mapping Discussions

- Draw on maps with markers and pens
- Make comments with stickynotes
- Discussion questions provided at each table
- Throughout this period, vote on resource priorities
- Meet back here @ 7pm
- Questions?



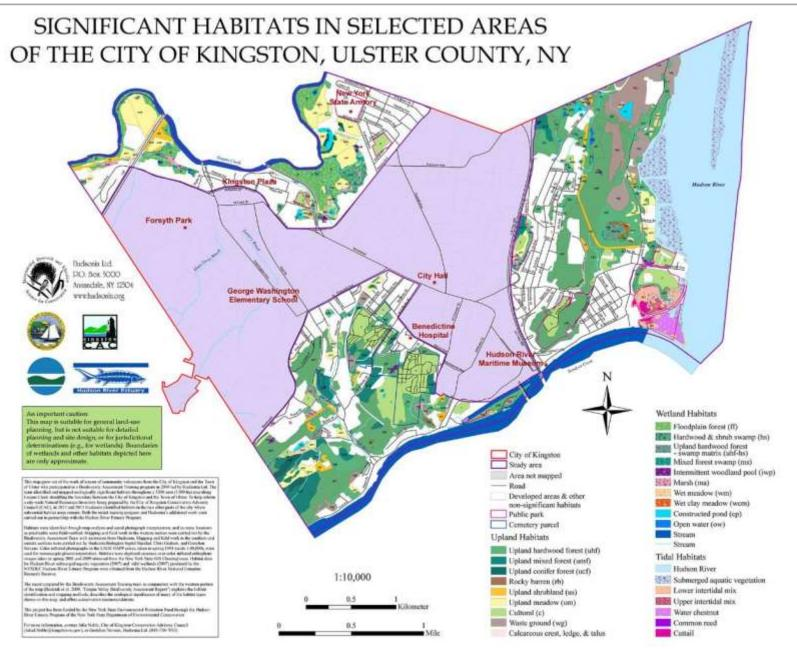




Prioritization & Table Discussions











Next Steps – After Tonight

- Document and review input from tonight
- Review ideas and priorities with CAC
- Move forward with development of draft plan







Anticipated Schedule

Part	Description	Anticipated Timeline
1	Project Kickoff & Analysis	July – August 2018
	CAC Meeting & Public Outreach Plan	
2	Public Meeting 1 - Vision	September 2018
	Develop preliminary priorities and ideas	
3	Draft Plan Prepared	Nov – Dec 2018
	Review plan with CAC	
4	Public Meeting 2 – Draft Plan	Jan 2019
	Update plan based on comments	
5	Present Final Plan	Spring 2019
	Adoption and implementation	





Next Steps – After Tonight Additional comments or

Additional comments or suggestions can be sent to the CAC at:

CAC@Kingston-ny.gov

Comments open until October 9th.







Thank you.

This project was funded in part by a grant from the Hudson River Estuary Program, a program of the New York State Department of Environmental Conservation with funding provided by the NYS Environmental Protection Fund.





112 Spring Street, Suite 305 Saratoga Springs, NY 12866

151 South Main Street, Suite 200 New City, NY 10956

www.behanplanning.com