# **City of Kingston, NY**

COMPREHENSIVE PLAN Adopted: March 16, 2016 Updated: November 12, 2020

Prepared with technical assistance from: Shuster-Turner - Planning Consultants

2025 ingston

TAR PARFORMING AR

estate Gain

#### Acknowledgements

Steven T. Noble, Mayor

**Kingston City Common Council** 

James L. Noble, Jr. - Alderman-at-large

William Carey - Majority Leader

Deborah Brown - Minority Leader

Tony Davis - Alderman

Nina Dawson - Alderman

Lynn Eckert - Alderman

Douglas Koop - Alderman

Mary Ann Mills - Alderman

Steven Schabot – Alderman

Brad Will - Alderman

#### City of Kingston Comprehensive Plan Steering Committee (CPSC)

NAME	TITLE	
James Noble	Alderman at Large/Chairman, Resident	
Suzanne Cahill	Kingston Planning Director, Resident	
Kyla Haber	Kingston Assistant Planner	
Lee Molyneaux	Past Kingston Planning Board Chairman, Resident	
Alan Aidala	Kingston High School Guidance, Resident	
John Finch	Past Kingston Planning Board, Hudson Valley Health Alliance Employee	
Kristen Wilson	CCE, Live Well Kingston Project Coordinator, Resident	
Teryl Mickens	Business Alliance of Kingston, Resident	
Marco Ochoa	Resident	
Reynold Scott-Childress	SUNY Professor, Resident	
Gregg Swanzey	Kingston Director of Eco. Devel. & Strategic Partnerships, Resident	
Patricia Murphy	Friends of Historic Kingston, Writer, Resident	
Thomas Collins	Commercial Real Estate Broker	
COMMON COUNCIL LIAISONS (Jan 2014)		

**Minority Leader** Alderwoman Debra Brown, Alderman Brad Will - Ward 3 Alderman



#### Comprehensive Plan Advisory Committee (CPAC)

Dennis Doyle	Ulster County Planning Director
Kevin Gilfeather	Kingston Superintendent of Recreation
Toni Roser	Kingston Transit Supervisor
Ralph Swenson, PE	City Engineer
Michael Schupp	Superintendent Kingston Department of Public Works
Judith Hansen	Superintendent Kingston Water Department
Nancy Donskoj	Arts and Business Advocate
Julie Noble	Kingston Environmental Educator

#### Technical Consultants

Shuster - Turner - Planning Consultants

A cooperative effort of:

Shuster Associates - Stone Ridge, NY

Turner Miller Group - Suffern, NY

Planit Main Street, Inc. - Rock Hill, NY

Grant & Lyons, LLP - Legal Consultants

George M. Janes & Associates - Visualization Consultants









## Contents

Introduction	1
Local and Regional Setting	7
Vision	14
Chapter 1-Plan: Overview	17
Chapter 2-Plan: Housing	25
Chapter 3-Plan: Open Space Resources	29
Chapter 4-Plan: Economic Development	32
Chapter 5-Plan: Transportation and Mobility	41
Chapter 6-Plan: Historic Resources	51
Chapter 7-Plan: Public Facilities	57
Chapter 8-Plan: Midtown Core Area	61
Chapter 9-Plan: Uptown Core Area	81
Chapter 10-Plan: Rondout Core Area and Hudson River Waterfront.	87
Chapter 11-Plan: The Future	94
Appendix A – Timing and Responsibility	
Appendix B – Open Space Plan (Adopted Nov. 2020)	

# Introduction

### Background

Kingston 2025 is the first unified and comprehensive evaluation of the land use and settlement pattern within the City of Kingston since the original Comprehensive Plan was written in 1961. The original 1961 plan was a Comprehensive Development Plan in the strictest sense. It prescribed a precise mix of land uses on a block-by-block basis to achieve the open space, housing, commercial and employment goals of the City. It identified specific street improvements and for the Uptown business area, it even included a very specific physical plan including a pedestrian mall, which was never constructed. It goes without saying that in the 50+ years since preparation of the 1961 Plan that Kingston has changed dramatically.

Since 1961, the City has made a number of changes to its land use regulations, some proactive based on study and planning, others reactive based on certain evolving trends or in response to specific development proposals. The City of Kingston has continuously undertaken focused land use studies since the 1980s. The following is a list of plans commissioned by the City, County or other institutions that contain land use recommendations for the City over the last 25 years and prior to preparation of this Comprehensive Plan:

- Local Waterfront Revitalization Plan (LWRP)
- Waterfront Implementation Plan
- UCP Management Plan (Heritage Area Plan)
- UC Transportation Council Plans
  - o Intermodal Facility Site Location And Conceptual Design Analysis
  - Route 32 at Fair Street Intersection Study (2006)
  - o Uptown Stockade Area Transportation Plan (2009)
  - City of Kingston / Town of Ulster Quiet Zone and Pedestrian Safety and Mobility Analysis: 2006
  - o I-587 Intersection Study
  - o Ulster County Non-Motorized Transportation Plan
  - Washington Avenue Corridor Study
- Kingston Climate Action Plan (2012) and 2010 Community-Wide & Local Government Operations Energy and Greenhouse Gas Emissions Inventory
- Central Broadway Plan
- Broadway West Plan
- Hudson Landing Proposed Development Design Book
- Land Use and Zoning Analysis for County Owned Properties in the City of Kingston and Town of Ulster
- Economic Base Diversification Master Plan

The sheer volume of relevant planning documents indicates the desire of the City for ordered and well-planned growth.



The problem confronting Kingston in late 2011, when the Comprehensive Plan update process began, was that these plans were disparate. They were prepared at various times, by various interests and their focus varied in geographic relevance. Because of this, their recommendations were at times inconsistent. Additionally, because of the sheer volume of planning documents, the City was unlikely to look to this broad catalog of plans for guidance as new concerns evolved. The City's planning policies had become unwieldy.

To remedy this the City undertook the update of its 1961 Comprehensive Plan. Originally conceived as a necessary update required to update and streamline the City's development regulations, the City quickly came to understand the value of the Comprehensive Planning Process as a means to engage the public, look to old problems with fresh perspectives, compile the extensive catalog of preceding planning work, and to focus attention on areas of the City that had not been the subject of intensive previous planning.

### What is a Comprehensive Plan?

A comprehensive plan is a document prepared by a local government that looks at the interrelated functions of a community, establishes aspirations based on public and stakeholder input and establishes strategies to achieve those aspirations by coordinating the efforts of local government staff, departments and regulatory boards, and to a lesser extent, those efforts of higher layers of government such as the County, State and Federal governments. At its core, a comprehensive plan is a document that sets a destination for a community and maps a course to get there.

A Comprehensive Plan is not required under New York State Law. However, New York State law requires that zoning, if adopted by a City, be in harmony with a "well considered plan." Generally, all actions of the City Council, departments and regulatory boards should be consistent with the Comprehensive Plan. New York State Legislative statutes enacted since 1993 have required local and state government review of local actions to determine whether they are consistent with the comprehensive plan. Additionally, other government agencies, whether they be adjoining communities or higher levels of government, must consider the policies and goals of the Comprehensive Plan when considering actions that may impact the City.

Before the City Council adopts a new plan or any amendments to the existing plan, the City will hold a public hearing in order to allow for comments from City residents and other interested parties. This updated comprehensive plan will be subject to the provisions of the State Environmental Quality Review Act (SEQRA) under article eight of the New York State Environmental Conservation Law. Once the plan is adopted by the City Council it will remain on file in the City Planning Office. The adopted Comprehensive Plan shall be reviewed for relevance **REGULARLY** to ensure the document continues to adequately meet the needs of the City.

This plan sets forth goals and objectives for the City as a whole, while specifically focusing on areas including Uptown, Midtown and the Rondout/Waterfront areas. For the Rondout and Uptown areas, this plan largely consolidates the planning work performed previously. For Midtown this plan includes new policies for revitalizing this challenged area of the City that has seen the departure of its core industries, and that has developed around an obsolete auto-dependant, small-lot strip corridor.

Balancing economic development while retaining and fostering the highest quality of life for the City's residents is of the greatest importance in this planning effort.

### Process

In order to prepare this plan the City created a Comprehensive Plan Steering Committee (CPSC) and Advisory Committee (CPAC) which consisted of members of the City Council, Planning Board, Zoning Board, Community Development Agency, Planning Staff and citizens from a broad range of backgrounds including business, civic and environmental organizations to provide a range of perspectives on planning and development issues.

The CPSC/CPAC has convened a number of times to pour over the significant catalog of existing planning studies and to discuss issues confronting the City. Shuster-Turner, the planning consultant, has prepared and compiled a number of planning studies including:

- Existing Land Use Maps; •
- **Environmental Constraints Maps;** .
- Public Facilities Maps;
- City Staff and Departmental Interviews; ٠
- **Review and Report on Past Planning Efforts;**
- **Review of Variances;**
- Review of Statutory and Case Law Compliance of Existing Codes;
- Consistency of Land Use and Zoning analysis;
- Demographic conditions analysis.

The CPSC/CPAC then embarked on a three-phased public outreach effort. This effort was comprised of:

- Online and paper surveys on a number of topical areas including opinion on existing conditions; support for potential policies; and prioritization of existing needs;
- Identification of Strengths, Weaknesses, Opportunities and Threats (SWOT) in a small-group workshop meeting;
- Online submission of suggestions through the City website;

These prior reports, analyses and public outreach processes culminated in the development of a Vision for the City, adopted by the Steering Committee and upon which the second phase of plan preparation is based.

While the process of Plan reconnaissance was ongoing, additional plans, studies and initiatives by City Agencies and not-for-profits were in preparation. Shortly after the Vision was adopted by the CPSC/CPAC, several of these plans were introduced to the CPSC/CPAC through a series of presentations.



These include:

- Kingston Parks and Recreation Master Plan adopted by the Common Council in January of 2013;
- Kingston Urban Agricultural Initiative accepted by the Common Council in February 2014 and forwarded to the Plan consultants for consideration;
- Planning for Rising Waters: Final report of the City of Kingston Tidal Waterfront Flooding Task Force adopted by the Common Council on November 12, 2013;
- Kingston Bluestone Survey Final report presented to Common Council November 2013;
- Complete Streets Advisory Council Draft plan presented to Common Council in September of 2011;
- Kingston Conservation Advisory Council Natural Resource Inventory Continues to be under preparation, however, three preliminary reports have been provided including:
  - Preliminary Review of Open Space and Natural Resources for the City of Kingston, NY DRAFT December 2013
  - Natural Areas and Wildlife in Your Community: A Habitat Summary Prepared for the City of Kingston (May 2014)
  - Significant Habitats in Selected Areas of the City of Kingston (2014)
- Trolley Museum of New York Potential to extend Trolley service along the waterfront and to downtown (Midtown).
- Patricia Murphy a local historian addressed the CPSC with recommendations to protect historic resources;

It is noted, that following commissioning of this plan update, Ulster County, at the request of the City, initiated a transportation plan for the Broadway Corridor in Kingston that includes a land use element in its scope of work. This Broadway Corridor transportation plan dovetails with the intensive focus of this plan on Midtown. It has been determined, that these two plans should proceed cooperatively in developing strategies for this critical area of the City. This ensures that the County and City will proceed with compatible policies for revitalization.

Also following the adoption of the Vision, the City Community Development Agency has selected consultants to prepare its Phase 3 Brownfield Opportunity Area Plan. This Plan will likely contain relevant land use recommendations that will need to be considered in future plan updates.

### **State Environmental Quality Review**

State Environmental Quality Review (SEQR) identifies the adoption of a municipality's land use plan as an action that is presumed likely to have a significant impact on the environment. SEQR particularly recommends that a City prepare a Generic Environmental Impact Statement (Generic EIS) for the adoption of a Comprehensive Plan.

Generic EISs are broader than site- or project-specific EISs. Because a Comprehensive Plan only sets policy governing future land use and land development, and because zoning only regulates land use and land development, details as to site-specifics (location, size, topography, environmental resources,



habitat, social setting, etc.) and to project-specifics (square footage, height, operational and construction parameters, etc.) are not available. Therefore SEQR requires that Generic EISs should discuss the logic and rationale for the choices advanced.

SEQR instructs municipalities to base Generic EISs on conceptual information and to identify important natural resources, important cultural features, patterns and character. Generic EISs should discuss the implications of policies that narrow future options (such as regulations) as well as analyze hypothetical situations that are likely to occur (such as increased population with increasing areas where residential development is permitted). (See 6 NYCRR 617.10)

Kingston 2025 by its very nature is its own Generic EIS. The Plan analyses existing and evolving concerns which the City is confronting, considers the existing built and regulatory environment, considers market pressures and proposes policies that will serve to achieve the social and economic needs of the community as well as mitigate potential impacts currently threatening natural, historic and cultural resources under baseline conditions.

However, in balancing the triad of social, economic and environmental needs, a policy intended to achieve one factor, may result in impacts to others. For example, the provision of affordable housing to achieve social equity, may result in economic impacts from higher demand for tax-funded services and could result in increased traffic due to higher densities typical of affordable housing.

Because of this, Kingston 2025 not only describes existing conditions, and the policies sought to achieve the City's goals, but a Generic Environmental Impact Discussion follows each objective proposed in this Plan. That Generic Environmental Impact Discussion serves as a consideration of environmental, economic and social impacts that may occur as a result of proposed policies and discusses the implications of these policies and the reasoning of the City in balancing the social, economic and environmental needs.

This document serves as the Generic Environmental Impact Statement for the policies and recommendations contained herein. Because of this, thresholds and criteria are established and have been incorporated throughout the policies of this document, and within which environmental impacts are anticipated to be minimized to the maximum extent practicable. In adopting these policies, Kingston has considered a range of acceptable alternatives, and found that among this range of acceptable alternatives, and in consideration of economic and social needs of the community, the policies contained herein best mitigate environmental impacts, while most effectively achieving the City's Vision.

### Format

Kingston 2025 is intended to be a concise and eminently usable document. The Plan relies on significant analysis of existing conditions, prior planning studies, and public outreach. Were all of this background included in the document, the Plan would be extremely unwieldy and its usefulness severely limited. Nevertheless, this document appends by reference the Kingston 2025 Online Data book at <u>www.kingston-ny.com/2025</u>. This data book will be an online repository of the adopted plans and background information upon which this plan has been developed.



Further, this Plan has been organized into several chapters including:

- Introduction A description of process and background
- Local and Regional Setting A very brief description of the existing locational, historic and physical disposition of the community
- Vision The Vision Statement developed by the CPSC/CPAC that has guided plan preparation and should guide future decisions by government
- Plan The Plan section of Kingston 2025 is broken up into several chapters covering subject matter and specific geographic areas of the City as set forth below. Each section is organized with a brief introduction, one or more "goals," which are broad aspirational statements, "objectives," which are more detailed targets to be achieved and "strategies" which are policy recommendations to achieve those targets. It should be clearly noted that the City intends to work toward achieving objectives, even where strategies are not identified. Further, the strategies listed are not exhaustive. The City should continue to develop strategies in order to achieve the objectives, and update the plan with new strategies (or remove strategies that have been implemented or are found to be ineffective) as often as possible. Lastly a Generic Environmental Discussion is included discussing the strategies being recommended.
  - o **Overview**
  - o Housing
  - o Open Space Resources
  - o Economic Development
  - Transportation and Mobility
  - o Historic Resources
  - Public Facilities
  - o Midtown Core Area
  - o Uptown Core Area
  - o Rondout Core Area and Hudson River Waterfront
  - o Future
- Timing and Responsibility This section is a matrix that not only summarizes the recommendations of the plan, but sets a target time frame for implementation, identifies the City Agency or Department with primary responsibility and any potential strategic partners involved.



# **Local and Regional Setting**

Kingston is located on the Hudson River in the Mid-Hudson Region of the Hudson Valley. It is the County Seat, has excellent highway access along the New York State Thruway and is in close proximity to both New York City and the City of Albany. Kingston also is a gateway to the Catskills, which, along with the Hudson River waterfront on its eastern border, lends a bucolic, rural backdrop to the distinctly urban City environment.

#### History

The village of Kingston was originally founded in 1652 as a farming settlement and named Esopus after a Native American tribe of the Lenni Lenape that inhabited the area. The Dutch settlement was then renamed to Wiltwijk, which became Kingston, when the English took possession.

For a brief time in 1777, the Village of Kingston became the first capital of New York, when New York City was occupied by the British and Albany was in danger of attack from the North. In October 1777, General Vaughn was sailing north on the Hudson River to rendezvous with General Burgoyne in Albany, when Burgoyne's Army was defeated at Saratoga. General Vaughn instead disembarked on the shores of the Rondout marching on the Capital. Vaughn's army burnt 300 buildings to the ground, but many of the walls of the stone buildings remained and the Village was rebuilt, with many of the buildings preserved to this day located around the Stockade District.

In 1872, the Village of Kingston, hamlet of Wilbur and the Village of Rondout, which was the eastern terminus of the Delaware and Hudson Canal merged to form the City of Kingston. At the time the region was deeply involved in the shipment of materials to New York City, including bluestone mined in the Catskills, limestone for



"In 1872, the Village of Kingston, hamlet of Wilbur and the Village of Rondout, which was the eastern terminus of the Delaware and Hudson Canal merged to form the City of Kingston."

- History of Kingston

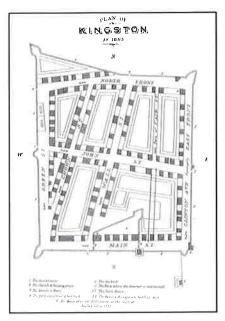
cement mined from Ponckhockie and other areas of Ulster County, brick manufactured along the Rondout Creek and Hudson River and coal originating in the Pocono Mountains and transported east on the D&H Canal to the port at Rondout.



### **Existing Neighborhoods**

Because of its being founded in a merger of two villages, Kingston has become a City of neighborhoods. "Uptown" corresponds with the original Village of Kingston and is located at the western end of the City. It is generally noted for its historic stone houses and three-story mixed-use buildings, pedestrian scale commercial streets, and County offices. This area is also identified as the "Stockade District", an area designated on the National Register of Historic Places, that is an eight-block area originally demarcated by raised berms and stockade walls upon which the original Dutch settlement was situated.

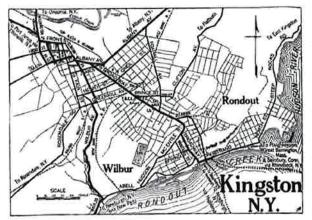
At the eastern end of the city is the "Rondout" area corresponding with the original Village of Rondout. It is also noted for historic mixed-use pedestrian scale commercial streets, but of four-story heights, and dominated by restaurants and recreational uses, as well as some continuing active water-dependent industry along the Rondout Creek.



These two original community centers are linked by Broadway. At the center of this linkage is "Midtown" a district that concentrated many of the community facilities of the two merged villages -City Hall, the central post office, the original armory, Kingston Hospital, Kingston High School among

others. The area was more recently built up than the two villages, much of it heavier commercial and manufacturing uses located at a confluence of rail lines in the center of the City. This area was historically dominated by the Textile industry, but since has become a regional center for Arts and Cultural uses.

Several other smaller neighborhoods sprang up three centers, including around these Ponckhockie, located near the confluence of the Rondout Creek and Hudson River and Wilbur, a more rural area located in the southern area of the City.



### **Regional Accessibility**



Primary regional access to Kingston is from Exit 19 of the New York State Thruway (Interstate 87). Other regional access is provided via Route 9W to the south; Route 32 which provides access to the south and to the Town of Ulster to the north; Route 28 which provides access to the Catskills to the west. The Kingston-Rhinecliff Bridge (NY State Route 199) provides a crossing of the Hudson River approximately 2 miles north of the City.

Regional bus service is provided by Adirondack Trailways from Uptown Kingston. Regional train service is provided by Amtrak from Rhinecliff directly across the Hudson River from Ponckhockie and Metro-North service providing access to the New York City metropolitan commuter rail system is available from Poughkeepsie approximately 20 miles to the south. Metro-North provides rail access to New York City and multiple lines radiating from three train hubs in Manhattan and Secaucus, New Jersey provide access to the New York City commuter shed including New Jersey, Long Island, Connecticut and the lower Hudson Valley. Regional air service is provided from Stewart International Airport 39 miles to the south in the Town of New Windsor or 65 miles to the north from Albany International Airport. General Aviation access is available at the Kingston-Ulster Airport, approximately three miles north of the City, but this airport has a limited runway length that precludes use by all but the smallest general aviation jets.

The City also contains the active West Shore Hudson River freight rail line owned by CSX. This line runs from Albany south to NJ and provides access to the national rail freight network.

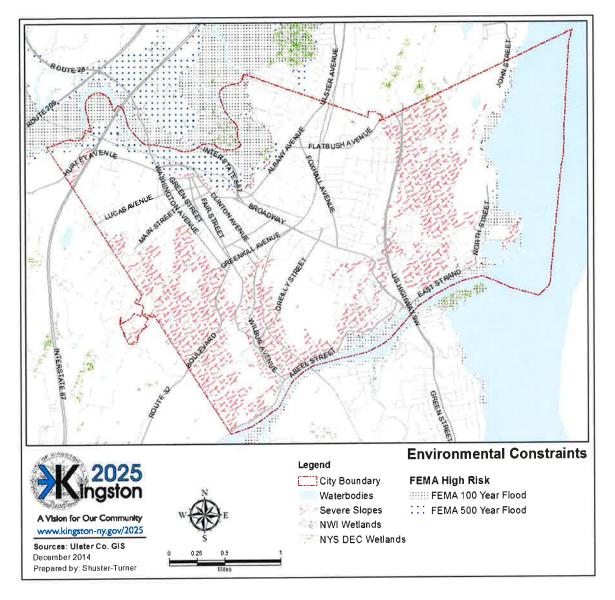
#### **Physically Constrained Land**

The City has several areas that are not suitable for intensive future development. This principally involves existing flood hazard areas, wetlands, steep slopes, as well as low-lying areas along the tidal Hudson River and Rondout Creek. Not surprisingly, most of these lands have remained generally undeveloped. One exception to this is the flood hazard area along the Hudson River and Rondout Creek, where water access first fueled water-dependent industry, and later transitioned to the current mix of restaurant, entertainment, recreational and cultural uses alongside remnant industry and brownfields.

Where existing areas remain underdeveloped in these regions of the City, the City should consider significantly restricting future development. Generally, significantly physically constrained lands would best be limited to use for agriculture, open space, recreation, and rural-density residential. Physically constrained lands are shown in Figure 6 as the gray hatched areas.

Further exploration of these physically constrained areas is likely not necessary as these areas are generally undeveloped and not suited for future development.



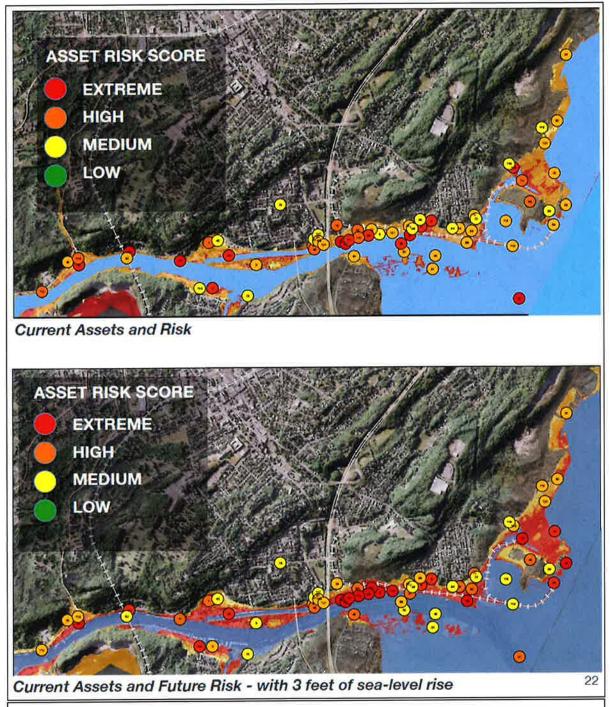


### Sea Level Rise and Climate Action

The City recently prepared "Planning for Rising Waters": a final report of the City of Kingston Tidal Flooding Task Force was adopted in November 2013 to the Common Council. This report has examined several scenarios for sea level rise and contains recommendations for lands that are likely to be physically constrained in the future. That report concluded that global sea levels were likely to rise by between 33 and 68 inches by 2100, and included 24 clear recommendations for addressing sea level rise.



Recommendations in that report, as well as the preceding Climate Action Plan, are intended to help mitigate losses from rising sea levels, and to promote more sustainable development practices. These actions aim to reduce local greenhouse gas emissions that collectively, with global greenhouse gas emissions, lead to global climate change that can constrain additional land in the future. Many of the recommendations in the document are relevant to operational actions, but several land use and policy recommendations are made that are of value to land use planning.



**Source:** Maps from Planning for Rising Waters: Final Report of the City of Kingston Tidal Waterfront Flooding Task Force 2013: showing current assets and risks from flooding under current conditions and future risks with 3 feet of sea-level rise.



Recommendations of the plan relevant to land use include:

- 1. Develop a Kingston Waterfront Long-term Resiliency Plan;
- 2. Reduce Kingston's greenhouse gas emissions through implementation of Kingston's Climate Action Plan, green infrastructure and green architecture;
- 3. Ensure that zoning designations consider increasing risk and vulnerability from flooding and sea-level rise;
- 4. Require that proposals for new development of any kind in the Flood Hazard Overlay District take flood risk into account;
- 5. Reduce stormwater, upland flooding and combined sewer overflows through green infrastructure and best stormwater management practices;
- 6. Research, evaluate and implement changes to City building and zoning codes that will increase resiliency and are cost-effective and socially equitable;
- 7. Study the feasibility of using policy, zoning and building codes to achieve creative, water-dependent and water-enhanced uses that are resilient, including elevated, amphibious, or floating structures, wharves, berms and elevated rights of way;
- 8. Evaluate the use of natural buffers and green shoreline infrastructure to reduce flood risk and erosion and conserve natural resource functions;
- 9. Ensure opportunities exist for open space and recreation over the long term;
- 10. Revise emergency management planning documents;
- 11. Ensure safe access and evacuation along the waterfront during regular flood events.

The City of Kingston Climate Action Plan made several recommendations regarding measures that can be employed to reduce greenhouse gas emissions, enhance operational and energy efficiencies, reduce energy costs, support local job growth, and adapt to a changing climate while improving quality of life, saving taxpayer dollars, and promoting social justice. The policies of this document are incorporated hereto by reference and include recommendations for government operations, facilities, equipment, and decision-making considerations. Specific land use policies included in the Climate Action Plan and particularly relevant to land use include:

- a. Adopt goals and policies that promote a compact, transit oriented, bikeable and walkable community; promote infill development; prohibit new development in floodplains and preserve and protect open space, biodiversity, and water supplies.
- b. Integrate and advance Transit Oriented Design;
- c. Promote and expand accessibility to transit;
- d. Actively support, promote and implement the City's Complete Street Policy;
- e. Develop a Bicycling Master Plan;
- f. Improve Bike Infrastructure, Create Bicycle Friendly Zones;
- g. Develop a Pedestrian Master Plan;
- h. Improve sidewalks;
- i. Create rail trails;
- j. Use the authority of the City's Planning Board to assure that new development projects reflect the community's desires for a low carbon/low emissions future;
- k. Develop City government policies that promote the use of transit, carpooling, vanpooling, flex scheduling, and examine telecommuting where appropriate;
- I. Explore the feasibility of planning, permitting, zoning, and providing infrastructure necessary to accommodate electric vehicles;



- m. Adopt a local 'green infrastructure' ordinance promoting the use of rain gardens, vegetated swales, green roofs, porous pavement that recharge groundwater systems or retain water on-site to the maximum practical extent instead of detaining and conveying stormwater off-site;
- n. Use, demonstrate and promote green infrastructure in City projects, on City properties;
- Enhance municipal codes and regulations to: Encourage non-toxic land management practices; encourage and promote the use of native plants; encourage and promote the use of water conserving landscape plants and techniques known as xeriscaping; support and strengthen tree planting and management; integrate standard 'green' principles for tree planting and permeability requirements;
- p. Consider the development of a comprehensive Urban Forestry Master Plan as part of the Comprehensive Master Planning process;
- Continue to actively support the efforts to advance community and school gardens in the City of Kingston to encourage local food production;
- r. Create and adopt local "Green Building" standards;

These two important planning efforts provide policies and recommendations that should be considered broadly as the City formulates long-term plans. Several specific land use plan recommendations have been incorporated herein, but any significant long-term land use policy decisions should consider both plans as guideposts for energy efficiency, coastal vulnerability, sustainability and making climate-smart decisions.



# Vision

planning begins with а Long range community's vision for its future. The Vision provides а short succinct statement statement against which all policies and proposals can easily be tested. Kingston 2025's Vision Statement is based on extensive public outreach including:

- Selection of a Comprehensive Plan Advisory Committee and Steering Committee (CPAC and CPSC) from a diverse assemblage of citizens engaged in civic, business and trade organizations as well as City Staff;
- Online and paper surveys on a number of topical areas including sentiment on existing conditions; support for potential policies; and prioritization of existing needs;
- Identification of Strengths, Weaknesses, Opportunities and Threats (SWOT) in a well-attended small-group workshop meeting;
- Online submission of suggestions through the City website;
- Engagement of other planning initiatives proceeding at the same time as the Plan preparation;

This helped to lead the public to an understanding of how they would like to see their community develop over the next 20 years. Based on the significant public input received, the CPAC/CPSC distilled this stakeholder input into a Vision Statement.

### **Vision Statement**

Kingston will be a City of "In 2025, Neighborhoods - vibrant neighborhoods diverse in population. use and diverse in land Development will be focused around four cores incorporating and reflecting the historic and architectural heritage of the City at the Stockade District; at the Rondout; at a future Hudson Landing Core; and at a new core in Midtown centered at the existing Ulster Performing Arts These cores will be comprised of Center. mixed-use centers with multifamily residential incorporated with ground floor retail; pedestrian and bicycle friendly streets; active use of sidewalks; traditional architecture and historic identity. These nodes will be connected not only of streets supporting network by а slow-speed/high-capacity vehicular travel, but by a network of on-road and off-road bicycle paths, and by public transit ranging from shuttle bus to Extending outward from the cores, trolley. lower densities of mostly well-maintained and predominantly owner-occupied two-family and single-family residential neighborhoods will dominate, with occasional neighborhood corner stores and well-designed townhouses and Remote multifamily residential interspersed. or environmentally-sensitive areas will remain as open space, agriculture, forestry or used for low-density residential. clustered, very Employment opportunities will be diverse from County government, historic tourism and specialty retail in Uptown; to arts and new media in Midtown; to cultural, water-related, restaurant and entertainment uses in the Rondout; and to clean, green industry along existing active rail lines and within the Kingston Business Park."



In developing this Plan to achieve this Vision, it was the desire of the CPAC/CPSC to create Guiding Principles upon which to base Goals, Objectives and Strategies. These principals are intended to ensure that the Plan balances economic, social, and environmental interests in promoting a sustainable and enduring plan.

These principals are of equal importance regardless of order:

- Historic and cultural resources of the City must be strongly protected and leveraged to the maximum extent to attract residents, businesses and tourism thereby creating and promoting economic development;
- Ethnic, cultural, and income diversity is a desirable element of Kingston's social fabric and land use must provide a range of housing choices in support of that diversity;
- Employment opportunities offering a living wage should be accessible from all residential neighborhoods without reliance on commutation in individual automobiles;
- Access to household needs including basic consumables such as basic clothing, sanitary goods, cleaning supplies and nutritious food is vital in all of Kingston's neighborhoods including access to land for individual or community agriculture (urban agriculture and community gardens);
- It is preferable to focus future development on lands in existing developed areas (in-fill), and in
  obsolete heavy commercial and industrial areas (brownfields) than on virgin undeveloped land
  (greenfields);
- A land use pattern with a mix of uses centered around neighborhoods is preferable to a land use pattern with commercial uses provided along vehicular corridors (sprawl);
- Kingston's streets must be accessible to non-motorized modes of transportation and respect all ages and mobility levels including cyclists, pedestrians, and wheelchair-bound persons (complete streets);
- Kingston affects and is affected by land use patterns in surrounding communities;
- Kingston must accommodate the needs of a range of industries including the arts, retail, food, recreation, tourism, medical, office, manufacturing, and public service to foster strong employment opportunities and economic sustainability;
- Recreational offerings must be diverse and robust including both public and private and indoor and outdoor options;
- Land use planning must not only consider existing physically and environmentally constrained land, but also land that may be constrained in the future due to rising sea level and global climate change;
- Conservation of open space and sensitive habitat is as crucial as development of those areas that are well suited to use of land;
- Sustainable approaches to stormwater management (green infrastructure like green roofs, rain gardens, porous pavement and landscaped swales) are preferable as being more efficient and less prone to failure;
- All land use and construction practices should promote energy efficiency and sustainability;



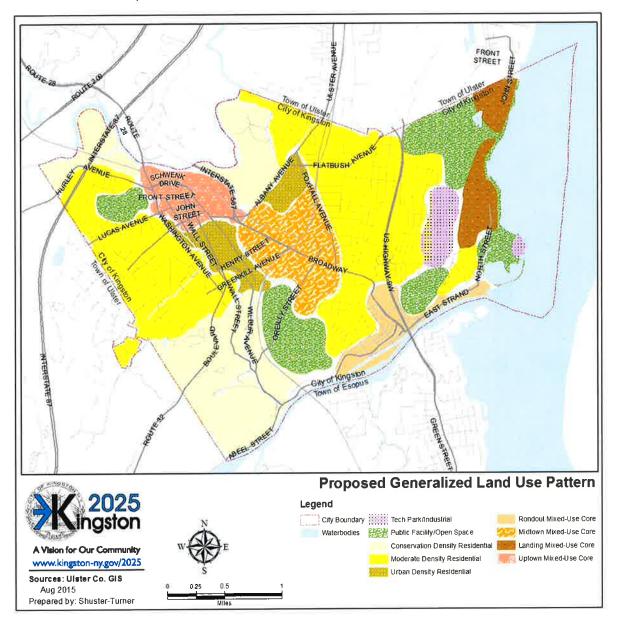
The vision and guiding principles are the basis for several goals to be met by 2025. These goals are further distilled hereafter into more concrete objectives and individual strategies. The goals of this Plan are of equal importance regardless of order:

- Goal 1: Promote a sustainable citywide land use policy;
- Goal 2: Promote maintenance and improvement of existing stable neighborhoods outside the "mixed-use cores;"
- Goal 3: Preserve constrained lands as open space, agriculture or very low-density residential clustered development as appropriate;
- Goal 4: Enhance employment opportunities and promote economic vitality in the City;
- Goal 5: Promote an effective and comprehensive transportation system that enhances safety, encourages and enables active mobility for all users of the streets including children, families, older adults, and people with disabilities, ensures accessibility, minimizes environmental impacts and encourages community connectivity;
- Goal 6: Promote further preservation of City historic and architectural resources and leverage them for further economic development;
- Goal 7: Be proactive rather than reactive in improving public infrastructure including City streets, water and wastewater infrastructure, as well as enhanced park facilities;
- Goal 8: Promote a new planned commercial node in Midtown centered around education, the arts, entertainment and ethnic diversity;
- Goal 9: Encourage continued and vibrant mixed-use land use patterns in Uptown centered around area historic resources and County offices;
- Goal 10: Encourage vibrant mixed-use land use patterns in Rondout centered around waterfront access, restaurants and tourist attractions, and active recreation;
- Goal 11: Encourage development of a new Hudson Landing mixed-use area consistent with the Hudson Landing Design Manual;



# **Plan: Overview**

The guiding principal of the plan for Kingston is to concentrate density and retail commercial uses in three core areas: Uptown centered at the Stockade District, Midtown centered at the Ulster Performing Arts Center, and Rondout centered at the foot of Broadway. The planned Hudson Landing development on the Hudson Riverfront will form a fourth core neighborhood based on detailed design guidelines and neotraditional development standards.



The store of the s

These mixed core areas should be centers for local life providing nutritious fresh food, necessary personal services, transportation and mass transit options, employment opportunities at a range of incomes, a diversity of housing options, and nearby public and private recreational facilities. Each core area should be focused around complimentary and non-competing niches, with Uptown concentrated around historic resources and historic-based tourism, County Government, and an eclectic mix of specialty retail; Midtown concentrated around the arts, education, new media, healthcare, culture, ethnic foods, and growing and selling of locally grown produce; and Rondout as a center for waterfront tourism, restaurants, active recreation and local specialty retail.

The City as whole should seek to attract new "green" jobs in industries involved in clean energy, energy efficiency and other emerging technologies that support sustainable living and reduction of greenhouse gas emissions - an industry cluster that will continue to develop as climate change progresses. Such

industries should be welcome in all three core areas of the City as well as the Kingston Business Park. Also vital to all three cores and all neighborhoods of the City are the City's diverse and plentiful historic resources. No feature is as identifiable with the character of Kingston and preservation of these structures and districts is vital not only for the aesthetic and cultural enjoyment of residents and the education of new generations, but also as one of the most important industry clusters - tourism.

The areas surrounding these cores should contain stable neighborhoods of quality housing, mostly in one- and two-family residences. The densities of existing neighborhoods should be maintained and the proliferation of illegal conversions should be reversed. Residential neighborhoods are not and need not be monolithic, however.

Housing choices for residents of all incomes should be provided throughout the City, and limited multifamily is "The guiding principal of the plan for Kingston is to concentrate density and retail commercial uses in three core areas: Uptown centered at the Stockade District, Midtown centered at the Ulster Performing Arts Center, and Rondout centered at the foot of Broadway."

appropriate in all areas, especially in obsolete former commercial and industrial buildings. Also, while retail commercial should be focused in the cores as opposed to along continuous auto-centric corridors, opportunities for occasional corner stores should not be precluded. These existing neighborhoods, as well as the core areas should take advantage of "missing teeth" (vacant lots or lots with vacant structures) as an opportunity for community gardens and urban agriculture.

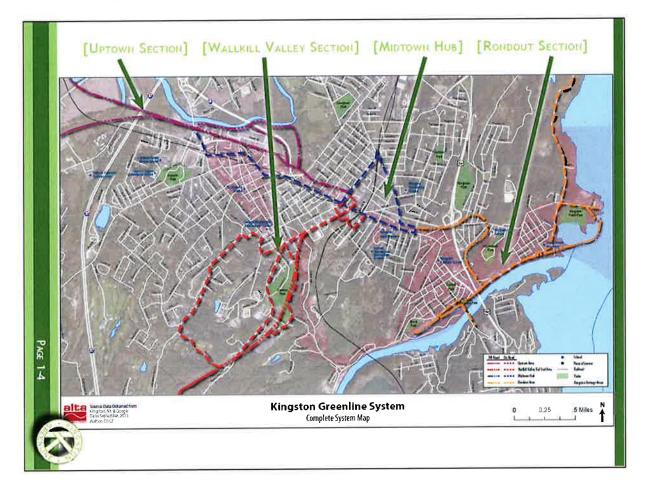
Kingston

Joining neighborhoods to core areas should be a network of complete streets. The City should adopt a clear policy of improving the function of existing streets to accommodate pedestrians of all ages, cyclists, and the disabled at an equal or greater priority than vehicular traffic. Such streets should be the norm and provide access throughout the City's neighborhoods.

The implementation of these complete streets should be prioritized in first linking the three existing core areas, but radiating out into existing neighborhoods as quickly as possible. Complementing this network of complete streets should be a network of off-street walking and cycling paths, taking

advantage of defunct rail lines wherever possible. The Kingston Land Trust's Greenline Conceptual Plan provides an excellent starting point for implementing a transportation network that serves all Kingston residents.

Not only do complete streets and off-road trails provide transportation infrastructure, but they serve as a means of exercise and recreation. The City provides and should continue to provide a range of recreational facilities appropriate to their neighborhoods and serving a variety of interests.



Though from a regional standpoint it is preferable to concentrate density in Cities there are areas of Kingston that are most appropriate to be preserved as open space, especially those that are environmentally constrained (See Environmental Constraints Map on Page 10). This includes not only green space, but blue spaces of navigable waters, estuary and coastal areas. The southerly area of the City along both sides of Wilbur Avenue between Greenkill Avenue and Abeel Street should be preserved in its existing undeveloped character to the extent practical. It should be the overwhelming preference of the City to prioritize reuse of existing buildings, redevelopment of brownfields and obsolete buildings, intensification or "building upwards" of existing core areas, over any new greenfield development.

Open spaces and natural resources should not be limited to outlying areas, however, there are valuable natural resources and habitats throughout the City, and efforts to preserve these natural resources are



vital. They provide the City with biological, ecological, aesthetic and recreational value as well as opportunities for groundwater recharge and erosion control. The City should seek to identify and prioritize the preservation of important natural resources through acquisition, appropriate zoning and regulation, and partnering with land trusts and other not-for-profits.

Kingston is a Climate Smart Community. It recognizes the impact of sprawl, energy inefficiency and waste on global climate. While the problem is global, every solution to the problem must begin locally and the City supports and endorses the Kingston Climate Action Plan, which contains real strategies to make government and the City's development pattern more sustainable and energy efficient. Kingston

further recognizes that Sea Level is rising and will continue to rise through the end of this century. The tidally influence shoreline of Kingston will likely see rises of between three and six feet drastically impacting life along the Hudson River and Rondout Creek. Areas along the shoreline need to acknowledge the hard fact that sea level rise and intensification of storms will result in areas of the City becoming vulnerable to flooding and storm surge. These areas must adapt to this reality.

This basic land use plan is reflected in the following "Plan:" chapters. This first chapter chiefly deals with goals, objectives and strategies relevant to land use recommendations for the entire city. Other subject-based chapters follow that deal with housing, economic development, open space resources, transportation and mobility, historic resources, and public facilities. These subject-based chapters are also applicable to the entire City. Following these chapters are three chapters that deal with the City's three

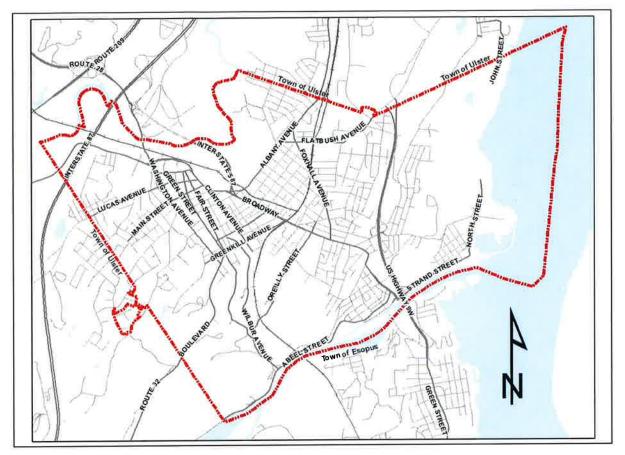
"Open spaces and natural resources should not be limited to outlying areas, however, there are valuable natural resources and habitats throughout the City, and efforts to preserve these natural resources are vital."

principal core areas. Midtown is given additional detailed treatment as the area of the City with the most identified need for planning. The Rondout core was extended to include recommendations relevant to the Hudson River waterfront, including the approved Hudson Landing development.

The last element of this plan is a chapter on the future. This plan should continue to be a living document. The great people of Kingston, and its great agencies and institutions are continually striving to make their community a better place. Planning is a never-ending process and this document must be kept up-to-date in order to ensure that the Vision is achieved.

The title of this Plan - Kingston 2025 was intentionally named in order to prompt action should it ever become out of date. The future must include regular update of this land use plan and incorporation of new goals, objectives, and strategies as they are developed.







Objective 1.1: Regulate a land use pattern that concentrates residential density and commercial activity in mixed-use cores, rather than separating uses and densities and orienting commercial activity along vehicular corridors;

Strategy 1.1.1: Concentrate residential density around three mixed-use cores of the City. Highest densities should be clustered around the Uptown, Midtown and Rondout mixed-use business districts, with surrounding neighborhoods limited to urban density single- and two-family residences. As distance increases from the mixed-use cores, density should decrease to one-acre and lower in outlying areas such as the areas along Wilbur Avenue. The proposed Hudson Landing planned development mirrors this density arrangement around a proposed new fourth mixed-use core. Multifamily should not be completely eliminated from the City's urban neighborhoods, but existing supplies are adequate and new multifamily outside core areas should be the exception, not the rule.

Strategy 1.1.2: Require affordable housing for any new or expanded residential building or development project. The City should consider expanding the number of projects that must provide a "fair share" of affordable housing. Currently, affordable housing is only required for projects taking advantage of the mixed-use overlay district provisions. The City could require an affordable set aside or fee-in-lieu for any substantial new residential development and should target the goal of equitably distributing affordable housing throughout the City, but with attention to transportation access and access to services for very low-income housing or supportive housing.



Strategy 1.1.3: Require newly constructed multifamily units meet ADA standards and enhanced accessibility standards. All new construction multifamily units should be required to meet ADA accessibility standards. This could include only allowing units on floors higher than the second story, where elevator access is provided, or limiting those units to efficiencies and one-bedroom units as an incentive for the provision of elevators. This standard would exceed the existing building code. Additionally, all new construction multifamily housing proposing more than six units should provide 10% of units or at least one unit that is accessible without steps and via entryways, internal corridors and doorways suitably wide to permit accessibility to those bound to wheelchairs (in excess of current ADA requirements). Such units should also consider accessibility to wheelchair bound people in the design of bathrooms and other living areas.

**Strategy 1.1.4: Allow mixed-uses in the C-2 Districts.** The C-2 zoning district that corresponds mostly with Uptown and the Broadway Corridor do not allow residential uses, despite the fact that a large proportion of the district is not only traditional urban form mixed-use buildings, but that much of the area is comprised of single-family and two-family detached dwellings. Both areas are largely located within the "Mixed-Use Overlay District" but this district is intended to allow for adaptive reuse and has few regulations or requirements governing upper floor residential use or allowances for purely residential uses including single-family residential like those located along John Street and throughout the Uptown C-2 district.

Strategy 1.1.5: Abandon Mixed-Use Overlay District in favor of City-wide standards for adaptive reuse and affordable housing. This poorly named Mixed-Use Overlay District is actually a district that allows the adaptive reuse of former industrial and commercial buildings for mixed-use multifamily use within Uptown and Midtown. The concept is sound, but the requirements are nebulous and open to broad interpretation and the process is complicated and difficult to understand. For example standards requiring "sheltering elements" and "street trees" as "essential features of adaptive reuse site plans." The affordability standards, which dominate the Mixed-Use District requirements, could be simplified and a standard set of rules regarding the provision of affordable housing for all multifamily residential applications in the City should be promulgated regardless of location.

The City should simplify the District Requirements by providing concrete standards, removing unnecessary standards, and streamlining the code. Additionally, the actual mapped districts could be eliminated in favor of clear applicability standards as to the size and/or age of existing buildings, the types of former uses, and the proximity to certain mapped streets. Clear density standards should be added and it should be clear as to what particular non-residential uses are permitted in adaptive reuse projects and these uses should allow a broad range of neighborhood scale retail, personal services, as well as live-work spaces (currently "artist lofts"). Provisions should also be made for permitting purely residential buildings or providing buildings with some ground floor residential frontage as long as the Planning Board finds that adjacent and nearby uses do not provide ground floor retail, and doing so would not change the retail character of the neighborhood.



Generic Environmental Impact Discussion: Concentrating density in the established urban cores is a sustainable practice that should promote health and decrease energy usage. Allowing a mix of uses in these higher density areas will further reduce travel times and energy expenditure and promote walking. Form-based codes and aesthetic requirements should promote maintaining neighborhood and area character, while minimizing bureaucratic delay and unnecessary regulation. Promoting affordable housing and accessibility throughout the entire city should promote social justice and reduce undue concentrations of poverty in particular areas of the City.

# Objective 1.2: Promote sustainable practices and green technologies in any proposed redevelopment consistent with Climate Smart Communities Certification Program;

**Strategy 1.2.1: Provide local incentives for the incorporation of solar panels.** Potential incentives could include a local short-term tax abatement that may encourage new building owners to install panels on existing structures.

#### Strategy 1.2.2: Implement the recommendations of the Kingston Climate Action Plan.

Generic Environmental Impact Discussion: The proposed recommendations are not anticipated to result in adverse impacts. The proposed recommendations are intended to result in a reduction in the City's carbon footprint, thereby positively impacting global climate change.

# Objective 1.3: Promote urban agriculture as a sustainable practice as a part of local and regional food systems change, with a focus on Midtown;

**Strategy 1.3.1:** Inform the public to the benefits of Urban Agriculture. As more communities focus on the importance of sustainability, the practice of urban agriculture, which strives to make food "local" through the cultivation of vacant land, turning roof tops and balconies into gardens and open space livestock grazing is rapidly increasing. The practice of urban agriculture can serve as both a climate change mitigation strategy, by reducing food miles, and adaptation, by enhancing food security and urban resilience. Midtown, as a core area of this plan, should be the focus of Kingston's urban agriculture strategy, which can: help reduce obesity rates, support access to fresh, healthy food, especially in low income areas; provide an opportunity for citizens to grow their own food and participate in the local food system; and support economic, social, health, and environmental benefits.

**Strategy 1.3.2: Incorporate urban agriculture into the new zoning code.** Broaden use districts to include small residential lots, commercial, mixed-use, manufacturing, and waterfront districts. Incorporate urban agriculture definitions into the zoning. Allow "Market Gardens" in the new zoning. Incorporate appropriate accessory structures and uses, parking and loading, screening, appearance, as well as related ordinances to include including composting, garbage (solid waste), weeds, municipal water, prescribed burning, and gardening in municipal parks.

**Strategy 1.3.3: Institute design review for urban agriculture projects.** Allow sketch plans and site drawings without a professional seal, which helps lower the transaction cost. Without clear guidance about layout requirements and options, these can be more difficult for a typical applicant to properly produce. A design pattern book is recommended.

**Strategy 1.3.4: Allow urban agriculture in City parks.** The Kingston Recreation Master Plan identifies Cornell Park as good candidate site for a community garden and some fruit trees. (As noted in Strategy 1.1.2, vacant sites in Midtown should also be evaluated for urban agricultural use.)

Generic Environmental Impact Discussion: Allowing the cultivation of food within neighborhoods will reduce the amount of energy expended in bringing food to market, will make fresh quality food more accessible to residents, especially those constrained by limited incomes, and result in improved health and social equity. As long as community gardens are well maintained and do not fall into disuse, no adverse environmental impacts are anticipated as a result of this recommendation.



Objective 1.4: Promote a city-wide aesthetic and culture that is vibrant, attracts visitors to the City, and makes Kingston a more effective center for government, commerce and culture in Ulster County;

Strategy 1.4.1: Create a cohesive design for public infrastructure and signage that celebrates the qualities of each of the City's primary neighborhoods. The City should use and require uniform street signage, wayfinding signage, street furniture, decorative plantings, and kiosks unique to the City to promote local events and create a distinct sense of place [Funding may be available through Heritage Areas Program formerly known as Urban Cultural Parks]. Such design should differentiate the three main City neighborhoods of Uptown, Midtown and Rondout through color or iconography, but One potential overarching theme could otherwise be of uniform size and shapes throughout the City. identify the City as the gateway to the Catskills.

Strategy 1.4.2: Review permitting procedure for outdoor events including arts fairs, farmers

markets, and street performance and remove disincentives such as exorbitant fees or unreasonable time restrictions.

Strategy 1.4.3: Encourage/require that businesses stay open during evening hours. The City should consider requiring evening business hours for uses that require special Currently, most businesses in Uptown thrive off of permits. local County offices and other supporting uses. Many small business establishments are closed at night decreasing commercial interest during the evening. Achieving a critical mass of retail, restaurant and service uses that remain open into the evening may help to increase patronage. The City should also consider ways to attract patronage to these including businesses during evening hours, actively programming local parks or working with local chambers and business groups to have "night-out" events where local businesses sponsor safe recreational events for children so that parents may enjoy the City's dining and entertainment options.

The Environmental Impact Discussion: proposed Generic recommendations would make the City more navigable by pedestrians, cyclists and motorists, reducing travel times and unnecessary energy expenditure. This would bring more patronage to businesses and create jobs, as well as increase patronage to the areas that are open for evening business hours. No adverse environmental impacts are anticipated as a result of these recommendations.



Above: An example of wayfinding signage from Philadelphia. The signage is uniform in form and size throughout the City, but different "Districts" are provided different icons and colors. A similar system could be employed throughout Kingston.



### Plan: Housing

Throughout life, the typical person will spend more time at home than any other single location. This is especially true of children and older adults. Therefore, homes and neighborhoods inform life experiences perhaps more than any other location factor. Because of this, most people have strong preferences about where they live.

There is a diversity in the type of residences people choose for themselves and their families, but often economic realities reduce the amount of options available, and often the realities imposed by aging or transitioning through various phases of life impose physical prerequisites on housing choices. It is important to understand the type of housing available in the City, and the preferences of the current population to insure that housing options can accommodate existing residents as they transition through life and confront economic challenges, and are available to accommodate new residents.

The City of Kingston has experienced slow, nominal growth over the last thirty years and the City remains below its population peak. Combined with increasing housing units over the last 10 years, it is not surprising to see an increase in vacancy rates over the last ten years. During that time, occupied housing units have become tilted toward rental occupancy. The City has a much higher proportion of renter occupied housing, than the larger County.

The Community Development Agency, has seen the greatest housing needs in the Midtown Area. The CDA

<image>

**Above**: Example of variety of existing housing stock in the City of Kingston, NY.

has focused much of its rehabilitation and homeownership programs in this area, and has been seeking City infrastructure investments in this area as well. The CDA office has compiled significant data documenting the need for public safety, jobs, and general economic development efforts in the Midtown area. The Midtown Area has become increasingly dominated by communities of Hispanic origin, and programs addressing the area must be bilingual.

The following chapter applies to the City's neighborhoods in general with particular focus on housing. It is noted that the higher density and mixed-use cores of Uptown, Midtown and the Rondout are discussed elsewhere.



# Goal 2: Promote maintenance and improvement of existing stable neighborhoods outside the "mixed-use cores;"

Objective 2.1: Significantly reduce the number of illegal conversions of single- and two-family dwellings;

Strategy 2.1.1: Significantly increase the penalties for illegal conversion of one-, two-, and three family residential uses to multifamily. Currently, illegal conversions can go for years before being discovered. Once discovered and a violation is issued, the court often allows the remedy of seeking a variance to allow the use. The City should increase the penalties for zoning violations involving illegal apartments and institute a code enforcement fee to cover the increased cost to the City of prosecuting illegal conversions. Along with a policy that all fees owed the City must be paid prior to appearing before the Planning or Zoning Board, this fee could establish a stream of income upon which the City can better enforce zoning laws for neighborhoods.

**Strategy 2.1.2: Expand the City's Rental Registration Program.** The City currently has a rental registration program, which requires landlords to register rental properties within the City with the Building Inspector. Such registration program should require the building owner to provide up-to-date contact information and/or designate a local agent responsible for repairs and maintenance. A floor plan should be provided designating partition of units, and the location of required fire safety devices.

The registration should be suspended upon the failure to remedy a violation within a given period of time. The program should be broadly advertised, and the rental of property without registration should be subject to a fine.

Generic Environmental Impact Discussion: The enforcement of existing housing laws should result in more sanitary housing conditions and is not anticipated to result in adverse environmental impacts.

#### **Objective 2.2:** Encourage improvement of existing residences;

**Strategy 2.2.1: Provide grants or low-interest loans for home improvements.** Potential County, State or private loans (e.g., bank loans in connection with the Community Reinvestment Act) can be very effective when properly advertised and administered in helping homeowners to improve their appearance. Preference is typically given to projects that impact street-facing facades, like painting and porch repairs. Programs to improve the energy-efficiency of homes should also be considered, as they can lower the overall cost of operating the property.



**Strategy 2.2.2: Require stricter property maintenance laws for residential uses.** The appearance of ill-maintained residential lots and structures, currently poses a deleterious influence on the community. The City should adopt a stricter property maintenance law for residential structures.

Issues to be controlled by the guidelines include - uniformity of wall cladding and roofing materials, colors and textures; appropriate and original sizing of wall openings (window and doors); location and screening of parking on the site for multi-unit structures; landscaping and maintenance of yards visible to the public right-of-way (with provisions that would allow for food gardens); acceptable location of fire escapes; location and screening of refuse containers and building mounted utilities including exterior cabling, meters and satellite dishes; maximum paving of front yards; maximum size of curb cuts; minimum requirements for street trees, sidewalks, front porches and the pedestrian realm. The enhanced property maintenance law may require approval by the Department of State.



**Above**: Examples of existing housing stock in the City of Kingston, NY.

Generic Environmental Impact Discussion: The provision of funding for home improvements and stricter property maintenance laws should result in more sanitary housing conditions and is not anticipated to result in adverse environmental impacts.

#### Objective 2.3: Increase homeownership to be more consistent with Ulster County averages;

**Strategy 2.3.1: Promote homeownership by low- and moderate-income households.** It is important that Kingston does not simply provide only rental housing as an affordable option, but that opportunities to own a home are made available to residents of all income levels. Possible methods for achieving this objective include:

- The use of real estate tax forgiveness for seniors and lower-income households facing foreclosure;
- Neighborhood Housing Services (NHS) style technical assistance programs for home improvements;
- Mutual housing arrangements where a portion of rental payments is put aside for eventual acquisition of the unit;
- Market and promote "Kingston Living" focusing on lifestyle elements of recreation, historic setting, waterfront opportunities and proximity to the Catskills to area employment centers to attract young professionals to the City;
- One-stop-shop and workshops for information on housing support programs;

Generic Environmental Impact Discussion: The provision of programs encouraging homeownership among a range of income cohorts should result in greater social equity and greater investment and guardianship in City neighborhoods. No adverse impacts are anticipated as a result of this recommendation.



Objective 2.4: Maintain and promote traditional architectural form consistent with the existing neighborhoods, including provision of front porches, short setbacks, and traditional building scales;

Strategy 2.4.1: Develop form-based policies for infill development on vacant lots to ensure new houses compliment neighboring properties with respect to placement, mass and orientation to the street.

 Adopt form-based code for infill housing on vacant lots.



Above: Examples of existing housing stock in the City of Kingston, NY.

- Ensure the height and scale of new houses is generally compatible with surrounding development.
- Develop design guidelines for infill housing.
- Ensure that any form-based codes do not abrogate the authority of the Landmarks Commission or Heritage Area Commission

Objective 2.5: Promote social interaction through the provision of neighborhood gardens, community gardens, parks and other open spaces;

Strategy 2.5.1: Development of institutional supports for urban agriculture activities by community groups.

- Develop of evaluation criteria and review of parcel suitability for Urban Agriculture (UA).
- Establish mechanisms to facilitate cooperation and partnerships between relevant city departments, food banks, and other community services to promote UA; fund and staff a formal municipal community garden program to manage UA initiatives throughout the city.
- Form an Urban Agriculture Committee of the CAC to review plans and policies and make recommendations on urban agricultural issues.

Generic Environmental Impact Discussion: Allowing the cultivation of food within neighborhoods will reduce the amount of energy expended in bringing food to market, will make fresh quality food more accessible to residents, especially those constrained by limited incomes, and result in improved health and social equity. As long as community gardens are well maintained and do not fall into disuse, no adverse environmental impacts are anticipated as a result of this recommendation.



# **Plan: Open Space Resources**

The following text borrowed from the "Draft Preliminary Review of Open Space and Natural Resources for the City of Kingston, NY", prepared by the Kingston Conservation Advisory Council, serves well as an introduction to this Plan Chapter.

Open Space is land that is not intensively developed for residential, commercial, industrial or institutional use. It serves many purposes, whether it is publicly or privately owned. It includes agricultural and forest land, undeveloped shorelines, undeveloped scenic lands, public parks and preserves. It also includes water bodies such as lakes and



bays. What is defined as open space depends in part on its surroundings. A vacant lot, community garden or small marsh can be open space in a big city. A narrow corridor or pathway for walking or bicycling is open space even though it is surrounded by developed areas. Historic and archeological sites are often associated with significant open spaces and are a part of our common heritage.<sup>1</sup>

An open space preservation program considers water resources protection, preservation of wildlife habitat, the identification and retention of historic resources and the management of parks and recreation facilities and the management of community and urban forestry and agriculture. This comprehensive approach is reflected in the open space objectives:

- Preserve and enhance the natural and cultural features that form Kingston's unique qualities.
- Promote a land use development pattern that is consistent with the carrying capacity of natural resources and the ability to provide services.
- Ensure the quality of Kingston's water resources.
- Protect and promote urban agriculture, community and urban forests and forested land.
- Retain forested areas, stream corridors, wetlands and other open spaces to the maximum extent
  practical, so as to establish and preserve buffers between developed areas.
- Provide increased protection for environmentally sensitive areas such as wetlands, flood plains, steep slopes, ridges, wildlife habitat areas and corridors, and unique geological formations and features.
- Preserve the character of historical sites and structures.
- Protect, expand, connect and create active and passive recreational facilities and opportunities.
- Identify and protect scenic views as seen from roadsides, parks, waterfronts, and other areas frequented by the public.
- Preserve and enhance key entryways or gateways to Kingston.<sup>2</sup>



<sup>&</sup>lt;sup>1</sup> Local Open Space Planning Guide (2004 reprinted 2007) page 3. NYSDEC and NYS DOS.

 <sup>&</sup>lt;sup>2</sup> Hauser, Emilie. Preliminary Review of Open Space and Natural Resources for the City of Kingston, NY. December
 2013. Page 2 and 3. Kingston Conservation Advisory Council.

Goal 3: Preserve constrained lands as open space, agriculture or very low-density residential clustered development as appropriate;

Objective 3.1: Promote open space preservation throughout the City, but especially in outlying areas;

Strategy 3.1.1: Consider lowering density for residential development of remaining outlying undeveloped or underdeveloped areas to 2-3 acres per lot. Densities permitted by existing 2014 zoning in outlying rural areas of the City are approximately 3.5 units per acre. By comparison, the existing 2014 zoning requires farms, gardens and other agriculture have minimum required lot areas of 5 acres. Additionally, subdivision regulations should require that, where practical, residences be clustered and continuous tracts of open space be preserved.

Generic Environmental Impact Discussion: The reduction in permitted densities in outlying area will result in a more sustainable development pattern, whereby the majority of new residences will be concentrated closer to core mixed-use areas and existing infrastructure and services. Doing so will reduce the amount of impervious surfaces associated with new road construction, the amount of energy expended and CO2 generated by private automobiles. Additionally, more rural remaining naturalized areas will be less subject to development pressure at lower densities and existing contiguous open space resources in outlying areas will be preserved. No adverse impacts are anticipated as a result of this recommendation.

Objective 3.2: Identify and protect scenic views as seen from roadsides, parks, waterfronts, and other areas frequented by the public.

Strategy 3.2.1: Support the City's Tree Commission's efforts to ensure the sustainable management of the City's trees. Kingston is designated as a "Tree City USA." The City should actively pursue maintaining this designation by continuing to require the provision of street trees and by planting trees in parks and on public lands.



**Above**: View of the Kingston Lighthouse from Hasbrouck Park.

Generic Environmental Impact Discussion: Planting of trees will help improve air quality, capture CO2, improve neighborhood character, aesthetics and mental health. This continuation of an existing policy is not anticipated to result in adverse environmental impacts.

### Objective 3.3: Promote protection and conservation of environmentally constrained lands and important natural resources;

**Strategy 3.3.1:** Enact a Hillside Protection Zoning Provision. Steep slope zoning regulations reduce runoff, soil loss, and erosion on sensitive slopes, by limiting the impacts of development on steep slopes and sensitive lands. The varied terrain in parts of Kingston, such as the different elevations along Wilbur Avenue, require revised standards for building on slopes. Construction on steep slopes greater than 15 percent and less than 25 percent should be minimized, and construction on slopes of 25 percent or greater should be avoided as much as possible.

Strategy 3.3.2: Continue to promote narrow widths for rural roads in the City. There is little need to build the City's outlying rural roads as full-32' wide or greater paved roads. The City should continue to maintain these roads at a maximum of twenty-four feet wide with soft shoulders to



maintain the character of outlying areas, reduce stormwater runoff, reduce maintenance costs, reduce stormwater runoff, and consume less energy to construct and maintain.

**Strategy 3.3.3:** Enact Surface Water Protection Regulations. In order to protect water quality and various water-dependent habitats, the City should consider the creation of a buffer requirement around surface water resources including streams, wetlands and vernal pools. Currently, the NYS DEC requires a 100-foot buffer around NYSDEC-regulated wetlands but other resources do not require such protection. A 50- to 100- foot buffer should be considered with dense vegetation requirements, particularly if a proposed use has an increased likelihood of impacting water quality. This policy shall apply to low volume local roads which have an average daily traffic (ADT) of less than 400 vehicles per day.

Strategy 3.3.4: Undertake sea level rise and flooding assessment of the Esopus Creek. To make the lands surrounding the creek more resilient to future storm intensity increases projected by global climate change studies like those taken for the Roundout are needed.

Strategy 3.3.5: Develop and adopt a Natural Resources Inventory and Open Space Plan. The City of Kingston Conservation Advisory Council has begun the process of inventorying sensitive natural features such as habitats, flood zones, surface waters, geology, agricultural lands, forests, soils, and ecologically sensitive areas. The City should look to further refine the NRI and develop an Open Space Plan that provides recommendations for priority areas for open space preservation through public purchase, purchase by institutional land trust, or through low-impact uses such as parks and low-intensity agriculture. Additionally, existing zoning should be reconsidered in light of the Natural Resources Inventory and the Open Space Plan and incorporated into the Comprehensive Plan by reference.

Generic Environmental Impact Discussion: The protection and conservation of environmentally constrained lands by identifying important natural resources and implementing appropriate land use controls will result in enhanced protection of the environment. No adverse environmental impacts are likely to result. To the extent that environmental resources exist close to urbanized areas and to the extent buffering may be required in the future in order to protect these resources as identified in the Natural Resources Inventory, social impacts such as impacts to housing affordability and availability may result. The Open Space Plan will need to consider these types of impacts as well as







**Above** (top to bottom:) Plaza and gazebo along West Strand; Kingston Point Beach; and TR Gallo Waterfront Park.

economic impacts in developing appropriate specific land use controls. The land use controls suggested herein (steep slope, surface water resource protection and maximum cross-sections for rural roads, are likely to be more protective of the environment, and the benefit of these protections outweighs potential impacts to housing affordability and economic development, especially given that adequate economic development and housing opportunities exist in unconstrained areas closer to the City's mixed-use cores. A 24' cross-section for rural roads is believed to be adequate to support public safety and emergency access to remote areas.



# **Plan: Economic Development**

Broad demographic trends show the City has been hit by the recent recession (2007-2009) and has seen growth in unemployment, especially among construction-related and public administration jobs. The effect of these demographics is reflected in the increased residential vacancy rates in the City, as well as the closure of public schools, firehouses and the potential impending closure of Kingston Hospital.

This comprehensive plan recognizes the importance of economic vitality to the future of Kingston. The trend toward Kingstonians increasingly commuting to work



Above: View of the underutilized buildings along Broadway in Midtown.

elsewhere is damaging to the community fabric. In organizing its community resources, a systemic Kingston economic development process should periodically examine the economic, cultural and technological trends creating jobs elsewhere that could be or are being encouraged in Kingston.

Analysis of block group demographic data generally indicates a concentration of concerning demographic indicators in the Midtown area. Midtown generally exhibits higher densities, lower median incomes, higher unemployment, higher average household sizes, and lower homeownership than the City in general. The Midtown area also represents the most racially and ethnically diverse area of the City, which raises social equity concerns.

The need for economic development, especially in and around Midtown is pronounced. A number of plans and initiatives have been started to encourage economic development, especially in Midtown. These include:

- Historic Preservation efforts that preserve the unique and historic character of the City as a resource for tourism and funding of economic development;
- Several high-profile initiatives of the significant arts community and a number of arts, music, and cultural advocacy groups that generate tourism interest and improved quality of life;
- Mayor Shayne Gallo's BEAT initiative to transform Midtown to a center for Business, Education, Arts and Technology;
- The Kingston Greenline project to encourage non-motorized transportation and draw cyclists and recreational users to the City through on-road improvements, and off-road trails including several rail-trail projects;
- The East Strand Promenade Extension, improving pedestrian waterfront access and paving the way for expanded waterfront use;
- Kingston Point improvements including improved access to the lighthouse via the causeway;



- Complete Streets project in the "Midtown Arts District" to promote better non-motorized connectivity between Arts-based points of interest along Cornell Street including the Lace Mill, Shirt Factory and UPAC;
- The Hudson River Promenade, a one-mile trail along the Hudson River that will provide unparalleled continuous waterfront trails for regional cyclists and recreational users;
- A Broadway Corridor Improvement Plan in preparation in cooperation with UCTC;

In the late 1990s Kingston established through acquisition and rezoning, the Kingston Business Park - a 107 acre area of the City envisioned to allow and encourage high-tech industry. The Business Park is owned by the Kingston Local Development Corporation (LDC) a not-for-profit organization established to stimulate economic development in the City. The LDC leases the land and any buildings constructed in the Business Park and can provide assistance in the form of loans, work with businesses to seek grants and provide lease arrangements that attract industry and jobs to the City.

The City of Kingston is located within the Hudson River Valley Greenway and is signatory to the Greenway compact.

The Mission of the Greenway is, "To continue and advance the state's commitment to the preservation, enhancement and development of the world-renowned scenic, natural, historic, cultural and recreational resources of the Hudson River Valley while continuing to emphasize economic development activities and remaining consistent with the tradition of municipal home rule.<sup>1</sup>"

The Greenway provides a number of opportunities to the City in the form of funding, grants, guidance, technical assistance and regional planning.

While this chapter of the Comprehensive Plan will act as a central repository of policy recommendations primarily involved with economic development, it is noted that the strategies contained throughout the entire plan have been developed in the interest of providing quality jobs and business opportunities throughout the City, but particularly in Midtown and the other mixed-use nodes.







**Above** (top to bottom): View of Delaware and Ulster rail line with potential to serve as future rail trail gateway to regional trail system; view of the Catskills from City Hall, and view of The Shirt Factory a mixed use artist loft and commercial space on Cornell Street. Kingston has all the elements for a socially and economically vibrant city where residents want to live and businesses want to locate. The strategies contained herein are intended to help the City realize that potential.



<sup>&</sup>lt;sup>1</sup> <http://www.hudsongreenway.ny.gov/AbouttheGreenway/OverviewandMission.aspx>

### Goal 4: Enhance employment opportunities and promote economic vitality in the City;

Objective 4.1: Establish Kingston as a livable city where residents want to live and businesses want to locate.

Strategy 4.1.1: Support the establishment of Kingston as a Rail Trail hub for Ulster County's system of rail trails by creating linear parks and implementing Kingston Greenline Conceptual plans. The City should work with Ulster County and surrounding communities to identify priority projects and seek funding through the regional CFA and NYSDOT Transportation Alternative Program to implement needed improvements.

Strategy 4.1.2: Develop a public-private partnership for conserving parks, open space, and other amenities that enhance the public spaces of the city. Through public-private partnerships, the City will be able to leverage its own resources with that of the private sector to enhance recreation and open space.

Strategy 4.1.3: Promote awareness of the city's location on the NYS Thruway, on a major rail corridor, as a port on the Hudson River, near major airports in Albany, Newburgh, and NYC, and near to the Amtrak station in Rhinecliff. The City's access to the regional transportation system allows residents to commute to nearby employment centers and its businesses the ease to get its products to market.

Strategy 4.1.4: Take advantage of the proximity to the Hudson, Rondout, and Esopus waterways, Shawangunk and Catskill Mountains and other natural resources. The City's proximity to these regional waterways, parks and natural resources provide a treasure trove to recreational opportunities for its residents, which enhance the overall quality of life in the community.

**Strategy 4.1.5: Advocate for high standards in education.** While the City does not exercise direct control over school curriculum, the City can provide resources to Kingston Schools and increase the educational content of recreational programs.

**Strategy 4.1.6: Enhance Kingston's reputation as a safe city.** The City should actively investigate and remediate areas and conditions that may give the impression of being unsafe.

Strategy 4.1.7: Leverage New York State Historic Rehabilitation Tax Credits to Rehabilitate Vacant Obsolete Commercial and Industrial Buildings for new uses. Empty buildings are often the most blighting factor in a neighborhood. The City should encourage new uses in empty buildings and support efforts to seek tax credits for rehabilitation and reuse, rather than demolition as these vacant industrial buildings are part of the historic, architectural and aesthetic fabric of the City.

Generic Environmental Impact Discussion: These policies are not likely to have adverse environmental impacts. The conservation of linear parkland will increase recreational resources and marketing and promotion do not constitute actions under SEQR.

#### **Objective 4.2:** Reduce the cost of doing business

Strategy 4.2.1: Explore alternatives for addressing the Homestead/Non-Homestead Differential Tax Structure. To encourage the purchase and renovation of vacant housing units by new residents, the City could explore offering tax incentives for a period of years to homesteaders who buy, renovate and reside in the City



Strategy 4.2.2: Explore alternatives for reducing the cost of energy through the use of photo voltaics, geo-exchange, and group purchasing. The City, its residents and commercial businesses should all be encourage to pursue incentives through a variety of NYSERDA programs, which provide incentives for energy retrofits and the use of renewable energy systems.

Strategy 4.2.3: Explore opportunities for the City to serve as a public utility for fiber optic connectivity and geoexchange. The City should seek funding to assess the economic benefits of establishing its own public utility to enhance fiber optic connectivity, while also taking measures to encourage local providers to enhance such services in the City.

**Strategy 4.2.4: Actively seeks grants and develop other resources that stimulate investment.** The City should develop a list of priority projects for funding, address feasibility issues and develop preliminary cost estimates, so that it is prepared to seek funding when the notice of availability of funding is announced through the CFA or other State and federal grant programs.

Generic Environmental Impact Discussion: These policies have the potential to result in economic and fiscal impacts to the city. Adverse environmental impacts are not likely to result.

#### Objective 4.3: Reduce risk and stimulate investment in the city

Strategy 4.3.1: Follow through on the development of a Generic Environmental Impact Statement (GEIS) and Implementation Plan for the Rondout Waterfront. The existing implementation plan and LWRP are now more than 10 and 20 years old respectively. Additionally, these plans do not account for more recent investigation that includes consideration of global sea level rise. The City should revisit these plans in light of the revised recommendations of <u>Planning for Rising Waters</u>.

Strategy 4.3.2: Continue to support the development of shovel-ready business and light industry parks to attract new industries and allow existing industries to expand within the City of Kingston. The presence of shovel-ready sites in the City will enhance Kingston's competitive advantage and its ability to retain and attract businesses.

Generic Environmental Impact Discussion: Updating and moving forward with the development of the Rondout in light of projections for sea level rise and increased storm severity will result in a more sustainable development pattern with fewer environmental impacts.

Objective 4.4: Increase population density in main street areas and neighborhood centers through zoning for mixed use.

Strategy 4.4.1: Provide incentives for the renovation of vacant upper story space for residential use through New York Main Street and other State and federal grants. There are a variety of grant programs available to assist the City in offering grants to building owners to renovate vacant space for residential purposes. Doing so will increase the population density in its urban centers, which could help to strengthen the social and economic vitality of these areas.

Strategy 4.4.2: Encourage mixed use developments on large undeveloped greyfield sites within the City in order to strengthen the fabric of neighborhood centers. The City should assess whether its zoning is a deterrent to new mixed use investment.



A principal Generic Environmental Impact Discussion: recommendation of this plan is to concentrate future population density around existing mixed-use centers where existing infrastructure, utilities, and services exist, thereby reducing the need for new transportation infrastructure, reducing energy usage, decreasing CO2 emissions, encouraging walking and cycling and improving public health. No adverse impacts are anticipated as a result of this policy.


Objective 4.5: Attract new active users, especially green-technology users to Kingston Business Park and along existing commercial corridors such as Broadway, Cornell St, and Greenkill Ave.

Strategy 4.5.1: Explore opportunities for installing Fiber Optic (FIOS) infrastructure along corridors such as rail trail or main streets. The creation of rail-trails along former railroad corridors affords the perfect opportunity to simultaneously extend fiber optic and other utilities into the City's mixed-use centers more cost effectively. The creation of the rail-trail system should explore such opportunities so that the City is prepared to take advantage of such opportunities in the future.

Generic Environmental Impact Discussion: The proposed strategy is intended to result in greater high-speed internet To the extent that these resources resources within the City. are co-located with existing streets and trails, no adverse impacts are anticipated to result, although site specific SEQR would be required.

#### **Objective 4.6:** Attract new regional employers;

Strategy 4.6.1: Seek money for brownfield cleanup in order to create shovel ready sites. The City should seek all available funding in order to clean up former contaminated lands including Millen Steel, Luke Oil, Island Dock, L&M, and the Brick Yard. The City should seek public-private partnerships, wherever possible to leverage private capital to improve the environment and increase City employment.



Above (top to bottom): View of mixed use building in Uptown, view of mixed use building in Midtown; and view of mixed use building along West Strand. Throughout the City there are many multiple-story mixed-use buildings with vacant space above the first floor. The City can promote better utilization of these building through mixed use zoning that streamlines the development review process and the creation of attraction and residential business homesteading programs.

Generic Environmental Impact Discussion: The environmental remediation of contaminated sites will result in improved environmental and public health conditions. However, any subsequent development projects over remediated land will be required to address potential impacts in site-specific SEQR reviews.



Objective 4.7 Build upon existing strong industry clusters in the City, from Crafts and Art

Production to Manufacturing to Micro-Brewing to Information Technology and Data Management to Green Industry;

Strategy 4.7.1: Inventory existing industry clusters and ensure Zoning allows such uses to continue and expand. Certain non-nuisance industries have already situated within the City's mixed use areas and should be allowed to continue and expand.

Strategy 4.7.2: Identify industries that would complement existing industry clusters and develop business attraction program for such industries.



**Above:** R&F Handmade Paints in Midtown, one of many niche small-scale industries in the City.

Generic Environmental Impact Discussion: This policy is not likely to result in adverse environmental impacts.

# Objective 4.8: Promote small-business entrepreneurship, especially in the Arts and New Media Clusters;

**Strategy 4.8.1: Establish a Comprehensive City Directory of Businesses.** Through the Economic Development Agency, the City could post a map-based business and non-profit directory for the City. This would allow a prospective visitor to the area to investigate in one location the wealth of galleries, shops, restaurants and attractions that the City has to offer. Using Google Maps, the visitor could plan a visit to the City interactively seeing where different attractions are located. The City could get started by adding well known attractions and key businesses, and allow any business within the City to submit a form to have their business listed. Both land and water based recreational opportunities should be included to promote and increase eco-tourism.

Strategy 4.8.2: Continue to promote public-private communication and collaboration through an Arts Advisory Council.

Strategy 4.8.3: Continue to build solid working relationships with Neighborhood Business groups and a City-wide business alliance along with regional business organizations such as the Ulster County Regional Chamber of Commerce.

Strategy 4.8.4: Work closely with the Ulster County Office of Economic Development and the Ulster County Business Resource Center to share resources and reduce overlap.

Generic Environmental Impact Discussion: This policy is not likely to result in adverse environmental impacts. The policy could result in the public expenditure of funds, which could result in fiscal impacts, which would be considered against possible economic benefits to local businesses.

Objective 4.9: Promote development of human capital through job-training and adult education from advanced specialized education to English-language classes to build a more qualified local workforce and attract industry;



Strategy 4.9.1: Directly, or through partnerships, provide free focused training for English Language Mastery and Computer Literacy. As necessary, the City could use CDBG funds in order to fund or contribute to funding such classes, either via volunteers, staff or partnerships with SUNY or local not-for-profits. As practical, the City should explore providing such classes through a satellite campus of Ulster Community College located in Midtown.

Generic Environmental Impact Discussion: This policy is not likely to result in adverse environmental impacts. The training of the existing local workforce is likely to increase social equity and result in positive economic impacts to City households.

# Objective 4.10: Promote tourism based on historic resources and regional eco-tourism destinations as a new industry cluster;

Strategy 4.10.1: Promote Kingston as a Destination on a Route 87 Billboard.

**Strategy 4.10.2: Develop and implement a Comprehensive Signage Plan for the City.** Such a Plan would pull together themes and establish needs for signage at the gateways, way finding throughout the city and provide interpretation at critical locations.

Strategy 4.10.3: Develop and apply standards for "branding" the city in publications and online sites including taglines such as "historic is just our beginning." The City has a wealth of local artists that should be consulted in the development of the brand.

Strategy 4.10.4: Promote trolley service along waterfront and to City points of interest and leverage tourist rail service. Trolley Service should be provided from T.R. Gallo Park to the former Dayliner Dock at Kingston Point. Future extensions may include service to Island Dock, particularly if a maritime use such as a Hudson River aquarium is located there, as well as up along the proposed Hudson Landing Waterfront Promenade to the planned Hudson Landing community. Both the Trolley and the Catskill Mountain Railroad are unique attractions in the region and help to draw tourists to the communities. Efforts should be made to introduce patrons of these resources to other Kingston attractions.

Generic Environmental Impact Discussion: These strategies are not likely to result in significant adverse environmental impacts. "Branding" and promotion is intended to attract tourism to the area, or to capture tourism that is already headed to the local region. This could increase vehicular traffic and increase the daytime population, but much of the traffic is already headed through or by the City to destinations north, east and west.

# Objective 4.11: Work with State University of New York to provide education concentration related to a City niche, such as healthcare/nursing or hospitality.

Generic Environmental Impact Discussion: The policy of working with SUNY to provide education in line with existing industry concentrations is not anticipated to result in adverse environmental impacts. The policy is likely to result in synergies between education and industry and maximize the employment of graduates and increase the practicality of curriculum.

#### **Objective 4.12:** Streamline the Development Review Process

**Strategy 4.12.1: Designate local Type 2 SEQR list.** The State Environmental Quality Review Act allows local municipalities to designate their own Type 2 lists for uses that are not likely to result in environmental impacts. The City should avail itself of this ability especially for small commercial uses and changes of uses within existing structures.



Generic Environmental Impact Discussion: By rule the City may only designate actions as Type 2 if they so not result in significant adverse environmental impacts.

**Strategy 4.12.2:** Simplify and illustrate zoning and subdivision regulations. To the extent possible the City's development regulations should be simplified in language and in regulations. Definitions should be modernized, and the code should be brought into compliance with recent court decisions. The regulations should be illustrated where doing so promotes greater understanding. Alternatively a Zoning Handbook could be written in parallel with the code, which graphically illustrates the text provisions in an easy to understand manner.

**Strategy 4.12.3:** Establish a procedure for change of use. Where a use is transitioning from one permitted use to another within an existing structure or building, the City should not require a site plan or a public hearing. The City should instead concentrate on promoting facade or landscaping upgrades to the site.

**Strategy 4.12.4:** Simplify Code. The complexity of the existing zoning code is an impediment to redevelopment. A much simpler code would reduce processing time of development applications thereby mitigating an impediment to economic development.

Strategy 4.12.5: Develop revised procedures for site plan review which give authority for approval of site plans below certain thresholds to the staff of the Planning Department. This procedure will expedite the site plan review process and relieve the Planning Board of basically ministerial functions. In establishing the thresholds for administrative review, the City should consider those items which are listed in 6 NYCRR 617 as "Type 2" actions as well as those which are regularly approved by the Planning Board as a matter of course.

Generic Environmental Impact Discussion: The simplification of code procedures and presentation will not result in adverse impacts where the actual land use controls are not compromised.

# Objective 4.13: Work with partners to offer a comprehensive array of support services to businesses and investors who are committed to moving the City forward.

Strategy 4.13.1: Leverage the efforts of economic development partners. There are a number of economic development groups as well as other advocacy and interest groups engaged in separate and often duplicative efforts. The City should encourage the coordination of these groups, including the chamber of commerce, business alliances, historic preservation groups, neighborhood groups, arts alliances, housing advocates, and other organizations to concentrate on strategies for creating new jobs and encouraging private investment toward the City's goals. Methods could include sponsoring an annual economic development summit to discuss evolving concerns to tackle particular issues.

Generic Environmental Impact Discussion: This policy is not likely to result in adverse environmental impacts. The policy could result in the public expenditure of funds, which could result in fiscal impacts, which would be considered against possible economic benefits to local businesses.



Objective 4.14: To insure that City investments go to sustainable projects, require that applicants seeking City funding, tax incentives or private/public partnerships fill out a Sustainable development checklist and achieve a minimum score.

A Simpler Sustainable Development Checklist:

- use previously disturbed sites, protecting and restoring habitat
- \_\_\_\_repair and reuse existing buildings
- \_\_\_\_use products made from secondary or high recycled content
- \_\_use durable products and materials choose materials that will last
- \_\_\_\_use sustainable materials that are from rapidly renewable resources
- \_\_\_\_use materials with low embodied energy
- \_\_\_\_\_use products not heavily processed or manufactured, which tend to require more energy
- \_\_\_\_buy locally produced building materials
- \_\_\_\_use salvaged building materials when possible lumber, bricks
- \_\_\_\_eliminate or minimize use of pressure treated lumber
- \_\_\_\_ maximize use of renewable sources of energy solar, wind, geothermal
- \_\_\_\_ maximize use of natural light
- \_\_\_\_seek to avoid using potable water for landscaping or irrigation
- \_\_\_\_use waterless or water saving fixtures
- \_\_\_\_use 'green' infrastructure to manage stormwater rain gardens, grassy swales
- \_\_\_\_use innovative wastewater technologies
- provide storage, collection and delivery of recyclables to a recyclables processor

Generic Environmental Impact Discussion: This policy is not likely to result in adverse environmental impacts. The policy would likely result in more sustainable projects as a result of public financing, reductions in energy consumption, reduction of CO2 emissions, reduction in water consumption, waste generation, and/or stormwater runoff.



# **Plan: Transportation and Mobility**

## Introduction

A community's street network provides the framework upon which all land uses depend. The basic purpose of roads are to provide legal physical access to real property. However, the form of a network has implications beyond simple access and conveyance of people and property. During the period of rapid growth from the 1960s through the 1980s, road networks were designed principally with the aim of conveying motor vehicles through a network with the least amount of delay. This lead to wide lanes of free flowing traffic, multiple turning lanes, signalized intersections and relatively high speeds.

This pattern is exemplified by the drastically oversized four lane Interstate 587 connecting Albany Avenue/Broadway with Interstate 87. It is also exemplified by the width and design of Broadway which eschews cyclists, on-street parking and pedestrian crossings for vehicular traffic flow, despite this being an active commercial and cultural corridor bisecting high-density neighborhoods and the geographic center of the city.

### **Complete the Streets**

Now, in communities across the country, a movement is growing to "Complete the streets". Cities and towns are asking their planners and engineers to build road networks that safer, more livable, and are welcoming to everyone.... to enable safe access for all users, regardless of of age, ability, or mode transportation. This means that every transportation project will make the street network better and safer for drivers, transit users, pedestrians, and bicyclists - making your community a better place to live.

- National Complete Streets Coalition

In the late 1980s and into the 1990s, planners began to consider the implications that this approach had. Wide roads designed principally for vehicles were not well suited to pedestrian and bicycle traffic, encouraged high speeds, contributed to high levels of carbon emissions, led to large volumes of stormwater runoff, and was costly to maintain. Kingston is now looking to calm traffic, rather than expand roads to accommodate it.



Above: The ideal "Complete Street" with accommodations for pedestrians, bicyclists, transit and automobiles. Courtesy AARP Bulletin.

As the nation's largest generation enters retirement, there is a new appreciation for pedestrian and



bicycle access and mass transit. Younger generations are seeking more walkable communities where residents do not depend on individually-owned automobiles for access to necessary goods and services. The need for a street system that respects pedestrians, bicyclists and those with special mobility needs is becoming more apparent.

In the past, consumers with cars have chosen to patronize commercial establishments with easy vehicular access and parking, such as malls and commercial strips. Critically, younger people – the Millennials, Generations X and Y – are looking to traditional downtowns where they can live, walk or bike to shopping and other activities. These populations, as well as aging Baby Boomers, are much less car-centric and more interested in the walkable neighborhoods.

The City of Kingston envisions a new multi-modal transportation paradigm that encourages healthy, active living, promotes transportation options and independent mobility, increases community safety and access to community destinations, businesses, and healthy food, reduces environmental impact, mitigates climate change, and supports greater social interaction and community identity. This paradigm will provide safe and convenient travel along and across streets through a comprehensive, integrated transportation network for pedestrians, bicyclists, public transportation riders, drivers, and people of all ages and abilities, including children, youth, families, older adults, and individuals with disabilities.

Key elements for achieving this vision will be: 1) improving the street system's ability to move people and goods safely and efficiently, 2) revitalizing the historic grid network that exists in Kingston by implementing Complete Streets solutions and policies, 3) developing a long-range non-motorized transportation plan, 4) improving the safety of the system for all users, and 5) promoting the increased use of public transport.

The City and its citizens and institutions have pursued a number of initiatives including the Complete Streets Advisory Council, the Kingston Greenline, the Kingston Connectivity Project, and Bike-Friendly Kingston in support of this new transportation paradigm. The Ulster County Transportation Council has also provided significant







Above (top to bottom): View of Broadway from CSX Railroad overpass; view of Broadway looking west toward CSX Railroad overpass; and view from O'Neil Street looking toward Broadway. Each of these roadways is designed to primarily move high volumes of traffic, yet the wide width of each affords an opportunity to redesign these roadways with "complete street" design elements. Doing so will enhance the bicyclist and pedestrian experience and safety and result in a more inviting environment for people to live and visit.

planning support through a series of plans and studies including those listed in the Introduction to this Plan, which are included herein by reference. In addition, the Council has launched a comprehensive study – "Building a Better Broadway" – which is being prepared in coordination with this Plan.



Goal 5: Promote an effective and comprehensive transportation system that enhances safety, encourages and enables active mobility for all users of the streets including children, families, older adults, and people with disabilities, ensures accessibility, minimizes environmental impacts and encourages community connectivity;

Objective 5.1: Improve the street system's ability to achieve the dual goals of moving people and goods safely and efficiently while maximizing the value of streets as public spaces;

**Strategy 5.1.1: Promote and Implement Improvements as recommended by Ulster County.** The City supports the County's plans for improvement to several key corridors within the City as discussed in previous studies including: Washington Avenue Corridor Study, Ulster County Non-motorized Transportation Plan, Uptown Stockade Area Transportation Plan, I-587 Intersection Study, City of Kingston/Town of Ulster Quiet Zone and Pedestrian Safety and Mobility Analysis, and Route 32/Fair St Intersection Alternatives Analysis.

Strategy 5.1.2: Leverage new I-587, Broadway and Albany Avenue Roundabout as a model gateway to the City. The City should leverage this new roundabout as a gateway to Kingston, by ensuring the design of the center Island is adequately landscaped and/or adorned with an appropriate monument to reflect the City's character. This design can then become the model for gateway designs at other key entrances to the City. (See also: UCTC - City of Kingston - I-587 at Albany Avenue/Broadway Intersection Study).

Strategy 5.1.3: Consider intersection improvements to reduce automobile congestion, including single-lane traffic roundabouts or other treatments, while preserving non-motorized mobility.

Strategy 5.1.4: Create and maintain roadway efficiency by reducing congestion without compromising non-motorized mobility.

Strategy 5.1.5: Employ "traffic calming" techniques to reduce speeding and neighborhood cut-throughs.



Above: Example of complete street and road diet concepts. NYCDOT (from www.spur.org)

Strategy 5.1.6: Reduce carbon emissions by reducing vehicle trips (especially single-occupancy), miles traveled and idle times.

Strategy 5.1.7: Expand and capitalize on the city's compact development and classic grid system by encouraging further transit-oriented development and non-motorized transportation modes.

Strategy 5.1.8: Promote "green streets" designs to reduce stormwater runoff, combat air pollution, reduce area temperatures and save money on maintenance and repair.

Strategy 5.1.9: Encourage human-scale infill development to present a continuous façade along commercial corridors throughout the city, with purposeful placement of public squares or marketplaces to add texture and diversity to the streetscape.



Strategy 5.1.10: Establish consistent gateway treatments throughout the City's primary entry-points, including ornamental lighting, seasonal banners, tree plantings and landscaped medians.

Strategy 5.1.11: On principal arterials (Broadway, Albany Ave, I-587, etc.), consider traffic calming techniques that preserve level of service (LOS) while promoting pedestrian/bike safety and activating public spaces and commercial areas.

Strategy 5.1.12: On minor arterials (Washington Ave, Foxhall, etc.), utilize treatments including medians, pedestrian havens, limitation of curb cuts, limited/alternate side parking, sidewalks and bike lanes to increase safety and promote visual appeal while maintaining vehicle mobility.

Strategy 5.1.13: Maintain roadway efficiency with balanced roadway regulations. Assure that the major arterials serving Kingston work at their maximum capacity, without compromising pedestrian safety. Interstate 587, Route 32 and Route 9W function as arterial highways. However other major arterials including Broadway, but to a lesser extent, Albany Avenue and Washington Avenue function poorly and consideration should be given to redesigning these roads as partial boulevards, or of implementing a "road-diet" for these streets taking them from four lanes to three with a separated two-way cyclist route (consistent with the Kingston Greenline Conceptual Plan). Where wide enough, medians should be introduced. Where now too narrow, setbacks should be required that



Above: Image of complete street in Knoxville, TN with similar dimensions to Broadway in Kingston. The roadway configuration incorporates wide sidewalks, clearly defined crosswalks, designated bike lanes and two travel lanes for motor vehicles.

may later allow this possibility. (This would require a detailed survey.) The City should adopt guidelines that limit the number of non-residential curb cuts within certain distances, promote consolidated curb cuts for adjoining properties, and promote side road exits for businesses. Additionally, with certain improvements, it may be possible to develop angled head in or out parking along stretches of Broadway.

Generic Environmental Impact Discussion: The proposed policies if enacted could result in a significant transformation of the City's transportation infrastructure. These implementations could result in significant adverse impacts and thus should be the subject of site-specific SEQR. The policies themselves are intended to result in significant environmental improvements including the decreased use of private automobiles and decreased traffic congestion resulting in improved air quality, decreased fossil fuel consumption and decreased production of greenhouse gases. Policies regarding balanced roadway regulations should result in increased pedestrianism and cycling resulting in significant improvements to public health and safety. Green infrastructure measures should result in decrease stormwater runoff, increased aquifer recharge, and decreased erosion, siltation and contamination of receiving waters. Policies regarding capital improvements may result in fiscal impacts that must be weighed against benefits to public safety and health as well as global environmental benefits.



Objective 5.2: Transform all city streets into "Complete Streets" inclusive of pedestrians, cyclists and on-street parking, prioritizing key connections, such as Safe Routes to Schools, access from neighborhoods to commercial areas, and linking together existing and future multi-use trails and parks/recreation facilities;

Strategy 5.2.1: Develop new policies and tools to promote implementation of Complete Streets standards, in partnership with the Complete Streets Advisory Council.

- Include infrastructure that promotes a safe means of travel for all users along the right of way, such as sidewalks, shared use paths, bicycle lanes, and paved shoulders.
- Include infrastructure that facilitates safe crossing of the right of way, such as accessible curb ramps, crosswalks, refuge islands, and pedestrian signals; such infrastructure must meet the needs of people with different types of disabilities and people of different ages.
- Ensure that sidewalks, crosswalks, public transportation stops and facilities, and other aspects of the transportation right of way are compliant with the Americans with Disabilities Act and meet the needs of people with different types of disabilities, including mobility impairments, vision impairments, hearing impairments, and Ensure that the ADA Transition Plan others. includes a prioritization method for enhancements and revise if necessary.
- Prioritize incorporation of street design features and techniques that promote safe and comfortable travel by pedestrians, bicyclists, and public transportation riders, such as traffic calming circles, additional traffic calming mechanisms, narrow vehicle lanes, raised medians, dedicated transit lanes, transit priority signalization, transit bulb outs, road diets, high street connectivity, and physical buffers and separations between vehicular traffic and other users.



Advanced School Crossing Pavement Marking



**High Visibility Crosswalks** 



Yellow School Zone Crosswalks

Above: Illustration of different styles of school crossing marking that can be used in the City to provide safe routes to school.

Courtesy: Ulster County Transportation Council's Safe Routes to School Toolbox.

- Provide pedestrian-oriented signs, pedestrian-scale lighting, benches and other street furniture, bicycle parking facilities, and comfortable and attractive public transportation stops and facilities.
- Encourage street trees, landscaping, and planting strips, including native plants where possible, in order to buffer traffic noise and protect and shade pedestrians and bicyclists.
- Reduce surface water runoff by reducing the amount of impervious surfaces on the streets.
- Develop a pedestrian crossings policy to create a transparent decision-making policy, including matters such as where to place crosswalks and when to use enhanced crossing treatments.
- Develop policies to improve the safety of crossings and travel in the vicinity of schools and parks.



- Develop a new sidewalk program that will provide standards and guidelines for sidewalks throughout the city that will specifically address the problem presented by the current sidewalk code where homeowners are responsible for maintenance of aging sidewalks, but it is not consistently enforced.
- Consider developing a transportation demand management/commuter benefits ordinance to encourage residents and employees to walk, bicycle, use public transportation, or carpool.
- Develop a checklist for Kingston's development and redevelopment projects, to ensure the inclusion of infrastructure providing for safe travel for all users and enhance project outcomes and community impact.
- Develop and formally adopt local design standards for Complete Streets that address travel along roadways, crossings, and universal accessibility and that provide a high degree of user satisfaction for non-motorized users.
- Develop policies and strategies to preserve the city's historic bluestone sidewalks where appropriate and incorporate into Complete Streets guidelines
- Policies and strategies to preserve the city's historic bluestone sidewalks should be developed and incorporated into Complete Streets guidelines so as to promote implementation of the recommendations of the recently completed Kingston Bluestone Sidewalk Survey with regards to rehabilitating, restoring and preserving bluestone sidewalks and resources in Kingston.



**Above** (top to bottom): Gateway to dedicated rail trail, which is a multi-purpose trail; example of an on-street painted bike path and an off-Street combination sidewalk/bike path.

Strategy 5.2.2: Ensure that design standards are incorporated into all City, County, State and Federal projects involving streets/roadways within the City, at all stages of planning, design, approval, construction, and maintenance.



Strategy 5.2.3: Modify local funding criteria to ensure that existing and future transportation funding is available for Complete Streets projects/improvements.

Strategy 5.2.4: Identify additional funding streams and implementation strategies to retrofit existing streets to include Complete Streets infrastructure. The City could pursue funding through the NYSDOT Safe Routes to Schools and Transportation Alternatives Program to make complete street improvements. For roads that are designated State or County Highways, the City should ensure that its desire for complete street improvements is recognized so that program funding can be included for such improvements in the NYSDOT Transportation Improvement Program (TIP).

**Strategy 5.2.5: Consider conversion of I-587 to a State Highway of reduced scale.** In addition to design of the intersection itself, the I-587 Intersection Study considered the possibility of converting I-587 to a state highway and providing intersections from it with an extended Uptown street system (through a redesigned neotraditional Kingston Plaza). The plan would expand and intensify Uptown and the Kingston Plaza area and create opportunities for mixed use development. The proposition of redesigning Kingston Plaza to a mixed-use neotraditional type retail center with direct bridge access to I-587, is an interesting, expensive and difficult proposition to implement, but should be given serious consideration, should the Kingston Plaza wish to reconfigure in such an arrangement. Still, the underlying concept of converting I-587 to a State Highway and putting the thoroughfare on a "road diet" by introducing a landscaped median and reducing the highway to two lanes or reducing lane widths while maintaining four lanes, could improve the aesthetics of this City gateway. While a bridge over the Esopus would be costly, it potentially could be funded privately in order to provide much better access from Kingston Plaza to the regional road network. (See also: UCTC City of Kingston - I-587 at Albany Avenue/Broadway Intersection Study)

Strategy 5.2.6: Implement the recommendations of the Kingston Greenline Conceptual Plan to convert abandoned railroad beds to multi-use trails providing off-road pedestrian and cyclist routes throughout the City. The City is crisscrossed with a number of now defunct rail lines. Wherever possible, the City should seek funding to convert these rights-of-way to multi-use trails providing cycling, skating and pedestrian facilities for both non-motorized off-street The Kingston Greenline travel as well as recreation. Conceptual Plan lays the groundwork for this off-road network with linkages through the conversion of existing vehicular streets to complete streets. Not only would this system provide an alternative pedestrian and cycle infrastructure throughout the City, but if extended out of the City into neighboring communities, routes can funnel potential new business patrons into the City and serve as an eco-tourism attraction. It is recommended that implementation prioritize streets identified as part of the Kingston Greenline, including the Midtown hub, East Strand/North Street, and on-street connections from Midtown to the Wallkill Valley Rail Trail.

"Implement the recommendations of the Kingston Greenline Conceptual Plan to convert abandoned railroad beds to multi-use trails providing off-road pedestrian and cyclist routes throughout the City."

- Kingston Greenline Conceptual Plan

Strategy 5.2.7: Employ "traffic-calming" techniques to reduce speeding and neighborhood cut-thrus (as well as to improve pedestrian and bicycle safety). Colored/striated crosswalks should be clearly marked on all key pedestrian crossings throughout Kingston, starting in Midtown, Uptown, Rondout and at schools. Other permanent measures (such as chicanes, chokers, raised crosswalks, speed humps and speed tables) should be pursued, but always with consideration of the effects of these devices on the overall traffic pattern, driver safety, and the ability of emergency vehicles and trucks to navigate streets. As a general rule, temporary measures (such as striping to narrow lane widths and / or provide bike lanes) should be employed as a test before permanent measures are undertaken.



Generic Environmental Impact Discussion: The proposed policies if enacted could result in a significant transformation of the City's transportation infrastructure. These implementations could result in significant adverse impacts and thus should be the subject of site-specific SEQR. The policies themselves are intended to result in significant environmental improvements including the decreased use of private automobiles and decreased traffic congestion resulting in improved air quality, decreased fossil fuel consumption and decreased production of greenhouse gasses. Policies regarding complete streets and traffic calming should result in increased pedestrianism and cycling resulting in significant improvements to public health and safety. Policies regarding the Interstate 587 road diet should result in decreased stormwater runoff from decrease in impervious surfaces, but a site-specific SEQR review will be required, especially in light of the adjacent Esopus Creek and freshwater wetlands. Policies regarding capital improvements may result in fiscal impacts that must be weighed against benefits to public safety and health as well as global environmental benefits.

Objective 5.3: Develop and implement a long-range plan for a comprehensive and effective active transportation network for residents and visitors.

Strategy 5.3.1: Prioritize efforts to provide non-motorized bicycle and pedestrian connections between housing, jobs, services, educational facilities and transit locations utilizing existing rail beds and other public lands/ROWs.

Strategy 5.3.2: Identify physical improvements that would make bicycle and pedestrian travel safer and more convenient along current major bicycling and walking routes and the proposed future network, prioritizing routes to and from parks and schools.

Strategy 5.3.3: Identify safety/accessibility improvements to pedestrian and bicycle routes used to access public transportation stops; collaborate with Kingston Citibus and UCAT to relocate stops where advisable.

Strategy 5.3.4: Identify safety challenges for pedestrians, bicyclists, or other users through methods such as walkability/bikeability audits; analyze data; and develop solutions to safety issues.

Strategy 5.3.5: Prioritize modifications to the identified locations and identify funding streams and implementation strategies, including which features can be constructed as part of routine street projects.

Strategy 5.3.6: Develop programs to encourage bicycle use, such as enacting indoor bicycle parking policies to encourage bicycle commuting, or testing innovative bicycle facility design.

Generic Environmental Impact Discussion: The proposed policies if enacted could result in a significant transformation of the City's transportation infrastructure. These implementations could result in significant adverse impacts and thus should be the subject of site-specific SEQR. The policies themselves are intended to result in significant environmental improvements including the decreased use of private automobiles and decreased traffic congestion resulting in improved air quality, decreased fossil fuel consumption and decreased production of greenhouse gasses. Policies regarding complete streets and traffic calming should result in increased pedestrianism and cycling resulting in significant improvements to public health and safety. Policies regarding expanded public transportation and facilities development may result in fiscal impacts that must be weighed against benefits to public safety and health as well as global environmental benefits.

# Objective 5.4: Improve the actual and perceived safety of roadways, sidewalks, and paths/trails within the City for all users.

Strategy 5.4.1: Beautify intersections at major City Gateways. The City should consider planting dense colorful flowers beds and/or other decorative landscape treatments at its principal gateways. Such plantings would have to be maintained by the City or a partner agency/institution but could help to improve the identity of the community, and the City could seek business sponsorship in



exchange for discrete signage. Gateways could be made to reflect the unique nature of the City's three neighborhoods, for example providing a maritime appearance with tall grasses and cordage gateways at the Rondout; providing very formal gardens at gateways at Uptown; and modern sculpture at gateways near Midtown.

Strategy 5.4.2: Collaborate with the Kingston City School District, senior centers, advocacy groups, and public safety departments to provide community education about safe travel for pedestrians, bicyclists, public transportation riders, and others.

Strategy 5.4.3: Use crime prevention through environmental design strategies to increase safety for pedestrians, bicyclists, and other users.

Strategy 5.4.4: Encourage public safety departments to engage in additional enforcement actions in strategic locations through Community Oriented Policing strategies such as foot/bicycle patrols and neighborhood outreach.

Strategy 5.4.5: Support the Implementation of the recommendations of Ulster County Transportation Council's City of Kingston / Town of Ulster Quiet Zone and Pedestrian Safety and Mobility Analysis: 2006. The study assessed the feasibility and costs of implementing a Quiet Zone and performed a pedestrian safety and mobility analysis for the City of Kingston's six grade crossings. "The City should consider planting dense colorful flowers beds and/or other decorative landscape treatments at its principal gateways. "

- Kingston Comprehensive Plan

Generic Environmental Impact Discussion: The proposed policies are not anticipated to result in significant adverse impacts. The policies are intended to result in increased pedestrian and cyclist safety resulting in significant improvements to public health and safety.

# Objective 5.5: Promote increased use of public transit by improving efficiency, accessibility and convenience.

Strategy 5.5.1: Partner with UCTC & UCAT to enhance and expand public transportation services and infrastructure throughout Kingston and the surrounding region. The City should consider providing expanded bus service to train stations in Rhinecliff and Poughkeepsie and other destinations in partnership with Ulster County. Bus service to surrounding community points of interest should be enhanced and centered around a transit hub in proximity to the Kingston Center of SUNY Ulster (KCSU) campus that can serve the dual purpose of opening access to Ulster County for City residents, and of providing affordable transportation for residents in surrounding communities to access higher education. Coupled with Citibus service, this would enhance access to County Offices, Broadway and cultural uses in all three mixed-use cores (Uptown, Midtown and Rondout) to surrounding communities.

Strategy 5.5.2: Promote the enhancement and marketing of a local bus/paratransit system that increases personal mobility and travel choices, conserves energy resources, preserves air quality, and fosters economic growth. In addition, to offering broader service, the dissemination of information on the availability, cost, routes and schedule of service should be enhanced through on-line, phone app, and physical on-street signage.



Strategy 5.5.3: Work jointly with UCTC & UCAT to provide destinations and activities that can be reached by public transportation and are of interest to public transportation dependent populations, including youth, older adults, and people with disabilities.

Strategy 5.5.4: Incorporate infrastructure to assist users in employing multiple means of transportation in a single trip in order to increase transportation access and flexibility; examples include, but are not limited to, provisions for bicycle access on public transportation, secure bicycle racks at transit stops, access via public transportation to trails and recreational locations, and so on.

Strategy 5.5.5: Ensure that public transportation facilities and vehicles are fully accessible to people with disabilities.

Strategy 5.5.6: Partner with UCAT and UCTC to implement recommendations from the 2010 Ulster County Transit System Coordination & Development Plan and to collect data and establish performance standards.

Generic Environmental Impact Discussion: These policies are intended to result in significant environmental improvements including the decreased use of private automobiles and decreased traffic congestion resulting in improved air quality, decreased fossil fuel consumption and decreased production of greenhouse gases. Policies regarding expanded public transportation and facilities development may result in fiscal impacts that must be weighed against benefits to public safety and health as well as global environmental benefits.



# **Plan: Historic Resources**

During the public outreach phase of Kingston 2025, it became clear that the overwhelming majority of Kingston residents and stakeholders saw Kingston's historic resources as one of its greatest assets. From providing educational opportunities, to establishing neighborhood character, to drawing tourism, the City's historic resources and their preservation drew the most consistent interest.

Kingston is unique in the richness of its history. Its history as one of three original Dutch settlements in the United States, is on display throughout the Stockade District and the Old Dutch Church. Its burning at the hands of the British during the Revolutionary War is remembered and re-enacted each odd-numbered year. The Bluestone that once traveled down the Esopus from the Catskills to market in New York City lines its sidewalks. The remnants of its brick making industry is evident along the Hudson River waterfront. The maritime history of the Rondout survived Urban Renewal from the Kingston Point Lighthouse and Ferry Landing to the decaying dry docks at Island Dock. The bones of Kingston's textile industry are now the foundation for a burgeoning artist community. History is evident throughout the City and the success of its land use policies depends on an appreciation of that history.

Kingston contains four designated historic districts. Two of these - the Stockade District and the Rondout-West Strand District (which includes the adjacent West Strand District) are included on the National Register of Historic Two others - the Fair Street District and West Places. Chestnut Street District were designated by the City under local law.

The Stockade Historic District is located in Uptown and contains several contributing structures, notably the



Above: National Register of Historic Places Senate House circa, 1676. The house was built by Wessel Ten Broeck and briefly served as the meetinghouse for the New York State Senate beginning on September 9, 1777.



Above: Stockade Historic District Boundary.

Senate House State Historic Site, the Old Dutch Church, the Ulster County Courthouse. The District itself is located over the historic site of Wiltwyck, a Village surrounded by Stockade Walls that give the district its name and some of its contributing structures or parts of structures date back to 1660, when the area was first settled by order of Peter Stuyvesant to avoid conflict between settlers and the Esopus Native American tribe.


Kingston's Hudson River shoreline is included in the viewshed of several state - and nationally recognized scenic areas, including: the Hudson River itself, the Sixteen mile National Register District, Estates District Area of Statewide Significance, and the Mid-Hudson Historic Shorelands Scenic District.




The Rondout was settled in the early 19th century when the D&H Canal linked the Hudson River at the mouth of the Rondout Creek to the upper Delaware River, opening up a water route for the shipping of coal from Pennsylvania to New York City. Other more local industries including cement, bluestone and brick soon followed and by 1855 the Village of Rondout had 6,000 residents - more than the Village of Kingston (now approximately Uptown). Urban Renewal of the 1960s cleared much of the historic Rondout, but implementation never proceeded west of Broadway, and the Rondout -West Strand Historic District contains more than 30 recognized contributing structures that exemplify the architecture and life of the 19th century.

The Fair Street and Chestnut Street Districts also contain clusters of important historic structures that are regulated by the Local Historic Landmarks Preservation Commission. While these Districts contain a preponderance of historic resources, it is noted that the City also contains a myriad of individual historic

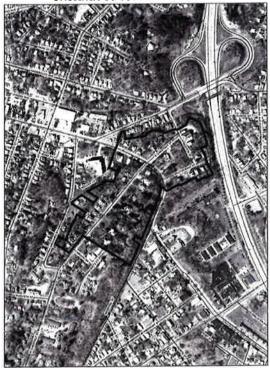
**Rondout Historic District** 



resources outside of these districts. Kingston is also located in the Hudson River Valley National Heritage Area. The Heritage Area, which was designated by the United States Congress in 1996 stretches from Saratoga to Mount Vernon, NY as an area of critical historic, cultural and natural resources of the United States. The program, which is run through the United States National Park Service, provides funding and assistance to government, not-for-profits and individuals interested in preserving, interpreting, and marketing the region's historic, cultural and natural resources.



**Chestnut Street Historic District** 



# Goal 6: Promote further preservation of City historic and architectural resources and leverage them for further economic development;

### Objective 6.1: Continue protection of existing historic assets through recognition

**6.1.1**: **Map existing historic resources and make available to the public.** Working with the local historian, Landmarks Commission, Heritage Area Commission and Planning Department, a map of Historic Resources within the City of Kingston should be commissioned and distributed in local places of assembly, the Kingston library and popular shops and restaurants and area hotels. Some mapping and a significant amount of content has already been prepared and made available through the Kingston website and at the visitor center. Therefore the task will be to refine and generate interest rather than to fully inform.

Strategy 6.1.2: Continue the local historic plaque program through the Landmarks Commission to recognize renovated or well-maintained historic buildings. Encourage local landowners with Landmarks to provide plaques in front of their buildings including the history and/or original pictures of a site.

**Strategy 6.1.3:** Develop a visible "Kingston Heritage Trail" network. This should consist of assigning a symbol for each Historic District (e.g. original Courthouse or Stockade Map for Stockade District; boat for Rondout) hanging banners from streetlights posts identifying the district. This would make people aware that they are in a special area of Kingston (see also recommendation 1.3.1).

Strategy 6.1.4: Place significantly sized strategy markers or signage at the entrances to the Stockade and Rondout Districts to make people aware that they are entering historically important section of the City.

**Strategy 6.1.5: Design a walking trail through Historic Districts.** The Friends of Historic Kingston has already designed walking tours for the Stockade, Rondout and Chestnut Street Districts. The City should cooperate with the FOHK and other historic protection advocacy groups as well as the Heritage Area Commission, Landmarks Commission to place small way-finding markers similar to hiking trail blazes at intervals along the trail. Markers could have initials KHT (Kingston Heritage Trail) along with the symbol for and name of each district.

Strategy 6.1.6: Develop phone apps with information about the landmarks in a district so that people are both informed and entertained.



Strategy 6.1.7: Ensure that the Greenline provides entryways into the City's Historic Districts. This may provide an opportunity to market portions of the Greenline as the "Kingston Heritage Trail" – 400 Years of History at Your Feet. This effort should seek funding assistance by the Greenway Conservancy.

Strategy 6.1.8: Support the preparation of Preservation, Interpretive and Marketing Plans. Α City-wide Preservation plan should be developed that catalogs existing historic resources, existing preservation mechanisms, identifies any gaps in protections, and identifies additional resources to be preserved. An Interpretive Plan should be developed that develops a detailed, cohesive and practical plan for telling the story of Kingston's historic resources to visitors. The Interpretive Plan would consider different approaches to the Visitor experience, from formal tours of resources, to interpretive signage, to online and digital phone applications. Goals, for interpreting historic resources would be more completely identified from tourist attraction to education and preservation. Lastly, a Marketing Plan should be developed to draft a strategy for generating interest in Kingston's historic resources through advertising, online marketing, events and other means. All three plans may be developed together or in stages, but must involve existing civic and quasi-governmental entities currently preservation advocacy or engaged in historic administration.

Generic Environmental Impact Discussion: Creating interest in the "historical" aspect of the city will increase the tourism and make it a place of interest for those visiting New York State. Significant adverse environmental impacts are not anticipated as a result of these policies.

Objective 6.2: Simplify the regulatory programs and protections to ease processing of development approvals involving Historic resources;



Strategy 6.2.1: Develop procedures to coordinate and streamline review functions by multiple agencies. Preservation of valuable historic resources must be ensured while expediting the reviews required by zoning and related laws.





Above (top to bottom): View of West Strand looking toward Broadway in the Rondout District; and view from Clinton Street looking away from the Senate House. Kingston is a walkable City with many rich historic resources.

Generic Environmental Impact Discussion: Significant adverse

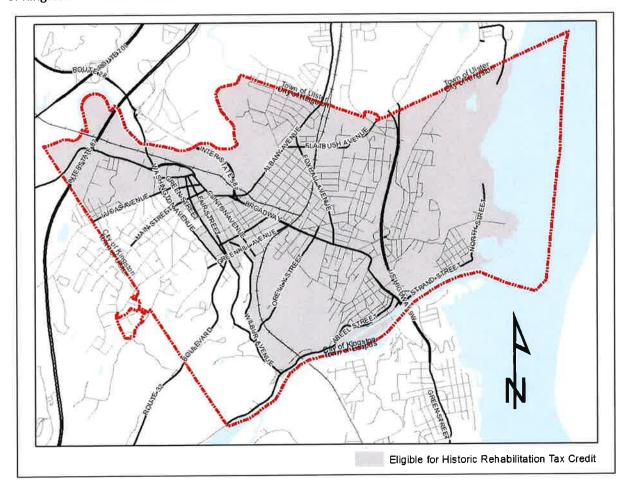
environmental impacts are not anticipated as a result of this policy. Preservation of historic resources is likely to be enhanced where the protections are not compromised, but the process is simplified, thereby encouraging private investment in historic structures. Objective 6.3: Actively seek preservation and maintenance of historic resources through public-private partnerships, including seeking State Funding for rehabilitation;

Strategy 6.3.1: Allow a zoning incentive for adaptive reuse of landmark buildings, should their current use prove untenable. This density incentive would complement the federal financial incentive provided under the National Register Tax Act for buildings listed on the National Register of Historic Places. The



Above: View of the corner of Wall Street and North Front Street in Uptown Kingston.

density bonus should apply only to the yield possible in the existing buildings, and not to new construction; i.e., it should not be employed as a circumvention of the underlying density, so much as a way to not render landmarks obsolete. Additionally, the State through the Office of Parks, Recreation and Historic Preservation provides Rehabilitation tax credits for both homeownership and commercial properties that may be leveraged for any eligible rehabilitation project, but especially for adaptive reuse of currently obsolete and vacant commercial and industrial buildings. Eligible census tracts in the City of Kingston are shown below.





Strategy 6.3.2: Task Landmarks Commission Assistance to local Landmark Owners. with Encourage a close working relationship between the Landmarks Commission, the local historian and the NYS Office of Parks, Recreation and Historic Preservation for input on Local Landmarks and Landmark Districts and available funding for improvements of structures. The Landmark Commission should work to inform Landmark Owners or owners of Landmark-eligible structures of funding opportunities and other financial preservation incentives available through the State or Federal Government and not-for profit organizations. Assistance with grant applications should be a responsibility of the Landmarks Commission and members should be required to devote a certain



**Above**. Illustrative example of uniform streetscape improvements that could be considered for Uptown.

members should be required to devote a certain Source: Vermont Transportation Fund amount of their meeting time to owner assistance in addition to review of applications.

Generic Environmental Impact Discussion: Significant adverse environmental impacts are not anticipated as a result of this policy. A reasonable density increase is not likely to significantly impact area population density. Providing greater incentive for preservation of existing structures should result in greater private investment in historic resources. Guidance from the Landmark Commission should assist those seeking to rehabilitate and preserve the City's historic structures.

Additional Strategies Regarding Historic Preservation elsewhere in Plan:

**Strategy 1.4.1:** Create a cohesive design for public infrastructure and signage that celebrates the **qualities of each of the City's primary neighborhoods.** (Discusses potential funding through Urban Cultural Parks Program)

Strategy 4.10.5: Leverage New York State Historic Rehabilitation Tax Credits to Rehabilitate Vacant Obsolete Commercial and Industrial Buildings for new Uses.

**Strategy 4.13.1: Leverage the efforts of economic development partners** (Include Historic Preservation Advocacy groups in economic development discussions)

Strategy 7.2.2: Ensure that Kingston's Bluestone and other historic materials are highlighted and protected in transportation and way-finding projects, and that these projects are planned with the potential of historic materials for placemaking central to the process.

Strategy 8.4.3: Streamline Broadway Overlay District design standards.

Strategy 9.5.1: Develop directional signage unique to Uptown (Reflect the history of the area).

Strategy 9.5.2: Encourage the County to rehabilitate historic structures to fulfill space needs whenever possible.

**Strategy 9.5.3: Promote uniform streetscape improvements throughout Uptown** (appropriate with the historic character of the area).

Strategy 9.7.2: Provide more concrete design standards for development in the Stockade Area.

Strategy 10.5.1: Develop Design Guidelines for the Rondout.



# **Plan: Public Facilities**

The City contains an impressive collection of parks providing neighborhoods with local recreational needs. In the face of added maintenance costs, the City has looked to consolidate programming at several central locations. Previous planning studies recommend a new neighborhood park in the Stockade District, as well as significant improvements to Kingston Point Park. The Hudson Landing Promenade will offer a new significant regional recreational amenity that may serve to draw tourists to the City. Additionally, public outreach performed for the Comprehensive Plan indicated a demand for public park facilities in Midtown.

The City has a partially combined sanitary and storm sewer. The sewer is currently beyond its existing permitted capacity due to infiltration during storm events, and there are existing issues with regard to overflows



**Above**: City Hall, circa 1872 is a fine example of Victorian Architecture. At the time the building was constructed, Kingston was an important economic center during the height of the canal and steamboat era of the mid-19<sup>th</sup> century. This recently restored building is home to city government and is an important civic anchor on Broadway.

during severe storms. The City is continuing to work towards remedying this, including retention of effluent during storm events, but any significant increase in housing density would likely tax the system further.

The Army Corps of Engineers has decertified the levees along the Esopus Creek, increasing the risk of damage during extreme storm events. The suitability of lands along the Esopus creek to support future development is limited. Additionally, the City currently experiences flooding along Main Street near Emerson Street, along Hurley Avenue, along Tannery Brook at Amy Court, and along the Strand. Future development in these areas must consider these physical constraints.

## Goal 7: Be proactive rather than reactive in improving public infrastructure including City streets, water and wastewater infrastructure, as well as enhanced park facilities;

Objective 7.1: Improve the operation of the wastewater treatment system and safeguard the infrastructure from future surge and sea level rise;

Strategy 7.1.1: Develop a plan to mitigate both near- and long-term risk to the wastewater treatment facility. This plan should consider the life cycle of plant components, the value of the property for other uses, and innovative approaches (e.g., distributed systems and shared municipal services) that may effectively meet the wastewater treatment needs for the City and surrounding communities over the long term. The Plan should address the issues arising from the partial interconnection of the storm and sanitary sewer systems that lead to the inability to properly treat higher volumes during large storm events (combined sewer overflows). The treatment plant location within the current 100-year flood zone and the implication of increasing sea level elevation must be considered as well.



Strategy 7.1.2: Implement and improve the Long Term Control Plan so that combined sewer overflows are reduced.

Strategy 7.1.3: Reduce stormwater, erosion, upland flooding and combined sewer overflows through green infrastructure, low-impact development and best stormwater management practices. Green infrastructure including large forests, meadows, wetlands, floodplains and riparian buffers should be retained where feasible in order to naturally store, infiltrate and treat stormwater runoff. Implementation of low-impact development practices incorporate a number of less intrusive measures to allow precipitation to infiltrate into the ground instead of running off into storm or combined sewers. These measures include street trees, rain gardens, bioswales, green roofs, and on-site storage and use of stormwater for irrigation.

Strategy 7.1.4: Promote natural vegetation, swales, rain gardens, and similarly environmental conscious landscape practices. The zoning ordinance should be revised to require such practices in connection with industrial, commercial and multifamily development (i.e., exempting single-family and two-family homes). Natural vegetation is especially important, as it requires less watering and pesticides for its care.

Strategy 7.1.5: Protect and maintain the quality of water service and all utility services provided by the City of Kingston.

Generic Environmental Impact Discussion: The proposed recommendations to remedy existing sewage plant overflows and reduce flows into the combined sanitary/storm sewer will result in significant environmental benefits to the Rondout creek and Hudson River as well as fiscal benefits to the City.

#### Objective 7.2: Improve the condition and appearance of the City's roadways and sidewalks;

Strategy 7.2.1: Seek partnerships and seize upon every opportunity to "green" streets, sidewalk spaces, paths, and waterfront areas. The City, in partnership with its residents and, when appropriate, the County, should plant street trees, install flower-filled window boxes, and create mini-gardens of potted plants. The City should continue to do so, as often as practical with local organizations focused on beautification, open space and natural resources. To the extent possible larger vacant City-owned open spaces should be considered for their suitability as community gardens either as long-term or temporary uses.

Strategy 7.2.2: Ensure that Kingston's Bluestone and other historic materials are highlighted and protected in transportation and way-finding projects, and that these projects are planned with the potential of historic materials for placemaking central to the process. A complete comprehensive survey of Bluestone sidewalks and resources for Kingston, including an inventory of resources held in the City's Bluestone Bank and the development of a process for the use of the Bank's resources should be developed. A prioritized program to restore, rehabilitate, or preserve Kingston's Bluestone sidewalks and resources should also be developed. Regulations should be promulgated regarding the care and preservation of Bluestone by property owners and developers; require building permits and review by the City's Historic Landmarks Preservation Commission for sidewalk repair and construction.

Generic Environmental Impact Discussion: Recommendations to beautify and protect the historic integrity of Kingston streets is not anticipated to result in adverse environmental impacts. Positive benefits to community character are anticipated to result.

Objective 7.3: Increase the access and maintenance of neighborhood parks and recreation facilities;

Strategy 7.3.1: Implement and prioritize the goals and recommendations outlined in the City's Parks and Recreation Master Plan. The Parks and Recreation Master Plan is a detailed and comprehensive planning document that supports maintaining and further developing the City's parks, which are an important asset from a quality of life, recreational and natural resources perspective. Prioritizing the goals and recommendations of the plan and setting a timetable for securing grants and funds to support the work is necessary for implementation.

# Objective 7.4: Increase the more efficient use and availability of public and private parking resources throughout the City, but especially along the Broadway Corridor.

Strategy 7.4.1: The City should consider assembling relevant survey and ownership information for parking resources throughout the City, but especially within the core areas and along Broadway. The City should pursue funding opportunities to supplement these surveys as necessary. Wherever possible, the City should encourage the shared use of parking through public/private parking arrangements that allow for public use of parking facilities during off-peak hours. As necessary the City should look to acquire additional land at strategic locations throughout the core areas to provide public parking where current supply is inadequate.

Objective 7.5: Establish a City-led consortium of public and private utility providers (Utilities) to coordinate infrastructure upgrades and maintenance with the City's land use and sustainability plans.

Strategy 7.5.1: Through the consortium, establish ongoing procedures and regular communication mechanisms with the utilities, including but not limited to quarterly meetings, to coordinate facility maintenance and expansion with local land development.

Strategy 7.5.2: Provide timely effective notice to the utilities to encourage coordination of public and private utility trenching activities for new construction and maintenance and repair of existing roads and sidewalks.

Strategy 7.5.3: Promote, when reasonably feasible, co-location of new public and private utility distribution facilities in shared trenches and coordination of construction timing to minimize disruptions and reduce the cost of utility delivery.

Strategy 7.5.4: Require the Utilities to provide notification to the City prior to any maintenance or removal of vegetation in City right-of-way.

Strategy 7.5.5: Ensure that all maintenance, repair, installation, and replacement activities by the Utilities are consistent with the City's land use regulations and environmental ordinances.

Strategy 7.5.6: Prior to seeking City approval for facilities, the Utilities are encouraged to solicit community input on the siting of proposed facilities which may have a significant adverse impact on the surrounding community.



Objective 7.6: Pursue opportunities to enhance the use and distribution of renewable energy in the City, and augment the City's efforts to increase energy efficiency and conservation.

Strategy 7.6.1: Engage in efforts to advance the use of microgrids and other future electrical generation and distribution technologies that will increase the reliability and resiliency of the electrical grid used by the City, its residents and businesses.

Strategy 7.6.2: Encourage energy conservation measures in City-led development projects to enhance energy efficiency through combinations of site planning, landscaping, building design and construction practices.

Strategy 7.6.3: Encourage residents and businesses to participate in the Solarize Hudson Valley program or other such programs that promote residential and commercial energy efficiency improvements, retrofits or upgrades to reduce the City's overall consumption of electricity.

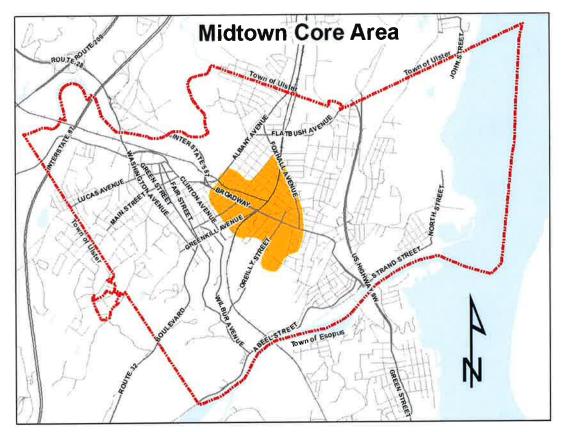
Strategy 7.6.4: Encourage commercial and industrial property owners to use Property Assessed Clean Energy (PACE) financing or other creative financing mechanisms and structures to make energy efficiency and renewable energy upgrades to their buildings.

Generic Environmental Impact Discussion: The City considered the SEQR requirements at the time of preparation of this policy document, and that SEQR review is incorporated here by reference.



## **Midtown Core Area** Plan:

Midtown is the geographic heart of the City and it became the site of many major public facilities after merger of the Villages of Kingston and Rondout, such as City Hall, the main post office, Kingston High School and Kingston Hospital among others. However, Broadway also served as the connector between the two original villages and became a corridor rather than a place. Due to its length, Broadway depended on auto traffic to serve as a commercial corridor providing access and services to motor vehicles on their way between Rondout and Kingston (Uptown). Perpendicular to and forming an "X" with Broadway was the junction of principal rail lines, which supported industry behind either side of Broadway. Residential areas for industrial workers and employees of Broadway businesses filled the side streets around these two corridors.



With the introduction of the big-box auto-centric corridor to the north, in the suburban Town of Ulster, and the departure of the majority of manufacturing industry from the City, the Midtown area is in severe transition. Its current configuration has become unsustainable and home to the poorest, most under-served neighborhood in Kingston. In order to reinvigorate the Midtown Area a new approach must be taken. This approach begins with significant replanning of a central core area around a new use paradigm. Rather than seek to continue the unsustainable pattern of use by attempting to fill empty storefronts, or find new users for defunct industrial buildings, the City should pursue a new pattern of development focused on industry clusters that have organically settled into the area without significant enticement. Generally, new uses should be focused on the arts, education, entertainment and ethnic diversity.



The strategies provided herein are intended to complement and build upon The Midtown *Business, Education, Art and Technology (BEAT)* Plan that was initiated by past Mayor Shayne Gallo with the support of education officials from Ulster County. The strategies contained herein were also developed with the understanding that Ulster County is presently funding a Broadway Corridor study that is intended to address traffic circulation and complete street improvements. The recommendations contained in this Plan are general concepts and it is understood that more specific plans and strategies would be developed in the Broadway Corridor Study.

The strategies contained herein are intended to provide a concise action-oriented plan for implementing sound, quality of life enhancements, within Midtown. These improvements include complete street enhancements that strengthen multi-modal connections and improve walkability; visual and physical enhancements to the streetscape and buildings along Broadway; improved housing opportunities through mixed-use adaptive reuse and infill development; and critical parks and recreational investments -- all of which are needed to transform Midtown from an outdated commercial artery, with its surrounding assemblage of industrial, warehouse and wholesale buildings along its railroad corridors, into a socially and economically vibrant place where people in the City and surrounding region want to live, shop, work and be entertained.

## The Need for A New Land Use Approach for Midtown

A visitor to Midtown experiences a corridor, neighborhoods and former manufacturing nodes along its rail lines that appear, in places, past their prime and weary to the eye. The Broadway commercial corridor includes many vacant buildings and lots, mixed-use buildings in various states of



Above (top to bottom): View Broadway looking northwest from the railroad overpass; view of active CSX railroad bridge that crosses over Broadway (West Shore Railroad Line); and view looking north along O'Neil Street in the vicinity of Boice's Dairy and the defunct Delaware & Ulster Railroad yard. A visitor to Midtown experiences a corridor, neighborhoods and former manufacturing nodes that appear, in certain places, past its prime and weary to the eye.

disrepair and an aesthetically unappealing visual environment. The hodgepodge of sign styles and satellite dishes mounted on the front of Broadway buildings further diminishes visual appeal.

Noticeably missing from the commercial corridor are amenities, which provide a more human scale such as bus shelters, public rest stations, open spaces, pocket parks, landscaped areas and bicycle amenities. The combination of high vacancy rates, poor visual quality of the corridor, and lack of pedestrian and bicyclist amenities, encourages drivers to speed through the corridor and discourages pedestrian and bicycle use or social interaction.

Even with these challenges, Broadway has emerged as a place within the City where newcomers to Kingston have established businesses (e.g. restaurants, groceries, personal service establishments, churches) – many tied to the changing demographics of the area. Certain industry/activity clusters have



also organically settled in the area without significant enticement (e.g. artist live-work units, education, healthcare, restaurants, specialized small scale craft industries, wholesalers, etc.). Implementing land use policies that help to facilitate continued growth in these niche industries, rather than thwarting efforts to open such businesses, is one key to revitalizing Midtown.

The significant daily traffic volumes along Broadway, coupled with significant investment in the Ulster Performing Arts Center (UPAC), Ulster County Community College satellite campus, and continued growth in existing industry/activity clusters, all hold the promise of a brighter future for Midtown built around specialized clusters.

However, streamlining the development review process, coupled with targeted *public sector investments*, are needed to provide an environment that facilitates private sector reinvestment in Midtown. A form-based code focusing on the relationship of buildings to each other, to streets, and to open space, rather than land use is also needed to reinforce a sense of place. The following strategies are intended to engage City government, civic and business leaders, and local residents in proactive measures, which can enhance the quality of life in Midtown and in so doing make the area more appealing as a place to reside, visit and conduct business.

### **Economic Opportunities for Change**

In recent years, there has been a growing pattern of small business owners taking advantage of the corridor's relatively affordable space and high traffic volumes to establish their business enterprises. However, the ability of Midtown to attract new development is currently limited by competition from nearby areas such as Uptown, the Rondout and Ulster Avenue in the Town of Ulster, which have higher income levels to support a greater variety of businesses.



**Above** (top to bottom): View of hair salon at the corner of Broadway and Cedar Street; view of north side of Broadway between Field Court and O'Neil Street; and view of QUISQUEYA Mini Market, which abuts the UPAC between Cedar Street and Henry Street. A number of recent storefront renovations have replaced transparent glass with reflective or tinted glass that obscures views into local business and detracts from the visitor experience.

Based upon this understanding, it is recommended that the City of Kingston first focus on helping existing businesses and entrepreneurs to succeed and perhaps expand, while concurrently taking measures to improve the image of Midtown (i.e. complete street improvements to support walkability; and visual and physical enhancements to enhance the environment) so that the City can begin to better market Midtown to prospective businesses and residents.



There are four industry/activity clusters in Midtown that are identified on the Midtown Action Plan Map on page 65. There is an *art and craft industry center* along Cornell Street (i.e. The Shirt Factory & Lace Factory); a *culture and entertainment center* around UPAC; a *civics, health and learning center* around City Hall and the Kingston Hospital; and a *live, work and learn center* near the proposed *Ulster County Community College satellite campus* at the Sophie Finn Elementary School on Mary's Avenue.

These are the areas within Midtown that have the greatest potential for initiating significant change since these areas already have a critical mass and cluster of synergistic activities. They also represent relatively small geographic areas where the impacts of targeted investment would be greatest. While investments should be targeted within these areas, a plan for improvements throughout Midtown should be concurrently pursued.

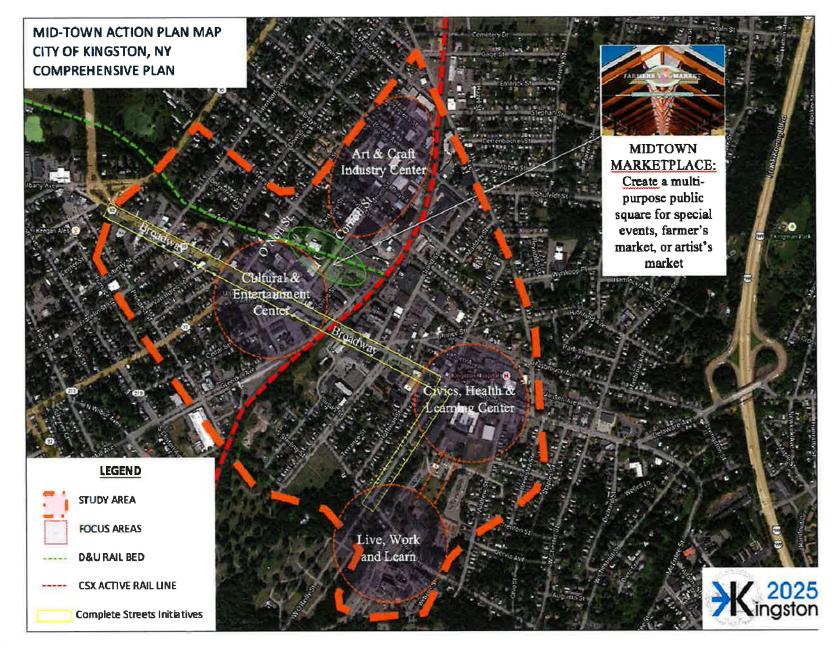
Within each of these "activity centers" there are a number of sites that are potentially suitable for either short or long-term development or redevelopment, ranging from former industrial buildings that are suitable for adaptive reuse, or greyfields that could be redeveloped with new infill buildings carefully placed to respect surrounding buildings, streets and open space.



Above (top to bottom): View of City Hall that is adjacent to the Kingston Hospital; view of the Ulster Performing Arts Center on Broadway and view of Benedictine Hospital on Mary's Avenue. The existing industry/activity clusters within Midtown should be encouraged to grow further.









## The Land Use Vision: Defining Areas to Begin the Transition

The vision for the revitalization of Midtown does not attempt to revitalize the entire Broadway Corridor with one homogeneous treatment. Rather, it seeks to enhance the existing, diverse industry/activity clusters as unique destinations within the city.

The guiding principles for this transformation are as follows:

- 1. Make streets within Midtown a comfortable place to bike, walk and use public transit through complete street initiatives (e.g. bike routes, bike racks, bus shelters, crosswalks, etc.).
- 2. Strengthen pedestrian and bicycle connections between residential neighborhoods and key activity centers.
- 3. Create public green spaces and public gathering spaces (e.g. parks, squares, rail-trails, etc.).
- Retain existing business establishments and attract residents and businesses to support a broad range of new and better uses that make the area more appealing as a place to reside, visit and conduct business.
- Create a sense of place in each activity center by encouraging a mix of compatible uses that is developed in a manner where uses are within easy walking distance of one another.
- Develop a neighborhood rehabilitation program (e.g. to improve sidewalks, streetscape, and infrastructure) for residential areas surrounding these activity centers to complement the City of Kingston Office of Community Development's residential rehabilitation program.

In order to create socially and economically vibrant activity centers within Midtown, new development and redevelopment should be directed to designated areas and should conform to a pedestrian-oriented urban form. A new form-based code is recommended to achieve this form. Zoning can also be structured to provide incentives for favored uses and activities.



**Above** (top to bottom): The Milk House by Boice's Dairy, which is an ice cream stand at the corner of O'Neil and Tremper Avenue; view of UCAT bus shelters at the former IBM Kingston plant in the Town of Ulster; and example of public rest station, which could be employed in certain activity centers to improve comfort for visitors. Bus shelters along the Broadway corridor and within activity centers would help to facilitate ridership and improve the comfort for those using public transit.



This vision for the revitalization of Midtown recognizes that public sector investments are also needed to help achieve this transformation. Complete street initiatives are needed to transform industrial streets into streets that facilitate multi-modal movements in a safe and comfortable manner. Public sector investments are needed to transform some of the greyfield sites into public green spaces where people can gather, play with their children, relax or be entertained during special events. Without such public sector investments, it will be difficult to attract new residents.

#### Art & Craft Industry Center

The anchors for this activity center include: Artist Lofts in The Shirt Factory; and The Lace Factory, which is being converted into 55 live-work units together with gallery and community space. The arts and craft industry center is envisioned as a residential, artistic and craft industry center, supported by a small amount of neighborhood retail uses and compatible light industries like those that presently are situated in this area of the City of Kingston.

Public-private partnerships will be necessary to transform this tired former industrial area into a vibrant living, arts and crafts center. The Lace Factory renovation has had a positive effect on Cornell Street (see artist rendering page 68). However, this project could have a greater impact if the City implemented a complete street initiative along Cornell Street to facilitate pedestrian movements between The Lace Factory and The Shirt Factory, for example.

This activity center is presently an area with no public green spaces and numerous greyfield sites. In other words, it is not a very appealing place to live, especially for residents with pets or children. Public-private partnerships (e.g. incentive zoning or donation of land) are needed to create public green spaces and public gathering spaces in this center. These spaces could be used for an artist market, farmer's market, special events, outdoor performances, and other social activities that help to reinforce a sense of place and community. The creation of such places would, in turn, make the area a more appealing place to live and do business, which would help to facilitate reinvestment in this activity center.

The Midtown Action Plan Map on page 65 illustrates the activity centers in Midtown along with recommended public sector investments. Priority areas for complete street initiatives include the area along Broadway, Cornell and O'Neil and W. O'Reilly Streets. A multi-purpose public square is recommended along Cornell Street. A well-



Above (top to bottom): View of Shirt Factory from the corner of Cornell St. and Smith St.; R&F Homemade Paints, which is a craft industry that was established in 1988, and view of vacant Lace Factory on Cornell Street, which is being converted by RUPCO into Artist Lofts together with an arts gallery and community space. The transformation of this area will require long-term public-private partnerships to the physical and economic environment.

designed public square could be utilized as a public park and outdoor performance space. The rail yard for the Delaware & Ulster rail line could become an attractive trailhead for a new trail along the route of the D&U. A Midtown Marketplace for artists and/or farmer's market is envisioned as a central feature between this area and the performing arts and cultural & entertainment center, which is described in more detail below.



### **Culture & Entertainment Center**

The culture & entertainment center is envisioned as the highest intensity of retail, restaurant, and cultural activities within Midtown. The anchor for this activity center is the Ulster Performing Arts Center (UPAC). For this area, it is envisioned that both sides of Broadway in the vicinity of the UPAC, would be lined with mixed-use development, emphasizing an increase in retail options on

the first floor. It is recommended the City create an incentive program to encourage restaurant and retail uses in close proximity to UPAC with outdoor seating encouraged. Those land uses that have positive synergies with UPAC (e.g. galleries, restaurants, etc.) would be permitted as-of-right under the zoning laws and those with potential negative synergies would be prohibited or only allowed by special permit.

To improve the aesthetic appeal of the business district, the Kingston Local Development Corporation (LDC) administers a *façade improvement program* with a maximum grant of \$10,000. It is important that the renovations of building façades respect the original architectural elements of historic buildings and not remove or mask such features. It is further recommended that the Kingston LDC consider expanding its façade improvement program to cover the *renovation* of building interiors in order to address code compliance



**Above**: Artist rendering of the Lace Factory on Cornell Street, which was converted by RUPCO into Artist Lofts together with an arts gallery and community space.



**Above:** view of a visually appealing "Art Deco" building, which is across street from UPAC and adjacent to vacant lot shown above. There are synergies between eating and drinking establishments and performing arts centers.

issues to make vacant spaces suitable for new business establishments. Funding through the New York Main Street program should be sought to fund such an initiative.

Along the Broadway Corridor, *complete street* enhancements must be introduced to better connect this activity center to the surrounding neighborhoods and areas throughout the city. Public transit service must be enhanced to help facilitate increases in ridership; and amenities, such as bus shelters, should be provided along the corridor to improve rider comfort. Other major corridor improvements could include the installation of a traffic roundabouts at key intersections such as Henry Street/O'Neill Street and/or Prince Street/Grand Street/Pine Grove Avenue to act as key points of interest making Midtown a destination instead of a connection. Such roundabouts can include highly landscaped areas, or monuments to add interest and character. Additionally, Broadway is a State Highway (Route 32) from Henry Street to Albany Avenue, and therefore Federal Funding may be available to increase efficiency and improve pedestrian facilities.



#### **Civics, Health and Learning Center**

The *civics, health and learning center* is envisioned as an activity center consisting of governmental, educational and healthcare land uses, surrounded by residential neighborhoods and supported by a small amount of retail and personal service establishments to meet the needs of residents and employees. Professional and medical office uses should continue to be encouraged in this area, including the use of first floor storefronts for such uses.

Existing anchors in this area include, but are not limited to Kingston City Hall, Kingston Hospital, Kingston High School, Broadway Medical Center Building, YMCA and the Andy Murphy Neighborhood Center. These institutions are not only major civic, educational, medical and recreational centers; but they are also major employers for residents in the City and the surrounding region. Their employees support local restaurants and service establishments. It is an explicit policy of the City to support the ongoing viability of at least one, but preferably both existing hospitals, which are critical to the health and safety of City residents.

It is thus important to create a physical environment that encourages workers to venture out during their breaks to frequent business Broadway and walk along establishments. The attractiveness of this area could be improved with some public sector investments. For example, the creation of pocket parks could provide residents and workers with green space where they could enjoy a brief respite during their lunch hour. Amenities for bicyclists: such as bike racks, designated bike lanes, or bike trails would help to make this area of the City more appealing for employees, employers and students.

The City should also ensure that its zoning laws explicitly allow such uses and review its development review procedures to ensure there are no inherent obstacles to opening like businesses in this activity center.

The City has shown its support for this activity center by investing in the restoration of City Hall and maintaining a variety of city facilities in this area of the City. It is important that the City coordinate with the Kingston City School District to ensure its high school remains at its present location. The School District has recently



Above (top to bottom): View of Broadway Medical Center building on Broadway; Kingston Hospital monument sign as seen from Kingston City Hall, and view of Kingston High School. The City must play an active role in retaining these institutions within the City. These institutions are not only major activity centers, but they are also major employers that are critical to the long-term financial health of the City.

committed to significant facilities at the high school over the next several years. Not only is the school an important center of activity, but it is also a major employer that supports local business establishments. The City and School District must work together to understand and provide for the needs of the School District.



### The Live, Work and Learn Center (Kingston Center at SUNY Ulster at the Sophie Finn Elementary School)

The *live, work and learn center* is envisioned as an activity center with a concentration of health care and educational facilities that is surrounded by residential areas, supported by a small amount of retail to meet the needs of residents, employees and students. Anchors within this activity center include, but are not limited to, the Sophie Finn Elementary School and Benedictine Hospital both of which are situated on Mary's Avenue.

The Ulster County Legislature approved the purchase of the Sophie Finn Elementary School and adjoining six acres of land at 94 Mary's Avenue in Midtown Kingston. The building is slated to become a satellite campus of Ulster County Community College to be known as Kingston Center of SUNY Ulster (KCSU). The college has already begun classes at the former Sophie Finn Elementary School.

The purchase and proposed use is part of the County Executive's Shared Taxpayer Relief through Innovative Visions in Education (STRIVE) project intended to create an educational corridor in Kingston. Ulster County Community College (UCCC) will be offering college classes in the building and it is also envisioned that courses would also be offered to serve the needs of Benedictine Hospital and the Kingston Hospital, which are in close proximity.

The County's plans to create an educational corridor in Kingston could have a positive impact on the community. However, these impacts would be even greater with supporting public sector investments in the form of



Above (top to bottom): View of Sohpie Finn Elementary School entrance and view of Benedictine Hospital. The County's plans to create an educational corridor in Kingston which will have a positive impact on the community. However, these impacts would be even greater with supporting public sector investments in the form of complete street enhancements along W. O'Reilly St. and Mary's Ave. to link the school to Broadway.

complete street enhancements provided along W. O'Reilly St. and Mary's Avenue to link the school to Broadway. Enhanced pedestrian connections between the Kingston High School and the UCCC Satellite Campus should also be advanced, as many high school students would be eligible to take college level courses.



The Office of Community Development's *residential rehabilitation program* addresses deficiencies in existing housing stock. This program could be expanded to provide housing for students as the County's plans for the UCCC Satellite Campus are advanced.



**Above** (top to bottom): Example of a farmer's market pavilion that could be established on a portion of a new public square along Cornell Street or on the Kings Inn site; illustration of multi-purpose rail trail along rail bed in Minneapolis MN that is comparable to Delaware & Ulster rail bed; and photo of bike shop at trail head of the above referenced rail trail.

A concerted effort by the City and County, coupled with public-private partnerships, could transform Midtown from bleak to chic. Above (top to bottom): View of Delaware & Ulster rail yard as seen from across Cornell Street; view of existing overgrown D&U rail line as seen looking from O'Neil Street toward Cornell Street, and view of one of the many greyfield sites within Midtown that contribute to the bleak and tired landscape. The transformation of Midtown will require a form-based code to reinforce a sense of place; public sector investments in complete street initiatives and public parks, and publicprivate partnerships.



Dormitory housing in support of the UCCC Satellite Campus would help to support local businesses as students would frequent these establishments when living in the community. Graduating students would strengthen the City's workforce making the City more attractive to new business.

### **Multi-modal Transportation Improvement Strategies**

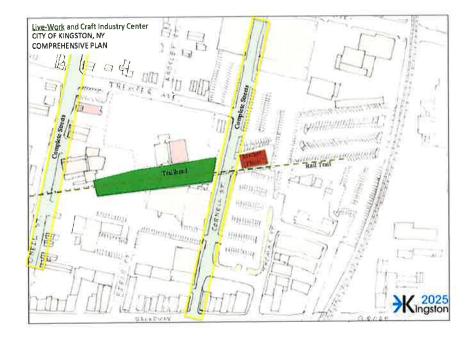
Many of the side streets in Midtown are very wide since they were developed to accommodate manufacturing industries and heavy truck turning movements. These wide streets are not very conducive to facilitating safe pedestrian and bicycle movements, which are necessary to create a vibrant mixed-use activity center. However, these wide streets are also capable of accommodating multi-modal facilities to serve all users of these streets (i.e. bicyclist, pedestrians, public transit and drivers).

The City should work with the County to develop "Complete Street" plans for Broadway, O'Neil, Cornell and W. O'Reilly Streets, as its first priority for such improvements.

### **Environmental Enhancement & Greening Space Strategies**

There is a need for public green spaces throughout the Midtown area. The City can help to achieve public open space improvements by:

- Converting city-owned vacant lots into pocket parks.
- Creating a vegetated pedestrian and bicycle route along the Delaware & Ulster rail line.
- Coordinating with Ulster County to relocate the D&U rail yard outside the City limits so the yard could then be converted into a public square or green, and serve as the trailhead to a rail trail.
- Integrating smaller green spaces into the design of development projects through incentive zoning.
- Adding green space along public streets.





### **Neighborhood and Housing Rehabilitation Strategies**

Maintaining the integrity of Kingston's neighborhoods and the quality of its housing stock is an important goal for the City. The various neighborhoods have their own unique identity that reflects their history, geography and sense of pride of its residents.

Strong neighborhoods are the cornerstone of a healthy and vibrant community. The City of Kingston should support and enhance its neighborhoods through new infill housing units that complement existing homes, the rehabilitation/preservation of any deteriorating housing stock, strict enforcement of its building and zoning codes and sidewalk/streetscape improvements. The latter will greatly enhance pedestrian circulation from residential areas to the activity centers making the community a better place in which to live.

It is also recommended that the City amends its existing zoning laws to better regulate the conversion of singlefamily homes to multi-family units. The conversion of single-family homes should be limited to a certain number of dwelling units, based upon the size of the home and size of the lot on which the home is situated. When too many units are crammed into a smaller building, issues related to overcrowding, and insufficient room to park vehicles offstreet become apparent and detract from the neighborhood.

### **Realizing Midtown Revitalization**

The revitalization strategies and recommended public improvements contained herein are intended to guide the transition of Midtown from a vision to implementation. Realizing the vision for revitalizing Midtown's activity centers and surrounding neighborhoods will be a longterm, multi-step process, requiring long-term commitment from the City, County, and State governments, private and not-for profit sectors, business community and local residents, and other stakeholders.



**Above** (top to bottom): View of middle-class neighborhood along O'Neil Street looking north from the corner of O'Neil and Tremper Avenue; a concerted effort by the City's Office of Community Development perhaps with the support of RUPCO should be considered to facilitate a *neighborhood rehabilitation program* in support of existing housing. A rehabilitation program is also needed to support reinvestment in the activity centers.

However, each step can demonstrate visible change and improvement in the quality of life for residents, as well as employees, business owners and visitors to Midtown. Each improvement, will, in turn, make Midtown more attractive to prospective residents and investors.



# Goal 8: Promote a new planned commercial node in Midtown centered around Education, the Arts, Entertainment and Ethnic Diversity;

# Objective 8.1: Establish an outdoor venue/park and program several arts-related programs or events per year;

Strategy 8.1.1: Create incentives for public spaces. Through incentive zoning, encourage future redevelopment to provide new public spaces, perhaps with density, height and coverage bonuses along the Broadway Corridor. Such spaces along Broadway could provide opportunity for public assembly, performances as well as activate the street.

Strategy 8.1.2: Acquire vacant lots and blighted properties for public spaces and urban agriculture. The City could acquire through purchase, blighted properties and vacant lots in order to provide new public spaces either solely or as part of a larger public/private redevelopment project. These public spaces could be used for traditional pocket parks or urban agriculture and community gardens as appropriate. More than 800 acres of land in Kingston are classified as vacant, including 38 acres owned by the City of Kingston. While every effort should be made to promote investment in blighted properties, those properties that are beyond saving and that tend to be located in the most atneed areas of the City should be considered for incorporation into the network of community gardens.

Strategy 8.1.3: Consider the development of a new City park. Although much of the City is served well by the several existing public parks in the City, there is sentiment that the growing Latino community is not well served. Consideration should be given to the construction of a soccer field somewhere in the vicinity of Midtown given the strong cultural preference in the area indicated during public

The New York Open Space Plan explicitly calls for greater support of urban agriculture. Based on this, the Office of Parks, Recreation and Historic Preservation has provided funding for New York City urban agriculture initiatives. The plan specifically recommends providing funding support for farming opportunities in low-income areas, on vacant public and private land, on "underutilized" parkland for farming educational purposes, for and brownfield areas, and for assisting in the remediation of toxic sites of potential community gardens and farms. The plan emphasizes that "This is especially important in cases where municipal park agencies have limited resources and community-based notfor-profits lack the funding match requirement yet have the labor resources to maintain successful permanent community garden sites.

outreach. Additionally, the Recreation Master Plan indicates the need for athletic fields in and around Midtown, although the space challenges are clear and the Plan proposes accommodating such demand through contract use of private parks at Kingston Babe Ruth Park or Metropolitan Field, optimizing field space at the High School, lighting Loughran Park or adding a field to Kingston Point Park or Dietz Stadium. However, the guiding principles of this plan clearly support providing recreation near the populations demanding them, and opportunities to provide a quality soccer field IN Midtown should be explored, including an indoor recreational use of an obsolete warehouse as described hereafter. Beyond athletic fields, one or two pocket parks (as also recommended by the Recreational Master Plan) would provide potential playground facilities near to existing population density and could also provide opportunities for dual use as community gardens.



Strategy 8.1.4: Consider demand and suitability of obsolete warehouses for conversion to an indoor recreational use. One option may be an indoor athletic field as was done with the former Newburgh Armory now the Newburgh Unity Center which houses an artificial multipurpose turf field in the former drill hall. Another possibility may be an indoor ice skating rink. Currently the closest rinks are located in Montgomery and Saugerties. An additional facility in Kingston may support local youth and school hockey programs and double as a cooling facility for the elderly and other at-risk groups during heat waves.



**Above** (top to bottom): The Newburgh Armory is an example of adaptive reuse of a defunct facility for the purpose of community recreation and provision of community services. Photo: Mid-Hudson News.

Generic Environmental Impact Discussion: Converting obsolete

buildings and vacant parcels for open space and community garden uses is not likely to result in significant adverse environmental impacts. Any proposal to reuse brownfields in this manner would require environmental testing to insure public safety. The policies intended to promote the establishment of additional public spaces and programming of events is likely to draw people to the Midtown Area as well as allow local residents with a catalog of recreation within walking distance. While it may increase vehicular traffic to the area, much of this traffic will be traffic that would otherwise pass through the area without a recreational destination(s) - for example Uptown residents seeking recreation in the Rondout or Rondout residents seeking recreation in Uptown. Additionally, the increase in vehicular traffic will at least be somewhat mitigated by the ability of local residents to enjoy a park or public assembly space without having to travel by vehicle. The acquisition of blighted properties, or the programming of new public spaces will require the expenditure of public funds, which could result in adverse fiscal impacts. It is envisioned that the additional public cost would be warranted given the relative lack of recreation in the densest part of the City.

### Objective 8.2: Reduce crime in Midtown Census Tracts to within existing City-wide averages;

**Strategy 8.2.1: Relocate the Police Headquarters or a substation to Midtown.** Increasing 24 hour police presence would have a beneficial impact on the Midtown neighborhood, the area of the City that generates the highest demand for Police Services. (See also: Mayor Gallo's BEAT Initiative)

Strategy 8.2.2: Incorporate basic "safe streets" design criteria for new or amended site plan applications within Midtown. Such design criteria should include standards promoting the lighting of the sidewalk from internal building spaces, elimination of open alleys or deep recesses along pedestrian rights of way, the elimination of opaque fencing, elimination of blank building façades, banning papering or painting of vacant spaces (seen as places where people may be "lurking"), eliminating safety gates and barbed wire, incorporation of stoops and balconies for façades facing the public right of way, and the adequate lighting of pedestrian ways.

Generic Environmental Impact Discussion: The relocation of Police Headquarters to Midtown would require a sitespecific SEQR review. The policies of increasing the safety and perception of safety in Midtown is anticipated to result in positive economic impacts and increased patronage of area businesses.



## Objective 8.3: Improve the appearance of the Midtown Area;

Strategy 8.3.1: Encourage interesting private signage. Midtown is not as homogenous as other neighborhoods within the City. While Uptown and the Rondout have aesthetic character that is rooted in the local historic architecture, Midtown is much more eclectic by comparison and includes a number of interesting and different "landmark" examples of signage that enhance the visual interest of the area. Examples of this includes an art deco chrome façade, life-size Elvis and Marilyn Monroe statuary atop a local pub, and a large mural of a hot dog plastering the side of a building. While out of



**Above**: Broadway Joe's with its life-size Elvis and Marilyn Monroe statuary atop of the establishment roof adds a unique character to Broadway.

the ordinary, and probably not strictly conforming to sign regulations, these visually interesting landmarks provide interest and should be further encouraged. As a center of arts, some flexibility should be considered to allow the opportunity for such interesting projects as murals, statuary, oversized or unique Americana signage, and unique architecture to proceed without extensive zoning impediment in Midtown only.

Strategy 8.3.2: Administer façade improvement program through Community Development Agency (CDA) or Local Development Corporation. The CDA should consider administering a façade improvement program emphasizing technical assistance, focusing on low-cost interventions such as awnings, paint and new signage. These should be especially promoted in connection with any change of tenancy. Such façade improvements could be funded through the Main Street Program and/or the Urban Cultural Parks program.

Generic Environmental Impact Discussion: Programs that have the goal of improving the visual appearance of the Broadway corridor will also improve the social and economic vitality of this mixed-use business area. The renovation of buildings would be required to comply with the Uniform Building Code criteria and such improvements will help to address such issues as Lead-based paint removal, building safety and other code compliance issues, that may exist, as improvements are made. The proposed policies here of encouraging interesting signage and promoting façade improvements through grants is not anticipated to result in significant adverse environmental impacts.

Strategy 8.3.3: Consider adopting form-based codes and aesthetic requirements for homogenous areas of the Midtown. For certain neighborhoods with homogenous character and a uniform existing design, the City may wish to develop a basic building form and basic aesthetic guidelines along with a series of permitted uses for each story of the building.

The City could then allow any conforming application, for a new structure to be approved with no approval other than a Building Permit or Certificate of Use, so long as the use is a permitted district use. Development should remain subject to special design guidelines to maintain their historic urban character and any form-based codes should not undermine the intent and authority of the Kingston Heritage Area Commission.

## Objective 8.4: Decrease vacancy rates and non-commercial use of Broadway storefronts to below 5%;

**Strategy 8.4.1: Consider adopting form-based Overlay District.** For the Broadway corridor, the City may wish to analyze basic building forms and determine desired basic aesthetic requirements. The City could then establish a form-based district that would regulate the basic form, size and appearance of buildings, as well as the uses that can occupy ground-story street frontages, and upper stories of the building. This would allow any conforming application, whether for a new structure or re-occupancy or renovation of an existing structure to be approved with little or no review other than a Building Permit or Certificate of Use, so long as it conforms with the established building forms. Any construction

outside of the basic building form, could also proceed under existing Planning Board processes and zoning.

Strategy 8.4.2: Consider reducing the linear footage of commercial frontage on Broadway. Currently the frontage of Broadway is primarily non-residential from Albany Avenue through to Delaware Avenue. This volume of commercial space along Broadway is not sustainable as evidenced by the number of vacancies along this corridor. The City should consider allowing residential multifamily development, especially in the vicinity of Albany Avenue and Delaware Avenue as a means of reducing the total square footage of retail space along Broadway and making *"First we shape our buildings; and afterwards our buildings shape us."* 

- Winston Churchill Historic Note: Stated while addressing the nation with regard to the re-building of the 'Houses of Commons' after its destruction during the Second World War.

remaining commercial space more compact and sustainable. Other uses that could be encouraged in these areas would be public uses, such as farmers markets, bus terminals, government buildings, parks, community gardens and public gathering spaces.

Strategy 8.4.3: Streamline Broadway Overlay District design standards. The existing design standards for the Broadway Overlay District provide a good basis for insuring compatibility of design. However, Broadway is a more visually eclectic environment than other areas of the City, and strict conformance should not be required, where an applicant proposes a visually interesting and aesthetically pleasing high-quality design. The Heritage Area Commission should be engaged to update Broadway Design Guidelines to provide more flexibility, while ensure preservation of important architectural and character features. Generic Environmental Impact Discussion: The strategies and policies herein would not result in significant physical changes and adverse environmental impacts are not anticipated as a result. Design standards and form based zoning would streamline the development review process while ensuring desired building form and aesthetics. Reducing commercial square footage in favor of additional residential especially along the northern reach of Broadway will transform Midtown from a continuous commercial corridor. This will likely take some time as existing non-residential uses will be permitted to remain. Ultimately, this will have the effect of reducing turning movements along Broadway in the vicinity of the future roundabout at Interstate 587/Albany Avenue/Broadway. Also, the value of remaining commercial spaces and the demand therefore should improve as the supply is diminished and the area population is increased, especially if recommendations for improvements to area walkability are implemented concurrently.

## Objective 8.5: Attract several new significant gallery and/or museum uses within comfortable walking distance of UPAC;

Generic Environmental Impact Discussion: No environmental impacts are anticipated as a result of this recommendation.



#### **Objective 8.6:** Promote additional housing for artists and craftsman;

Strategy 8.6.1: Adjust regulations for artist lofts and expand them to include live-work lofts as well. Current regulations governing artist lofts are unnecessarily onerous. For example one provision states that there will only be up to 500 square feet of residential floor area per loft and another states that no more than one person per 300 square feet of residential area may occupy the loft. Therefore, by extension all lofts are limited to one person. Provisions governing separate sign regulations for lofts versus other commercial establishments are unnecessary as is a provision requiring a "three-fixture sink." These provisions should be reviewed and unnecessary restrictions eliminated to encourage these types of uses. Further, consideration should be given to eliminate the expiration of these permits, as these types of uses are really not different than a standard mixed-use building that are desirable through large areas of the City. Current zoning limits the use to production of art, which along with Artist Loft is not a defined term. The use should be expanded to Live-Work spaces to allow for the production of retail goods by craftsman, primarily for sale on premises. Such an expansion will expand the use to individuals that may not fall into the normal definition of "artists" such as jewelry makers, woodworkers, framers, furniture makers, upholsterers, antique restorers as well as office spaces for professionals such as architects, engineers, lawyers, accountants, and IT professionals. It is also noted that while artist lofts are currently defined and regulated, they are not explicitly mentioned in any of the City's district regulations. Artist lofts could be limited to Midtown (at least in the short term) to support economic development objectives in this key area.

Generic Environmental Impact Discussion: The Midtown area has successfully demonstrated demand for artist-loft type housing. To the extent that regulations reflect this demand, development projects may be attracted. These The policy of attracting and accommodating development projects will require site-specific SEQR review. additional residential/commercial space within a mixed-use core area is a sustainable development policy that should result in reduced energy consumption, infrastructure costs, greenhouse gas emissions and improved public health as compared with a sprawling development pattern.

### Objective 8.7: Establish the area as a destination for multicultural food and dining providing outlets for fresh, natural and prepared food and produce, as well as restaurants offering a variety of cuisines and alternative healthy fast food options;

Strategy 8.7.1: Promote outdoor dining. Outdoor dining is currently permitted in Kingston. This practice should be promoted since sidewalk cafés contribute to a district's sense of place and provide an additional social draw. Furthermore, any type of additional outdoor nighttime activity increases safety. In reference to the front yard setback standards, an application for a restaurant with an outdoor café is a case in which allowance of an increased setback is appropriate. In addition, the City and its residents should support events that focus on outdoor dining (e.g., an outdoor tasting; progressive dinner: where diners go to a different restaurant for each course.) Incentives should be explored to promote outdoor dining, from allowing outdoor dining within the City right-of-way, to decreased parking requirements, to consideration of decreased property taxes or inspection fees.



Strategy 8.7.2: Encourage or construct a regional farmer's market. A year round shelter from which area farmers and/or local gardeners could sell fresh produce would be a welcome addition to the Midtown area, much of which is considered a "food desert" according to Cornell Cooperative Extension of Ulster County. A large scale "terminal market" available to regional farmers, and with basic facilities including rest facilities, heat and water, could become an outlet serving the region's restaurants and small groceries. Additionally, secondary retail facilities could be made available in adjoining spaces for specialty goods often sought for in local farmers markets, such as ornamental plants, local artisan goods, and prepared foods.

Strategy 8.7.3: Consider partnering with an established not-for-profit, to fund, construct and operate a community kitchen. With the intent of encouraging community gardens and local food production, the City may wish to consider developing a community kitchen that residents can use to clean, prepare, cook, and package produce and agricultural products. In addition to being a resource for local urban agriculture, such a kitchen could serve additional purposes of providing nutritional and culinary training to residents as well as provide food to local food banks and food programs.

Generic Environmental Impact Discussion: These policies are intended to result in increased social equity and public health by providing nutritious foods to lower income areas. The strategies listed encourage development of a farmer's market and community kitchen and therefore will require site-specific SEQR review. The strategy of encouraging outdoor dining, is intended to enhance the value of public streets as places, enliven the neighborhood and make the area more welcoming to pedestrians. It is anticipated to result in positive economic benefits to the City and no adverse environmental impacts are anticipated as a result of these policies.

## Objective 8.8: Focus any future investment in new government and educational facilities within Midtown to the extent practical, but not in prime commercial frontage;

Strategy 8.8.1: Focus future governmental and educational facilities along side streets or blocks behind Broadway. Where governmental uses must be located directly on Broadway, public plazas should be provided in front of the buildings so as to continue the visual and pedestrian interest of Broadway.

**Strategy 8.8.2: Leverage the new SUNY satellite Campus.** A satellite campus offering evening classes could help to activate the area during evening hours, and would also attract more consumers to the area during the day.

Generic Environmental Impact Discussion: These policies are intended to bring population to Midtown, but to reserve prime ground floor space along Broadway for commercial use. This policy is not anticipated to result in adverse environmental impacts, but is anticipated to result in positive economic impacts from bringing consumers to Midtown and positive social impacts by providing secondary education opportunities in close proximity to lower income neighborhoods.

## Objective 8.9: Maintain residential affordability and owner-occupancy of Midtown neighborhoods to ensure that Midtown remains livable for existing residents;

**Strategy 8.9.1:** Acknowledge and regulate the traditional mixed uses along Broadway. The C-2 and C-3 zoning districts which generally comprise the traditional urban mixed-use areas of Midtown (and Uptown) do not permit apartments in upper stories of commercial buildings. Yet that is clearly the existing environment. Residential may have at some point been removed from the C-2 and C-3 districts with the hope that eventually these uses would transition out in favor of office and other uses. However the likelihood of this happening is remote. Rather than ignore the principal development pattern of the central spine of the City, mixed-use residential buildings should be permitted, but with clear density and minimum floor area standards for residential uses.

Generic Environmental Impact Discussion: Acknowledging and permitting the upper-story apartments that provide much of the City's affordable rental housing should help to improve the sanitary condition of existing housing by lowering the regulatory requirements for improving existing housing stock. No adverse environmental impacts are anticipated from making the City's land use regulations more compatible with the existing built environment.



THIS PAGE INTENTIONALLY LEFT BLANK



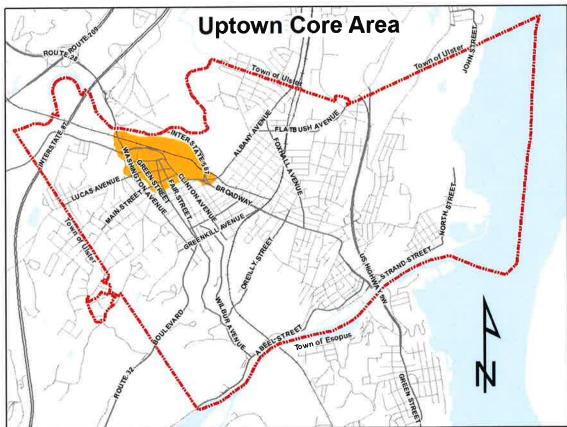
# Plan: Uptown Core Area

Wall Street in Uptown Kingston was identified in 2013 as one of "America's 50 Great Streets" by the American Planning Association. It is an honor bestowed upon a place that exhibits authentic characteristics that have evolved from years of thoughtful and deliberate planning by residents, community leaders and planners. This honor says much about the investments already made in the protection, stabilization and enhancement of this great neighborhood. The practices that have led to the current quality of community should be built upon, made efficient and enhanced where appropriate, but the underlying



**Above**. Corner of Wall Street and North Front Street in Uptown Kingston, NY.

regulations should be maintained. Areas of Uptown should look to Wall Street for inspiration and connectivity, but should not replicate the environment wholesale. Doing so would not be authentic and would dilute the uniqueness of this great place. Instead, other areas should look to develop upon their own unique characters in a way that makes other blocks in Uptown their own great places.





Goal 9: Encourage continued and vibrant mixed-use land use patterns in Uptown centered around area historic resources and County offices;

### Objective 9.1: Work to attract additional patronage to the Uptown Business district.

Strategy 9.1.1: Create a centrally located plaza for small concerts and events somewhere near the Stockade District. The City should look at opportunities to develop a small public park or plaza to support public assembly as well as small concerts. Academy Green Park and Forsyth Park provide opportunity already, however, there is not a direct interplay between those existing Parks and the majority of Uptown businesses along Wall Street, North Front Street and at Kingston Plaza. A public space in comfortable walking proximity to Wall Street and the State Senate House Historic Site would better drive patronage of Uptown as TR Gallo Park attracts patronage of the Rondout Business District. Possible locations include in front or alongside the County Offices, at the Old Dutch Church, or at the Senate House Historic Site.

Generic Environmental Impact Discussion: The policy to seek a public assembly space for events within Uptown is not anticipated to result in adverse impacts. Site-specific SEQR review will be required to ensure that parking resources are adequate and that the space will not result in unsafe traffic conditions.

## **Objective 9.2: Promote multi-modal transit options, and better pedestrian/vehicle** circulation;

**Strategy 9.2.1:** Work with County to Construct Bus Terminal/Transit Hub. The County has recommended that this terminal be constructed in Uptown adjacent to County Offices. (See Also - UCTC Intermodal Facility Site Location document). However, the City should petition the County to consider relocating this hub to Midtown, perhaps in the vicinity of the confluence of several former rail lines, that have the potential to become rail trails near the corner of Cornell Street and Broadway, where there is already substantial public parking available. Alternatively, this hub should be located Uptown at one of the several sites investigated.

Strategy 9.2.2: Promote on-street bike lanes in Uptown. The already narrow streets throughout Uptown, make it difficult to construct off-road bicycle facilities, and sidewalks should be reserved for pedestrians. The City should construct on-street painted bicycle lanes throughout the Uptown as well as bicycle racks at all public facilities.

Strategy 9.2.3: Prohibit on-street deliveries from 8 AM until after 9 PM. Given the narrow width of Uptown streets, daytime deliveries pose a significant impediment to traffic and patronage of the area.

Generic Environmental Impact Discussion: These policies are



Above. Illustrative example of on-street bike lane, which could be considered for Uptown.

consistent with the policies of the Transportation and Mobility sections of the plan, which seeks to encourage expanded mass transit usage, promote complete streets, improve public safety and reduce congestion. No adverse impacts are anticipated as a result of these policies. The construction of a bus terminal/transit hub will require site-specific SEQR review.



#### **Objective 9.3:** Promote increased availability of parking;

**Strategy 9.3.1: Maintain meters and time limits for on-street parking in the Uptown area.** Consider systems, which have variable rates based on location and demand as well as alternate payment methods to accommodate users most efficiently.

Strategy 9.3.2: Incentivize cross easements between adjacent non-residential and mixed-use lots. By incentivizing cross easements, the City can potentially create more efficient parking in rear yards that could serve the employees of commercial uses during the day, with some capacity to also serve residential in the evenings.

**Strategy 9.3.3: Improve directional signage to public parking lots.** Public parking lots should be easy to find, and preferably free. A portion of parking can be reserved for employees of local businesses, and a permit sticker could be issued on an annual or bi-annual basis to identify employee's vehicles. (See Also: UCTC - Uptown Stockade Area Transportation Plan)

**Strategy 9.3.4:** Promote smarter and more attractive public and private parking lot design. Such design should incorporate sustainable green infrastructure such as bio swales, rain gardens, and tree planting islands that are not curbed and are designed to receive stormwater. For areas of lower traffic the use of porous pavement, grasscrete, or paving stone should be considered as an alternative to asphalt.

Generic Environmental Impact Discussion: These policies are intended to improve the efficiency of parking resources and to incorporate more environmentally sensitive stormwater management approaches. These policies are not anticipated to result in adverse environmental impacts and should improve impacts related to stormwater runoff and traffic congestion.

## Objective 9.4: Support and encourage specialized retail and service uses to build on the existing quaint retail environment;

**Strategy 9.4.1:** Actively encourage entrepreneurship. While Midtown comprises a higher economic development need, Uptown has more of a successful critical mass of unique and interesting businesses that draws patronage to the area. The City should consider leveraging the success of the retail environment in Uptown by establishing one or two business incubators through the City Community Development Agency or the County Industrial Development Agency. These incubators could offer low-rent spaces for limited pre-arranged terms to help new businesses get up and running and establish local patronage. After the pre-arranged term (usually two years) the business would have to relocate to another space, presumably in the City of Kingston.

This type of an incubator can give preference to unique and interesting retail, service and restaurant ideas that would mesh well with the historic character of Uptown, the arts, education and ethnic character of Midtown and the tourist and water-enhanced nature of the Rondout. After the two year incubation period, the new business could be "placed" with participating properties in any of the three commercial neighborhoods in the city.

In addition to providing affordable leases on limited terms, the CDA could hire a staff person to chair the program that could provide training, seek funding and administer grants or arrange for low-cost financing on behalf of city businesses.



**Strategy 9.4.2:** Seek to attract regional sporting events to Dietz Stadium. The City should attempt to attract sporting events of regional significance including State High School Tournaments for football, soccer, field hockey and track and field. If a significant number of sporting events could be attracted, this may support one or more sport specialty stores in the area.

Generic Environmental Impact Discussion: The policy of providing an incubator and promoting added use of Dietz stadium is likely to draw additional patronage to Uptown. To the extent that significant sporting events are held at Dietz Stadium, traffic and daytime population in the area may increase. Dietz Stadium has good regional traffic access via Washington Avenue, which leads directly to the NYS Thruway. Additionally, area businesses provide services such as dining and lodging for the families of athletes, within comfortable walking distance reducing the need for additional vehicle trips. Generally the benefits of drawing patronage to the mixed use Uptown Kingston area has advantages of serving the regional population in a more sprawling development pattern. Benefits of economic development generally outweigh potential impacts related to increase population and traffic.

#### Objective 9.5: Insure that public investment respects the historic character of this area;

**Strategy 9.5.1: Develop directional signage unique to Uptown.** Street signage, directional signs, lighting, and street furniture should all be unique to the Uptown area and reflect the history of the area.

**Strategy 9.5.2:** Encourage the County to rehabilitate historic structures to fulfill space needs whenever possible. Additionally, as existing buildings are improved or renovated, they should be made to respect the pedestrian realm to the extent possible. For example the existing six-story County office building is significantly monolithic in appearance from the street. It is imposing and dwarfs pedestrians on the street. By projecting the first three stories instead of recessing the first two stories, the building could be made to seem less imposing from the street. If designed properly, this extension could also add visual interest to the streetscape.

Strategy 9.5.3: Promote uniform streetscape improvements throughout Uptown. Taller mast-arm streetlights ("cobra lights") should be replaced with pedestrian-scaled lights for the sake of consistency within the Stockade District, unless they are historically significant in their current locations. The unique character of the Stockade District is magnified at night when modern details and distractions are difficult to see in the darkness. This character could be exploited and the setting made even more dramatic than it already is by installing authentic gas lamps at appropriate locations near the districts oldest buildings. This would help to magnify the feeling, already present at night, of having stepped back in time.



**Above.** Illustrative example of uniform streetscape improvements that could be considered for Uptown.

Source: Vermont Transportation Fund

Remove smaller underperforming street trees and

undersized planters and enlarge planters by a foot on the three sides away from the buildings to provide room for root growth and expansion.

Provide sidewalk extensions at corners and/or mid-block locations to provide added sidewalk space for trees, outdoor dining, and benches. This may require elimination of some on-street parking spaces. It is vital that any new sidewalk be constructed of bluestone as appropriate to match surrounding surfaces.



Provide kiosks with neighborhood maps and business listing at several locations throughout Uptown.

Generic Environmental Impact Discussion: The policies proposed herein are intended to insure that public investment in Uptown is compatible with the historic character of the area and promotes historic preservation to the greatest practical extent. No adverse impacts are anticipated as a result of these policies.

## Objective 9.6: Improve the connections physically and in character between Kingston Plaza and Uptown;

**Strategy 9.6.1: Consider terminating Schwenk Drive at Fair Street.** Doing so would allow uninterrupted pedestrian access from Uptown, and no lots are served via Schwenk Drive east of Fair Street. Benefits to pedestrian flow would have to be weighed against potential increase to vehicular traffic congestion, if any. The abandonment of this right of way would have a few added benefits. First the former roadbed could be utilized to provide additional public assembly space very close to the business district and Senate House Historic Site. A portion of the roadbed could be left for an off-road cyclist connection. Clinton Avenue could be made one way northbound north of John Street resulting in decreased pass-through traffic in the vicinity of the Senate House Historic Site. With the elimination of this cut through, more pass-by traffic would be generated on Wall Street and North Front Street potentially increasing the value of this area for retail, restaurant and commercial. Ultimately the traffic implications of this strategy will require further investigation prior to possible implementation.

Strategy 9.6.2: Allow for new mixed-use commercial to extend down the Fair Street (former Parking Garage site) and/or Westbrook Lane. These streets connect Uptown to Kingston Plaza, but are generally in character with neither. The west side of Fair Street north of North Front Street and the southeast side of Westbrook Lane are a large open surface parking field and a large semi-vacant office building with drop curbs and excessive parking. Consideration should be given to allowing traditional mixed-use row buildings along both of these frontages. To the extent necessary, along Fair Street, these buildings could be constructed over the existing parking field due to the grade change.



**Above**. Photo of new mixed use building at Mashpee Commons a mixed-use retail shopping center in Mashpee, MA. Source: Planit Main Street

**Strategy 9.6.3:** Allow residential or expanded commercial use of Kingston Plaza. Kingston Plaza is over parked. Parking utilization is a fraction of supply. The City should consider allowing additional use of excess parking for townhouse or multifamily residential or additional commercial use that is not desired elsewhere in the City, such as pad sites to accommodate large retail. While the City should not encourage large-scale retail elsewhere in the City, the Kingston Plaza is an alternative to the Route 9W corridor in Ulster that could generate tax revenues for the City while not endangering the character of existing City commercial areas.

**Strategy 9.6.4: Provide a trail along the Esopus Creek.** The course of the Esopus Creek meanders, just a quarter mile from Uptown and is an untapped resource for attracting additional visitors to the area. The City should explore seeking funding for acquisition of easements along the stream and construction of a stabilized dirt trail for walkers, joggers, fisherman, mountain bicyclists and non-motorized boaters such as kayakers and canoeists. A good portion of the Esopus Creek's banks



within the City travel along the rear of the Kingston Plaza, so the City may be able to achieve acquisition of easement rights to a significant portion by simply negotiating with the owner of this large property. (See also: UCTC Non-Motorized Transportation Plan)

Generic Environmental Impact Discussion: The construction of a path along the Esopus Creek will demand consideration of site-specific impacts at the time of design. However, as a policy, the enhancement of public cycling and pedestrian facilities is not likely to result in environmental impacts and is likely to result in significant benefits to public health, safety, air quality, noise, all as a result of decreased automobile reliance. The possible abandonment of Schwenk Drive for vehicular traffic will likely have broad traffic implications that will require further SEQR review prior to implementation. Allowing additional residential use along Fair Street, Westbrook Land and in Kingston Plaza itself is likely to add population to the existing Uptown mixed-use neighborhood. Concentrating future density in proximity to the existing mixed use node is significantly less impactful to the environment than accommodating future density in remote undeveloped areas in a sprawling development pattern.

## **Objective 9.7:** Promote traditional mixed-use development at densities consistent with the existing built environment;

**Strategy 9.7.1: Require active uses on the ground floor (including restaurants and realtors).** The pedestrian experience is enhanced by uses that include display windows and bring customers to the area. Requiring these types of uses, as opposed to office or residential uses, helps enliven mixed-use areas. Those uses that promote minimal street-level activity should be limited to upper floors. A coordinated effort or campaign to decorate windows either with interesting seasonal product displays, or with decorations painted directly on windows can add to the appeal of Uptown and draw residents and visitors. These type of displays can be coordinated with school art classes or children's service clubs like scouts and 4-H. As opposed to Midtown, which struggles to appear safe from crime, Uptown should look to window painting of vacant storefronts to continue the visual interest of the street.

Strategy 9.7.2: Provide more concrete design standards for development in the Stockade Area. The Historic Landmarks Preservation Commission regulations in the Zoning Chapter (Article 9) should be reconciled with Chapter 264 (that calls for creation of a Landmarks Preservation Commission) that regulates the Stockade District.

New or existing non-Landmark structures within the existing Landmark Districts should be subject to new design guidelines similar to the Broadway Overlay District design guidelines that provide concrete guidelines for how new buildings should relate to existing surrounding buildings. Such guidelines should be prepared and/or reviewed by the Landmarks Commission and the Kingston Heritage Area Commission. The introduction of concrete guidelines should speed review by telling applicants in advance the character of buildings that the Commission is seeking.

The City should explore other measures to streamline the review process for historic resources without undermining protections.

Generic Environmental Impact Discussion: Requiring active use and continuous visual interest of existing ground floors is intended to maintain the usability of the area as a pedestrian retail environment. No adverse impacts are likely as a result of this policy. Streamlining the historic preservation review process is likely to result in economic development and private investment in historic resources. To the extent that the regulations are revised in a manner that does not compromise protections, no adverse impacts are likely to result.



## Plan: Rondout Core Area and Hudson River Waterfront

The Rondout Area has received the most and the most recent ongoing planning attention of all areas of the City. This is in part due to the availability of public funding which resulted in urban renewal

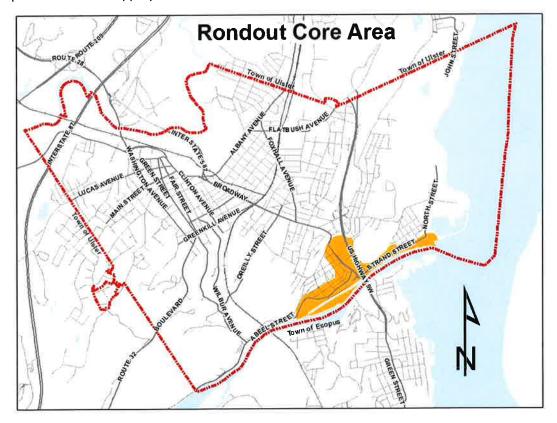
planning in the 1960's (Broadway East), a rehabilitation and preservation plan for Broadway West in 1976, an Urban Cultural Park (Heritage Area) plan in 1980, a Local Waterfront Revitalization Plan (LWRP) in 1992 and follow up Implementation Plan in 2001. Urban Renewal funding was used to implement the plans for Broadway East and for the rehabilitation of the West Strand. The waterfront promenade along the Rondout Creek has been planned and developed using state and federal funding.

In 2011 Hurricane Irene resulted in significant flooding along the Rondout Creek from heavy rainfall. In 2012, Hurricane Sandy flooded the Rondout area due to significant winds and a tidal storm surge. In response to



**Above**. Corner of Broadway and West Strand in the Rondout Core. *Source: Panoramio* 

rising waters and Global Climate Change, the City undertook study of the vulnerability of the Rondout to sea level rise which culminated with *Planning for Rising Waters: Final Report of the City of Kingston Tidal Waterfront Sept 2013*. This study provided further recommendations on how the tidally-influenced areas of the City should be developed in the future. The recommendations of this report are incorporated herein as appropriate.





Goal 10: Encourage vibrant mixed-use land use patterns in Rondout centered around waterfront access, restaurants and tourist attractions, and active recreation;

Objective 10.1: Safeguard the Historic Rondout from rising sea levels, while balancing the economic needs of existing businesses and respecting the historic character and architecture of the area.

**Strategy 10.1.1: Develop a Kingston Waterfront Long-term Resiliency Plan.** Sea level rise will impact existing residences, businesses, parks, streets, waterfront promenades, trolley tracks, breakwaters and jetties, utilities, storm and sanitary systems and the wastewater treatment plant. The City should implement the recommendation of *Planning for Rising Waters* to prepare a Long-term Resiliency Plan that provides long-term site-specific strategies for the construction of structural fortifications, adaptations, or planned retreat as appropriate.

Strategy 10.1.2: Evaluate the use of natural buffers and green shoreline infrastructure to reduce flood risk and erosion and conserve natural resource functions. Such shoreline infrastructure as wetland biomass, reef balls, and green spikes in rip rap can be used to attenuate damaging wave action and prevent erosion.

Strategy 10.1.3: Require that any proposed new private structures or major renovations with proposed ground floor elevations lower than 13 feet above 2014 mean sea level be constructed to FEMA standards for construction in flood zones. Current (2014) 100-year flood elevation is 8.2 feet. New York State building code standards require at least two feet of freeboard above 100-year flood elevations. High range projections for sea level rise in 2060 and mid-range projections for 2100 are for 3 feet. To safeguard persons and property from future flooding loss, the City should require that any significant new private real property be constructed in a manner that conforms to current requirements for construction in flood zones. Examples of requirements applicable to construction within flood zones may include such safeguards as not constructing on fill, requiring construction on pilings, prohibiting residential occupancy to elevations above flood elevations, and requiring breakaway walls.

Strategy 10.1.4: Require that any proposed new public structures or infrastructure or major renovations be constructed to withstand flood elevations of 14 feet above 2014 mean sea level. Current (2014) 100-year flood elevation is 8.2 feet. High range projections for sea level rise for 2100 are for 5 to 6 feet. Long-term planning for public infrastructure and facilities should be designed and located in a manner that will not subject them to future flood risk, based on high-range projections.

Generic Environmental Discussion: The recommendations to proactively plan for Sea Level Rise along the City's waterfront will result in decreased impacts to the Rondout Creek and Hudson River following future severe storm events. Public safety and property will be better protected and the area will become more physically and economically resilient. No adverse impacts are anticipated as a result of these policies.

Objective 10.2: Draw additional visitors to the Rondout by leveraging and expanding existing recreational resources. Increase the number of recreational events held by the City and not-for-profits at the Rondout;

Strategy 10.2.1: Continue to build upon the existing Kingston Point Park for new recreation facilities. Establishing Kingston Point as a major recreational facility was a recommendation of the Urban Cultural Parks study, and has been well implemented. Kingston Point Park offers a Pavilion, Picnic Area, Volleyball Courts, Playground, Kayak/ Small Boat Launch and Swimming. The neighboring Rotary Park at Kingston Point offers a second Pavilion, Softball Fields, BMX Track, Dog Park, Nature



Trails, Trolley Landing, Fishing and Bird watching. The City should continue to focus future park investments in this area, including consideration of a soccer field at this location, making Kingston Point a destination with diverse recreational offerings. The dike and pier should be re-established in order to provide a walkway out to the Kingston Point Lighthouse and contemplated improvements to the existing (See also LWRP Implementation Plan) The Kingston Point Park dog park should be implemented. marsh complex should be maintained as a natural buffer for attenuating wave action during flood events.

The Urban Cultural Parks Plan recommended the re-establishment of docking facilities for Dayliner and This plan continues to recommend such facilities, which connection via trolley to the Rondout Core. would also serve to connect the other park facilities and the end of the Hudson Promenade to the Rondout Core.

It is noted that Kingston Point Park is at serious risk of inundation over the next 100 years. Any significant investment or construction of facilities must consider the long-term viability given future inundation.

Strategy 10.2.2: Promote appropriate private redevelopment of Island Dock, as governed by sound planning for sea level rise, along with construction of a new passive/interpretive park at its eastern tip. Create Island Dock Park located on the east tip of Island Dock in conjunction, and in cooperation with the private redevelopment of Island Dock. Island Dock is completely private the 100-year flood zone. Any within redevelopment must be done in a manner consistent with recommendations for future sea level rise. Contingent upon the findings of the recommended Long-term Resiliency Plan, the best approach for adaptation may be



Above. Steel House Restaurant and Bar on the Kingston Waterfront in Rondout.

for the City to purchase the Island for open space purposes of flood storage and wave attenuation. If used for maritime purposes including cruise ship dockage or Marina, the improvements should be built in a manner that will adapt to rising sea level and storm surge.

Strategy 10.2.3: Provide continuous public access to the Hudson River Waterfront from Block Park to Kingston Point and on to the Town of Ulster via the future Hudson Landing Promenade. Public access should be provided along the waterfront on a riverfront trail which may deviate from the shoreline in some locations given the exigencies of a working waterfront. The trail should provide access from Island Dock, to Block park, and then eastward along the West Strand through the park and continue to the tip of Kingston Point. From Kingston Point, the access should travel north via the future Hudson Landing Promenade to the boundary of the Town of Ulster. (See also: LWRP Implementation Plan pg. 15)

Strategy 10.2.4: Consistent with City-wide recommendations for complete streets, promote the conversion of area roadways to a "complete street." Reconstruct East Strand to accommodate cars, pedestrians, bicycles, trolley service and local business delivery needs, and over time extend these multi-modal facilities along North Street, and south along Dock Street. (See also: LWRP Also consider opportunities for widening sidewalks throughout the Implementation Plan pg. 15). areas especially Broadway to allow for cafes and other active sidewalk uses.



### Strategy 10.2.5: Continue to permit and promote additional cultural and museum uses along the Strand.

Generic Environmental Discussion: The implementation of any of these policies that result in construction, including redevelopment of Island dock, or physical improvements along the shoreline will be subject to site-specific SEQR review. The policy of providing public access to the Rondout and redeveloping Island Dock or other area recreational facilities has the potential to draw additional population to the area. Impacts associated with traffic and added population must be weighed against economic benefits to existing area businesses that will help to support the existing mixed-use environment. Generally the concentration of population and commercial interest in existing mixed-use areas is less environmentally impactful than a sprawling development pattern that invests in remote greenfield sites. Recommendations to convert East Strand to a complete street are consistent with the recommendations of the Traffic and Mobility Chapter and should result in decreased automobile traffic, decreased energy usage and greenhouse gas generation and increased public health and safety.

### Objective 10.3: Encourage additional year-round retail, as well as event programming;

Strategy 10.3.1: Promote additional use of Rondout public recreational facilities during cold-weather months, and encourage area restaurants to participate. The Rondout's parks are actively programmed with concerts and festivals through the warm-weather months. During the winter, economic activity in the Rondout significantly tapers off. The City should continue to promote active programming of Rondout Area parks during cold weather months and increase activities as possible. Current programming includes Sinterklaas Arrival Day and related activities. Possible other ideas include an Oktoberfest event over several weekends, a Restaurant week event, or a first night celebration. The City may wish to consider constructing a heated pavilion for these types of events at the T.R. Gallo Park. Such a pavilion could also serve as a site for a Christkindlmarkt similar to the one held in Bethlehem, PA which brings retailers and craftsmen from the area to sell Christmas-related arts and crafts. Other possibilities could include watering the public plaza at T.R. Gallo Park to construct an artificial ice skating pond. Activities should be focused around Cornell and T.R. Gallo Park as those facilities are closer to the Rondout business district.

Generic Environmental Discussion: This policy is intended to increase the viability of the area as a mixed-use core. Currently seasonality makes it difficult for businesses to successfully operate year round and serve the local population. No adverse impacts are anticipated as a result of this policy.

## Objective 10.4: Promote recreational use and working waterfronts utilizing Kingston's many marinas and deep water access for docking by cruise ships and for boat yards.

This is critical along all of Kingston's Rondout waterfront, as well as the Hudson River waterfront at Kingston Point. Kingston Point is a critical link in the regional energy distribution infrastructure and continuing use of this location for waterborne shipping terminal, especially fuel transport is encouraged.

Generic Environmental Discussion: This policy is consistent with the City's Local Waterfront Revitalization Plan, which has already addressed SEQR.

#### **Objective 10.5:** Protect the existing character of the neighborhood.

**Strategy 10.5.1: Develop Design Guidelines for the Rondout.** The City should undertake the preparation of design guidelines to govern the modification of historic structures and to influence the

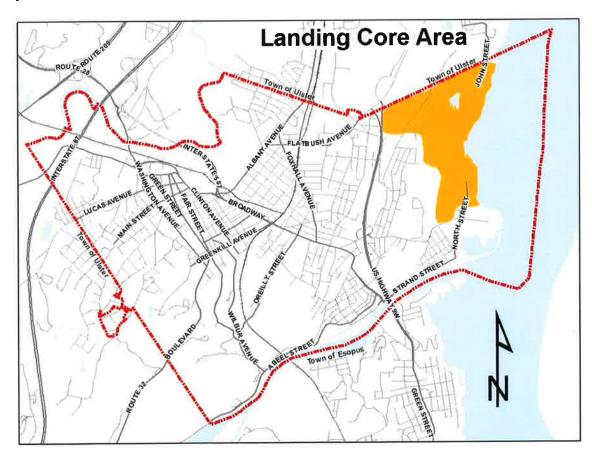


architecture of new construction. It is suggested that the Planning Board verify conformance with Design Guidelines, upon review and recommendation by a qualified professional consultant.

Strategy 10.5.2: Implement a long-term solution to odor and flooding problems at the wastewater treatment plant. This should be a main priority. Short term solutions have been implemented and include chemical treatment to mask the odor problem. The City should secure the funding to construct tank seals and system wide controls to provide a more sustainable and cost effective solution. (See also LWRP Implementation Plan pg. 16) Additionally, the current WWTP site is located within an area that is subject to periodic flooding, and for which flooding frequency is expected to increase as sea level rises. The energy and cost value of locating the plant at low elevations must be weighed against flooding considerations, and an approach to mitigate future flood impacts must be explored.

Generic Environmental Discussion: These policies are intended to make the Rondout more appealing areas, both aesthetically and in character. No adverse impacts are anticipated as a result of these policies.

# Goal 11: Encourage development of a new Hudson Landing mixed-use area consistent with the Hudson Landing Design Manual;



**Objective 11.1: Promote construction of the first phase of the proposed project;** 





### **Objective 11.2:** Construct public improvements and public amenities of the project;

**Strategy 11.2.1: Promote a Waterfront Trail along the Hudson River.** The Ulster County Non-motorized Transportation Plan endorses a "Legacy Trail" along the west side of the Hudson River (pg. 27 & 30-31) or a greenway stretching from Kingston north to Saugerties. The existing waterfront public access extending from Island Dock to the Maritime Museum is a first step, which should be continued north to the Hudson Landing, where it could join the Hudson Landing Promenade. The promenade recently received \$1.2M in State funding in 2013 to support the first phase of construction. However, more funding is needed to provide the full path along the AVR Hudson Landing frontage, and the City should seek additional funding wherever possible.



Objective 11.3: Utilize the Hudson Landing Project as an example of how to develop adjacent lands within the Landing Core Area.

Strategy 11.3.1: Require any adjacent development of land over 5 acres within the Landing Core Area to either incorporate the Hudson Landing Regulating Design Manual or to produce a similar document to guide future development. Future development should look to the Hudson Landing project for guidance with overall density and clustered density; types and scale of integrated mixed-use neighborhood commercial development; building heights and massing; traditional design of neighborhoods on a grid streets network; incorporation of significant and connective open space resources for wildlife habitat and recreational use; preservation of upland and inland areas upland of North Street; avoidance of all steep slopes and prominent ridgelines; incorporation of vegetative buffers; and 100% public accessibility of shoreline.

Generic Environmental Discussion: The Hudson Landing Development was the subject of a detailed SEQR review. Implementing the approved plan will result in the impacts and benefits described in the environmental findings of that review.



## **Plan: The Future**

A Comprehensive Plan that sits on the shelf is as effective as having no plan at all. The best chance at sustainable planned growth is achieved when the Plan includes a strategy to insure its employment and periodic updating. In recognition of the time and effort that has been expended in the preparation of this Comprehensive Plan, and in acknowledgment of the fact that no plan can account for all possible eventualities and outcomes, it is the desire of the City of Kingston that this Plan become an integral part of the operation of local government. To this end it is the final recommendation of Kingston 2025 that a local law be adopted that requires a review and report be commissioned and delivered to the City Common Council each year before the City Common Council adopts its annual budget.

For this purpose, it is suggested that the City Common Council assemble a five to ten member Comprehensive Plan Review Committee to be comprised of the City Planner, a Common Council member, a member of the Planning Board, a member of the Zoning Board, an appointed representative of the local chamber of commerce or other business group, the City Engineer, and such other members-at-large as are chosen by the Common Council. Such group should review the Kingston 2025 Plan and its Implementation matrix and identify which recommendations have been implemented and prioritize those recommendations, which have not yet been implemented. The Committee should also make recommendations as to what issues may have arisen over the preceding year that may require a partial or comprehensive reexamination of the Plan.

It is suggested that instituting such a process, will make it more likely that the goals and objectives identified herein may be made a reality, and that this Plan will become an intrinsic element of City local government, thereby unifying the efforts of its Common Council, Planning, Zoning and other development review boards, as well as the local business community and residents.



# **Timing and Responsibility**

The following matrix summarizes the recommendations of Kingston 2025, identifies responsible parties that are necessary for implementation of the recommendations, and suggests a time frame for accomplishing the recommendation. Short Term is suggested to be immediate to within three years of adoption of the Plan. Medium Term is suggested to be within eight years of adoption. Long-term is generally believed to take more than eight years for implementation, however, it is noted that long-term recommendations still require steps to be commenced in the short-term to achieve implementation. Examples are included in Red. It is imagined that the Inaugural Comprehensive Plan Review Committee established by the City Council would assign and update this list each year noting where recommendations had been implemented and changing time horizons from Long to Medium and Short and Adding Partners as more are identified.

Strategy Number	Description	Time	Primary	Potential
		Horizon	Responsibility	Partners
Goal 1:	Promote a Sustainable Citywide			
	Land Use Policy			
Objective 1.1.:	Regulate a land use pattern that			
	concentrates residential density			
	and commercial activity in			
	mixed-use cores, rather than			
	separating uses and densities			
	and orienting commercial			
	activity along vehicular corridors			
1.1.1:	Concentrate residential density	Short (2019)	City Council	Planning
	around three mixed-use cores of			Board
	the City			
1.1.2:	Require affordable housing for			
	any new or expanded residential			
	building or development project			
1.1.3:	Require newly constructed			
	multifamily units meet ADA			
	standards and enhanced			
	accessibility standards			
1.1.4:	Allow mixed-uses in the C-2			
	Districts			
1.1.5:	Abandon Mixed-Use Overlay			
	District in favor of City-wide			
	standards for adaptive reuse and			
	affordable housing			
Objective 1.2:	Promote sustainable practices			
	and green technologies be			



	to a surface of the surface of the	1		
	incorporated in any proposed			
	redevelopment consistent with			
	Climate Smart Communities			
	Certification Program			
1.2.1:	Provide local incentives for the			
	incorporation of solar panels			
1.2.2:	Implement the			
	recommendations of the			
	Kingston Climate Action Plan.			
Objective 1.3.:	Promote urban agriculture as a			
	sustainable practice as a part of			
	local and regional food systems			
	change, with a focus on Midtown			
1.3.1:	Inform the public to the benefits			
	of Urban Agriculture			
1.3.2:	Incorporate urban agriculture			
	into the new zoning code			
1.3.3:	Institute design review for urban			
	agriculture projects			
1.3.4:	Allow urban agriculture in City	Medium	Director	Cornell
	parks	(2023)	Parks	Cooperative,
	r			Rupco, USDA,
				4H Clubs,
				YMCA,
				Religious
				Organizations
Objective1.4:	Promote a city-wide aesthetic			
o bjeethrein h	and culture that is vibrant,			
	attracts visitors to the City, and			
	makes Kingston a more effective			
	center for government,			
	commerce and culture in Ulster			
	County			
1.4.1:	Create a cohesive design for			
1.7.1.	public infrastructure and signage			
	that celebrates the qualities of			
	each of the City's primary			
	neighborhoods			
1 4 2	Review permitting procedure for		-	
1.4.2:	outdoor events			
1.1.2				
1.4.3:	Encourage/require that			
	businesses stay open during			
- 1 <i>5</i>	evening hours			
Goal 2	Promote maintenance and			
	improvement of existing stable			
	neighborhoods outside the			
	"mixed-use cores"			



Objective 2.1:	Significantly reduce the number		1
	of illegal conversions of single-		
	and two-family dwellings		
2.1.1:	Significantly increase the		
	penalties for illegal conversion of		
	one-, two-, and three family		
	residential uses to multifamily		
2.1.2:	Expand the City's Rental		-
2.1.2.	Registration Program		
Objective 2.2:	Encourage improvement of		
Objective 2.2.	existing residences		
2.2.1:	Provide grants or low-interest		
2.2.1:	-		
2.2.2.	loans for home improvements		
2.2.2:	Require stricter property maintenance laws for residential		
011 11 0.0	USES		
Objective 2.3:	Increase homeownership to be		
	more consistent with Ulster		
	County averages		
2.3.1:	Promote homeownership by		
	low- and moderate-income		
	households		
Objective 2.4:	Maintain and promote		
	traditional architectural form		
	consistent with the existing		
	neighborhoods, including		
	provision of front porches, short		
	setbacks, and traditional building		
	scales		
2.4.1	Develop form-based policies for		
	infill development on vacant lots		
	to ensure new houses		
	compliment neighboring		
	properties with respect to		
	placement, mass and orientation		
	to the street		
Objective 2.5:	Promote social interaction		
	through the provision of		
	neighborhood gardens,		
	community gardens, parks and		
	other open spaces		
2.5.1:	Development of institutional		
	supports for urban agriculture		
	activities by community groups		
Goal 3:	Preserve constrained lands as		
	open space, agriculture or very		
	low-density residential clustered		



	development as appropriate		
Objective 3.1:	Promote open space		
	preservation throughout the		
	City, but especially in outlying		
	areas		
3.1.1:	Consider lowering density for		
	residential development of		
	remaining outlying undeveloped		
	or underdeveloped areas to 2-3		
	acres per lot		
Objective 3.2:	Identify and protect scenic views		
	as seen from roadsides, parks,		
	waterfronts, and other areas		
	frequented by the public		
3.2.1:	Support the City's Tree		
	Commission's efforts to ensure		
	the sustainable management of		
	the City's trees		
Objective 3.3:	Promote protection and		
	conservation of environmentally		
	constrained lands and important		
	natural resources		
3.3.1:	Enact a Hillside Protection		
	Zoning Provision		
3.3.2:	Continue to promote narrow		
	widths for rural roads in the City		
3.3.3:	Enact Surface Water Protection		
	Regulations		
3.3.4:	Undertake sea level rise and		
	flooding assessment of the		
	Esopus Creek		
3.3.5:	Develop and adopt a Natural		
	Resources Inventory and Open		
	Space Plan	 	
Goal 4:	Enhance employment		
	opportunities and promote		
	economic vitality in the City		
Objective 4.1:	Establish Kingston as a livable		
	city where residents want to live		
	and businesses want to locate		
4.1.1:	Support the establishment of		
	Kingston as a Rail Trail hub for		
	Ulster County's system of rail		
	trails by creating linear parks and		
	implementing Kingston		
	Greenline Conceptual plans		
4.1.2:	Develop a public-private		



	partnership for conserving parks,	
	open space, and other amenities	
	that enhance the public spaces	
	of the city	
4.4.2		
4.1.3:	Promote awareness of the city's	
	location on the NYS Thruway, on	
	a major rail corridor, as a port on	
	the Hudson River, near major	
	airports in Albany, Newburgh,	
	and NYC, and near to the Amtrak	
	station in Rhinecliff	
4.1.4:	Take advantage of the proximity	
	to the Hudson, Rondout, and	
	Esopus waterways, Shawangunk	
	and Catskill Mountains and other	
	natural resources	
4.1.5:	Advocate for high standards in	
	education	
4.1.6:	Enhance Kingston's reputation as	
	a safe city	
4.1.7:	Leverage New York State Historic	
	Rehabilitation Tax Credits to	
	Rehabilitate Vacant Obsolete	
	Commercial and Industrial	
	Buildings for new uses	
Objective 4.2:	Reduce the cost of doing	
Objective 4.2.	business	
4.2.1:	Explore alternatives for	
4.2.1.	addressing the	
	Homestead/Non-Homestead	
	Differential Tax Structure	
4.2.2:	Explore alternatives for reducing	
4.2.2.	the cost of energy through the	
	use of photo voltaics,	
	geo-exchange, and group	
	purchasing	
4.2.3:	Explore opportunities for the City	
	to serve as a public utility for	
	fiber optic connectivity and	
	geoexchange	
4.2.4:	Actively seeks grants and	
	develop other resources that	
	stimulate investment.	
Objective 4.3:	Reduce risk and stimulate	
	investment in the city	
4.3.1:	Follow through on the	
	development of a Generic	



	Environmental Impact Statement	
	(GEIS) and Implementation Plan	
	for the Rondout Waterfront	
4.3.2:	Continue to support the	
	development of shovel-ready	
	business and light industry parks	
	to attract new industries and	
	allow existing industries to	
	expand within the City of	
	Kingston	 
Objective 4.4:	Increase population density in	
	main street areas and	
	neighborhood centers through	
	zoning for mixed use	
4.4.1:	Provide incentives for the	
	renovation of vacant upper story	
	space for residential use through	
	New York Main Street and other	
	State and federal grants	 
4.4.2:	Encourage mixed use	
	developments on large	
	undeveloped greyfield sites	
	within the City in order to	
	strengthen the fabric of	
	neighborhood centers	
Objective 4.5:	Attract new active users,	
•	especially green-technology	
	users to Kingston Business Park	
	and along existing commercial	
	corridors such as Broadway,	
	Cornell St, and Greenkill Ave	
4.5.1:	Explore opportunities for	
	installing Fiber Optic (FIOS)	
	infrastructure along corridors	
	such as rail trail or main streets	
Objective 4.6:	Attract new regional employers	
4.6.1:	Seek money for brownfield	
4.0.1.	cleanup in order to create shovel	
	ready sites	
Objective 4.7:	Build upon existing strong	
Objective 4.7	industry clusters in the City, from	
	Crafts and Art Production to	
	Manufacturing to Micro-Brewing	
	to Information Technology and	
	Data Management to Green	
474	Industry	
4.7.1:	Inventory existing industry	



	clusters and ensure Zoning		
	allows such uses to continue and		
	expand		1
4.7.2:	Identify industries that would		
	complement existing industry		
	clusters and develop business		
	attraction program for such		
	industries		
Objective 4.8:	Promote small-business		
objective not	entrepreneurship, especially in		
	the Arts and New Media Clusters		
4.8.1:	Establish a Comprehensive City		
4.0.1.	Directory of Businesses		
4.8.2:	Continue to promote		
4.0.2.	public-private communication		
	and collaboration through an		
	Arts Advisory Council		
4.0.2	Continue to build solid working		
4.8.3:			
	relationships with Neighborhood		
	Business groups and a City-wide		
	business alliance along with		
	regional business organizations		
	such as the Ulster County		
	Regional Chamber of Commerce		
4.8.4:	Work closely with the Ulster		
	County Office of Economic		
	Development and the Ulster		
	County Business Resource Center		
	to share resources and reduce		
	overlap		
Objective 4.9:	Promote development of human		
	capital through job-training and		
	adult education from advanced		
	specialized education to		
	English-language classes to build		
	a more qualified local workforce		
	and attract industry		
4.9.1:	Directly, or through partnerships,		
	provide free focused training for		
	English Language Mastery and		
	Computer Literacy	 	
Objective 4.10:	Promote tourism based on		
	historic resources and regional		
	eco-tourism destinations as a		
	new industry cluster	 	
4.10.1:	Promote Kingston as a		
	Destination on a Route 87		



	Billboard		
4.10.2:	Develop and implement a		
	Comprehensive Signage Plan for		
	the City.		
4.10.3:	Develop and apply standards for		
	"branding" the city in		
	publications and online sites		
	including taglines such as		
	"historic is just our beginning"		
4.10.4:	Promote trolley service along		
	waterfront and to City points of		
	interest and leverage tourist rail		
	service.		
Objective 4.11:	Work with State University of		
	New York to provide education		
	concentration related to a City		
	niche, such as		
	healthcare/nursing or hospitality		
Objective 4.12:	Streamline the Development		
	Review Process		
4.12.1:	Designate local Type 2 SEQR list		
4.12.2:	Simplify and illustrate zoning and		
	subdivision regulations		
4.12.3:	Establish a procedure for change		
	of use		
4.12.4:	Simplify Code		
4.12.5:	Develop revised procedures for		
	site plan review which give		
	authority for approval of site		
	plans below certain thresholds to		
	the staff of the Planning		
	Department		
Objective 4.13:	Work with partners to offer a		-
00,000,000,000	comprehensive array of support		
	services to businesses and		
	investors who are committed to		
	moving the City forward		
4.13.1:	Leverage the efforts of economic		
	development partners		
Objective 4.14:	To insure that City investments		
	go to sustainable projects,		
	require that applicants seeking		
	City funding, tax incentives or		
	private/public partnerships fill		
	out a Sustainable development		
	checklist and achieve a minimum		



Goal 5:	Promote an effective and		[	
Guar 5.	comprehensive transportation			
	system that enhances safety,			
	encourages and enables active			
	mobility for all users of the			
	streets including children,			
	_			
	families, older adults, and people			
	with disabilities, ensures			
	accessibility, minimizes			
	environmental impacts and	0		
	encourages community			
	connectivity			
Objective 5.1:	Improve the street system's			
	ability to achieve the dual goals			
	of moving people and goods			
	safely and efficiently while			
	maximizing the value of streets	1		
	as public spaces			
5.1.1:	Promote and Implement			
	Improvements as recommended			
	by Ulster County			
5.1.2:	Leverage new I-587, Broadway			
	and Albany Avenue Roundabout			
	as a gateway to the City			
5.1.3:	Consider intersection			
	improvements to reduce			
	automobile congestion, including			
	single-lane traffic roundabouts			
	or other treatments, while			
	preserving non-motorized			
	mobility			
5.1.4:	Create and maintain roadway			
5.2	efficiency by reducing congestion			
	without compromising			
	non-motorized mobility			
5.1.5:	Employ "traffic calming"			
5.1.5.	techniques to reduce speeding			
	and neighborhood cut-throughs			
5.1.6:	Reduce carbon emissions by			
3.1.0.	reducing vehicle trips (especially			
	single-occupancy), miles traveled			
	and idle times			
E 1 7.	Expand and capitalize on the			
5.1.7:				
	city's compact development and			
	classic grid system by			
	encouraging further			
	transit-oriented development			1



	and non-motorized			
	transportation modes			
5.1.8:	Promote "green streets" designs			
	to reduce stormwater runoff,			
	combat air pollution, reduce area			
	temperatures and save money			
	on maintenance and repair			
5.1.9:	Encourage human-scale infill			
	development to present a			
	continuous façade along			
	commercial corridors throughout			
	the city, with purposeful			
	placement of public squares or			
	marketplaces to add texture and			
	diversity to the streetscape			
5.1.10:	Establish consistent gateway			
	treatments throughout the City's			
	primary entry-points, including			
	ornamental lighting, seasonal			
	banners, tree plantings and			
	landscaped medians			
5.1.11:	On principal arterials (Broadway,			
	Albany Ave, I-587, etc.), consider			
	traffic calming techniques that			
	preserve LOS while promoting			
	pedestrian/bike safety and			
	activating public spaces and			
	commercial areas			
5.1.12:	On minor arterials (Washington			
	Ave, Foxhall, etc.), utilize			
	treatments including medians,			
	pedestrian havens, limitation of			
	curb cuts, limited/alternate side			
	parking, sidewalks and bike lanes			
	to increase safety and promote			
	visual appeal while maintaining			
	vehicle mobility			
5.1.13:	Maintain roadway efficiency with			
	balanced roadway regulations			
Objective 5.2:	Transform all city streets into			
	"Complete Streets" inclusive of		1	
	pedestrians, cyclists and			
	on-street parking, prioritizing key	0		
	connections, such as Safe Routes			
	to Schools, access from			
	neighborhoods to commercial			
	areas, and linking together			



\$			
	existing and future multi-use		
	trails and parks/recreation		
	facilities	 	
5.2.1:	Develop new policies and tools		
	to promote implementation of		
	Complete Streets standards, in		
	partnership with the Complete		
	Streets Advisory Council	 	
5.2.2:	Ensure that design standards are		
	incorporated into all City,		
0	County, State and Federal		
	projects involving		
	streets/roadways within City, at		
	all stages of planning, design		
	approval, construction and		
	maintenance		
5.2.3:	Modify local funding criteria to		
5.2.5.	ensure that existing and future		
	transportation funding is		
	available for Complete Streets		
	projects/improvements		
5.2.4:	Identify additional funding		
J.Z. <del>4</del> .	streams and implementation		
	strategies to retrofit existing		
	streets to include Complete		
	Streets infrastructure	1	
5.2.5:	Consider conversion of 1-587 to a		
5.2.5.	State Highway of reduced scale		
F 2 C	Implement the	 	
5.2.6:	recommendations of the		
	Kingston Greenline Conceptual		
	Plan to convert abandoned		
	railroad beds to multi-use trails		
	providing off-road pedestrian		
	and cyclist routes throughout the		
F 0 7	City Employ "traffic-calming"	 	
5.2.7:	_ · ·		
	techniques to reduce speeding		
	and neighborhood cut-thrus (as		
	well as to improve pedestrian		
	and bicycle safety)		
Objective 5.3:	Develop and implement a		
	long-range plan for a		
	comprehensive and effective		
	active transportation network		
	for residents and visitors	 	
5.3.1:	Prioritize efforts to provide		



Objective 5.4:	design Improve the actual and		
	testing innovative bicycle facility		
	indoor bicycle parking policies to encourage bicycle commuting, or		
	bicycle use, such as enacting	1	
5.3.6:	Develop programs to encourage		
	street projects		
	constructed as part of routine		
	including which features can be		
	funding streams and implementation strategies,		
	identified locations and identify		
5.3.5:	Prioritize modifications to the		
	solutions to safety issues		
	analyze data; and develop		
	walkability/bikeability audits;		
	users through methods such as		
J.J.4.	pedestrians, bicyclists, or other		0
5.3.4:	Identify safety challenges for		
	and UCAT to relocate stops where advisable		
	collaborate with Kingston Citibus		
	public transportation stops;		
	bicycle routes used to access		
	improvements to pedestrian and		
5.3.3:	Identify safety/accessibility		
	parks and schools		
	prioritizing routes to and from		
	the proposed future network,		
	bicycling and walking routes and		
	pedestrian travel safer and more convenient along current major		
	that would make bicycle and		
5.3.2:	Identify physical improvements		
	lands/ROWs		
	beds and other public		
	locations utilizing existing rail		
	educational facilities and transit		
	housing, jobs, services,		
	non-motorized bicycle and pedestrian connections between		



5.4.2:	Collaborate with the Kingston	
	City School District, senior	
	centers, advocacy groups, and	
	public safety departments to	
	provide community education	
	about safe travel for pedestrians,	
	bicyclists, public transportation	
	riders, and others	
5.4.3:	Use crime prevention through	
	environmental design strategies	
	to increase safety for	
	pedestrians, bicyclists, and other	
	users	
5.4.4:	Encourage public safety	
	departments to engage in	
	additional enforcement actions	
	in strategic locations through	
	Community Oriented Policing	
	strategies such as foot/bicycle	
	patrols and neighborhood	
	outreach	
5.4.5:	Support the Implementation of	
	the recommendations of Ulster	
	County Transportation Council's	
	City Of Kingston / Town Of Ulster	
	Quiet Zone And Pedestrian	
	Safety And Mobility Analysis:	
	2006	
Objective 5.5:	Promote increased use of public	
-	transit by improving efficiency,	
	accessibility and convenience	
5.5.1:	Partner with UCTC & UCAT to	
	enhance and expand public	
	transportation services and	
	infrastructure throughout	
	Kingston and the surrounding	
	region	
5.5.2:	Promote the enhancement of a	
	local bus/paratransit system that	
	increases personal mobility and	
	travel choices, conserves energy	
	resources, preserves air quality,	
	and fosters economic growth	
5.5.3:	Work jointly with UCTC & UCAT	
5.5.5	to provide destinations and	
	activities that can be reached by	
	public transportation and are of	
	public transportation and are of	



	interest to public transportation	
	dependent populations,	
	including youth, older adults,	
	and people with disabilities	
5.5.4:	Incorporate infrastructure to	
	assist users in employing	
	multiple means of transportation	
	in a single trip in order to	
	increase transportation access	
	and flexibility; examples include,	
	but are not limited to, provisions	
	for bicycle access on public	
	transportation, secure bicycle	
	racks at transit stops, access via	
	public transportation to trails	
	and recreational locations, and	
	so on	
5.5.5:	Ensure that public transportation	
	facilities and vehicles are fully	
	accessible to people with	
	disabilities	
5.5.6:	Partner with UCAT and UCTC to	
	implement recommendations	
	from the 2010 Ulster County	
	Transit System Coordination &	
	Development Plan and to collect	
	data and establish performance	
	standards	
Goal 6:	Promote further preservation of	
000101	City historic and Architectural	
	resources and leverage them for	
	further economic development	
Objective 6.1:	Continue protection of existing	
Objective 0.1.	historic assets through	
	recognition	
C 1 1.	Map existing historic resources	
6.1.1:	and make available to the public	
64.2		
6.1.2	Continue the local historic	
	plaque program through the	
	Landmarks Commission to	
	recognize renovated or	
	well-maintained historic	
	buildings	
6.1.3:	Develop a visible "Kingston	
	Heritage Trail" network	
6.1.4:	Place significant size markers or	
	signage at the entrances to the	



	Stockade and Rondout Districts		1
	to make people aware that they		
	are entering historically		
	important section of the City	 	
6.1.5:	Design a walking trail through		
	Historic Districts	 	
6.1.6:	Develop phone apps with		
	information about the landmarks		
	in a district so that people are		
	both informed and entertained		
6.1.7:	Ensure that the Greenline		
	provides entryways into the		
	City's Historic Districts		
6.1.8:	Support the preparation of		
	Preservation, Interpretive and		
	Marketing Plans		
Objective 6.2:	Simplify the regulatory programs		
	and protections to ease		
	processing of development		
	approvals involving Historic		
	resources		
6.2.1:	Develop procedures to		
0.2.1.	coordinate and streamline		
	review functions by multiple		
	agencies		
Objective 6.3:	Actively seek preservation and	 	
Objective 0.5.	maintenance of historic		
	resources through public-private		
	partnerships, including seeking		
	State Funding for rehabilitation		
6.3.1:	Allow a zoning incentive for		
0.3.1:	-		
	adaptive reuse of landmark		
	buildings, should their current		
	use prove untenable	 	
6.3.2:	Task Landmarks Commission		
	with Assistance to local		
	Landmark Owners		
Goal 7:	Be proactive rather than reactive		
	in improving public		
	infrastructure including City		
	streets, water and wastewater		
	infrastructure, as well as		
	enhanced park facilities	 	
Objective 7.1:	Improve the operation of the		
	wastewater treatment system		
	and safeguard the infrastructure	1	
	from future surge and sea level		



	rise			
7.1.1:	Develop a plan to mitigate both			
	near- and long-term risk to the			
	wastewater treatment facility			
7.1.2:	Implement and improve the Long			
,	Term Control Plan so that			
	combined sewer overflows are			
	reduced			
7.1.3:	Reduce stormwater, erosion,			
7.1.5.	upland flooding and combined			
	sewer overflows through green			
	infrastructure, low-impact			
	development and best			
	stormwater management			
	practices			
7.1.4:	Promote natural vegetation,			
	swales, rain gardens, and			
	similarly environmental			
	conscious landscape practices			
7.1.5:	Protect and maintain the quality			
	of water service and all utility			
	services provided by the City of			
	Kingston			
Objective 7.2:	Improve the condition and			
	appearance of the City's			
	roadways and sidewalks			
7.2.1:	Seek partnerships and seize			
	upon every opportunity to			
	"green" streets, sidewalk spaces,			
	paths, and waterfront areas			
7.2.2:	Ensure that Kingston's Bluestone			
	and other historic materials are			
	highlighted and protected in			
	transportation and way-finding			
	projects, and that these projects			
	are planned with the potential of	1		
	historic materials for			
	placemaking central to the			
	process			
Objective 7.3:	Increase the access and			
	maintenance of neighborhood			
	parks and recreation facilities			
7.3.1:	Implement and prioritize the		·	
,	goals and recommendations			
	outlined in the City's Parks and			
				1
	Recreation Master Plan			



	and availability of public and		
	private parking resources		
	throughout the City, but		
	especially along the Broadway		
	Corridor		
7.4.1:	The City should consider		
7.4.1:	,		
	assembling relevant survey and		
	ownership information for		
	parking resources throughout		
	the City, but especially within the		
	core areas and along Broadway		
Objective 7.5:	Establish a City-led consortium of		
	public and private utility		
	providers (Utilities) to coordinate		
	infrastructure upgrades and		
	maintenance with the City's land		
	use and sustainability plans		
7.5.1:	Through the consortium,		
	establish ongoing procedures		
	and regular communication		
	mechanisms with the utilities,		
	including but not limited to		
	quarterly meetings, to		
	coordinate facility maintenance		
	and expansion with local land		
	development		
7.5.2:	Provide timely effective notice to		
	the utilities to encourage		
	coordination of public and		
	private utility trenching activities		
	for new construction and		
	maintenance and repair of		
	existing roads and sidewalks		
7.5.3:	Promote, when reasonably		
	feasible, co-location of new		
	public and private utility		
	distribution facilities in shared		
	trenches and coordination of		
	construction timing to minimize		
	disruptions and reduce the cost		
	of utility delivery		
7.5.4:	Require the Utilities to provide	 	
7.J.4.	notification to the City prior to		
	any maintenance or removal of		
<b>7</b> F F	vegetation in City right-of-way		
7.5.5:	Ensure that all maintenance,		
	repair, installation, and		



	replacement activities by the			
	Utilities are consistent with the			
	City's land use regulations and			
	environmental ordinances			1
7.5.6:	Prior to seeking City approval for			
	facilities, the Utilities are		25	1
	encouraged to solicit community			
	input on the siting of proposed			
	facilities which may have a			
	significant adverse impact on the			
	surrounding community			
Objective 7.6:	Pursue opportunities to enhance			
	the use and distribution of			
	renewable energy in the City,			
	and augment the City's efforts to			
	increase energy efficiency and			
	conservation			
7.6.1:	Engage in efforts to advance the			
	use of microgrids and other			
	future electrical generation and			
	distribution technologies that			1
	will increase the reliability and			
	resiliency of the electrical grid			
	used by the City, its residents			
	and businesses			
7.6.2:	Encourage energy conservation			
7.0.2.	measures in City-led			
	development projects to			
	enhance energy efficiency			
	through combinations of site			
	planning, landscaping, building			
	design and construction			
	practices			
7.6.3:	Encourage residents and			
1.0.3	businesses to participate in the			
	Solarize Hudson Valley program			
	or other such programs that			
	promote residential and			
	commercial energy efficiency			
	improvements, retrofits or			
	upgrades to reduce the City's			
	overall consumption of			
	electricity			
7.6.4:	Encourage commercial and			
	industrial property owners to use			
	Property Assessed Clean Energy			
	(PACE) financing or other			



	creative financing mechanisms			
	and structures to make energy			
	efficiency and renewable energy			
	upgrades to their buildings			
Goal 8:	Promote a new planned			
Guai o.	commercial node in Midtown			
	centered around Education, the			
	Arts, Entertainment and Ethnic			
	Diversity			
Objective 8.1:	Establish an outdoor venue/park			
	and program several arts-related			
	programs or events per year			
8.1.1:	Create Incentives for public			
	spaces			
8.1.2:	Acquire vacant lots and blighted			
	properties for public spaces and			
	urban agriculture			
8.1.3:	Consider the development of a			
	new City Park			
8.1.4:	Consider demand and suitability			
	of obsolete warehouses for			
	conversion to an indoor			
	recreational use			
Objective 8.2:	Reduce crime in Midtown Census			
	Tracts to within existing			
	City-wide averages			
8.2.1:	Relocate the Police Headquarters			
	or a substation to Midtown			
8.2.2:	Incorporate basic "safe streets"			
	design criteria for new or			
	amended site plan applications			
	within the Midtown			
	Neighborhood			
Objective 8.3:	Improve the appearance of the			
-	Midtown Area			
8.3.1:	Encourage interesting private			
	signage			
8.3.2:	Administer façade improvement			
	program through Community			
	Development Agency (CDA) or			
	Local Development Corporation.			
8.3.3:	Consider adopting form-based			
	codes and aesthetic			
	requirements for homogenous			
	areas of the Midtown.			
Objective 8.4:	Decrease vacancy rates and			
00jeeuve 0.4.	non-commercial use of			
		L	J	



	Broadway storefronts to below	
έβ.	5%	
8.4.1:	Consider adopting form-based Overlay District	
8.4.2:	Consider reducing the linear footage of commercial frontage on Broadway	
8.4.3:	Streamline Broadway Overlay District design standards	
Objective 8.5:	Attract several new significant gallery and/or museum uses within comfortable walking distance of UPAC	
Objective 8.6:	Promote additional housing for artists and craftsman	
8.6.1.1:	Adjust regulations for artist lofts and expand them to include live-work lofts as well	
Objective 8.7:	Establish the area as a destination for multicultural food and dining providing outlets for fresh, natural and prepared food and produce, , as well as restaurants offering a variety of cuisines and alternative healthy fast food options	
8.7.1:	Promote outdoor dining	
8.7.2:	Encourage or construct a regional farmers market	
8.7.3:	Consider partnering with an established not-for-profit, to fund, construct and operate a community kitchen.	
Objective 8.8:	Focus any future investment in new government and educational facilities within Midtown to the extent practical, but not in prime commercial frontage	
8.8.1:	Focus future governmental and educational facilities along side streets or blocks behind Broadway.	
8.8.2:	Leverage the new SUNY satellite Campus.	
Objective 8.9:	Maintain residential affordability and owner-occupancy of	



	Midtown neighborhoods to		
	ensure that Midtown remains		
	livable for existing residents		
8.9.1:	Acknowledge and regulate the		
0.5.1.	traditional mixed uses along		
	Broadway		
Goal 9:	Encourage continued and vibrant		
Goal 9:	mixed-use land use patterns in		
	Uptown centered around area		
	historic resources and County		
	offices		
01: 11 0.4	Work to attract additional	 	
Objective 9.1:			
	patronage to the Uptown		
	Business district	 	
9.1.1:	Create a centrally located plaza		
	for small concerts and events		
	somewhere near the Stockade		
	District	 	
Objective 9.2:	Promote multi-modal transit		
	options, and better		
	pedestrian/vehicle circulation		
9.2.1:	Work with County to Construct		
	Bus Terminal/Transit Hub	 	
9.2.2:	Promotes on-street bike lanes in		
	Uptown	 	
9.2.3:	Prohibit on-street deliveries from		
	8 AM or after 9 PM	 	
Objective 9.3:	Promote increased availability of		
	parking	 	
9.3.1:	Maintain meters and time limits		
	for on-street parking in the		
	Uptown area.	 	
9.3.2:	Incentivize cross easements		
	between adjacent		
	non-residential and mixed-use		
	lots	 	
9.3.3:	Improve directional signage to		
	public parking lots		_
9.3.4:	Promote smarter and more		
	attractive public and private		1
	parking lot design	 	
Objective 9.4:	Support and encourage		
	specialized retail and service		
	uses to build on the existing		
	quaint retail environment		
9.4.1:	Actively encourage		



	entrepreneurship		
9.4.2:	Seek to attract regional sporting		
	events to Dietz Stadium		
Objective 9.5:	Insure that public investment		
	respect the historic character of		
	this area		
9.5.1:	Develop directional signage		
	unique to Uptown		
9.5.2:	Encourage the County to		
	rehabilitate historic structures to		
	fulfill space needs whenever		
	possible		
9.5.3:	Promote uniform streetscape		
	improvements throughout		
	Uptown		
Objective 9.6:	Improve the connections		
	physically and in character		
	between Kingston Plaza and		n
	Uptown		
9.6.1:	Consider terminating Schwenk		
510121	Drive at Fair Street		
9.6.2:	Allow for new mixed-use		
	commercial to extend down the		
	Fair Street and/or Westbrook		
	Lane		
9.6.3:	Allow residential or expanded		
	commercial use of Kingston Plaza		
9.6.4:	Provide a trail along the Esopus		
	Creek		
Objective 9.7:	Promote traditional mixed-use		
	development at densities		
	consistent with the existing built		
	environment		
9.7.1:	Require active uses on the		
	ground floor (including		1
	restaurants and realtors)		
9.7.2:	Provide more concrete design		
	standards for development in		
	the Stockade Area	 	
Goal 10:	Encourage vibrant mixed-use		
	land use patterns in Rondout		
	centered around waterfront		
	access, restaurants and tourist		
	attractions, and active recreation	 	
Objective 10.1:	Safeguard the Historic Rondout		
-	from rising sea levels, while		
	balancing the economic needs of		



· · · · · · · · · · · · · · · · · · ·	Levitation businesses and	 	11
	existing businesses and		
	respecting the historic character		
	and architecture of the area	 	
10.1.1:	Develop a Kingston Waterfront		
	Long-term Resiliency Plan	 	
10.1.2:	Evaluate the use of natural		
	buffers and green shoreline		
	infrastructure to reduce flood		
	risk and erosion and conserve		
	natural resource functions		
10.1.3:	Require that any proposed new		
	private structures or major		
	renovations with proposed		
	ground floor elevations lower		
	than 13 feet above 2014 mean		
	sea level be constructed to FEMA	10	
	standards for construction in		
	flood zones		
10.1.4:	Require that any proposed new		
	public structures or		
	infrastructure or major		
	renovations be constructed to		
	withstand flood elevations of 14		
	feet above 2014 mean sea level	 	
Objective 10.2:	Draw additional visitors to the		
	Rondout by leveraging and		
	expanding existing recreational		
	resources Increase the number		
	of recreational events held by		
	the City and not-for-profits at		
	the Rondout	 	· · · · · · · · · · · · · · · · · · ·
10.2.1:	Continue to build upon the		
	existing Kingston Point Park for		
	new recreation facilities		
10.2.2:	Promote appropriate private		
	redevelopment of Island Dock, as		
	governed by sound planning for		
	sea level rise, along with		
	construction of a new		
	passive/interpretive park at its		
	eastern tip	 	
10.2.3:	Provide continuous public access		
	to the Hudson River Waterfront		
	from Block Park to Kingston		
	Point and on to the Town of	1	
	Ulster via the future Hudson		
1	Landing Promenade		



10.2.4:	Consistent with City-wide		
	recommendations for complete		
	streets, promote the conversion		
	of area roadways to a "complete		
	street."		
10.2.5:	Continue to permit and promote		
	additional cultural and museum		
	uses along the Strand		
Objective 10.3:	Encourage additional year-round		
•	retail, as well as event		
	programming		
10.3.1:	Promote additional use of		
	Rondout public recreational		
	facilities during cold-weather		1
	months, and encourage area		
	restaurants to participate		
Objective 10.4:	Promote recreational use and		
	working waterfronts utilizing		
	Kingston's many marinas and		
	deep water access for docking by		
	cruise ships and for boat yards		
Objective 10.5:	Protect the existing character of		
objective zolo:	the neighborhood.		
10.5.1:	Develop Design Guidelines for		
1010121	the Rondout		
10.5.2:	Implement a long-term solution		
	to odor and flooding problems at		
	the wastewater treatment plant		
Goal 11:	Encourage development of a		
	new Hudson Landing mixed-use		
	area consistent with the Hudson		
	Landing Design Manual		
Objective 11.1:	Promote construction of the first		
	phase of the proposed project		
Objective 11.2:	Construct public improvements		
	and public amenities of the		
	project		
11.2.1:	Promote a Waterfront Trail along		
	the Hudson River		
Objective 11.3:	Utilize the Hudson Landing		
e sjeether 12.0	Project as an example of how to		
	develop adjacent lands within		
	the Landing Core Area		
11.3.1:	Require any adjacent		
1. S. S. S.	development of land over 5		
	acres within the Landing Core		
	Area to either incorporate the		



Hudson Landing Regulating	
Design Manual or to produce a	
similar document to guide future	
 development	



# City of Kingston, New York **OPEN SPACE PLAN**





PREPARED FOR

The City of Kingston and the Kingston Conservation Advisory Council

This project has been funded in part by a grant from the New York State Environmental Protection Fund through the Hudson River Estuary Program of the New York State Department of Environmental Conservation

## CITY OF KINGSTON OPEN SPACE PLAN

**Mayor** Steven T. Noble

#### **Common Council**

Jeffrey Morell Reynolds Scott-Childress William Carey Patrick O'Reilly Andrea Shaut James L. Noble, Jr. Douglas Koop Rita Worthington Tony Davis Steven Schabot

#### **Kingston Conservation Advisory Council**

Julie Noble, Chair Emilie Hauser, Vice Chair Kevin McEvoy, Secretary Elizabeth Broad Lorraine Farina Lynn Johnson Casey Schwarz

#### Acknowledgements

Special thanks to the following people who contributed their valuable ideas and time to the plan:

Laura Heady (Hudson River Estuary Program) Greg Shaheen (Kingston Land Trust) Julia Farr (Kingston Land Trust)

Consultants Behan Planning and Design 112 Spring Street, Suite 305 Saratoga Springs, NY 12866 www.behanplanning.com Copyright ©2019 Behan Planning and Design. All Rights Reserved



## CITY OF KINGSTON OPEN SPACE PLAN

### TABLE OF CONTENTS

#### Chapter 1 - Introduction

• Overview	. 1
• Executive Summary	2
• What is an Open Space Plan?	4
• The Benefits of Open Space	6
• The Challenges of Open Space	. 10
• The Planning Process	11

#### Chapter 2 - Resource Inventory & Analysis

•	The Regional Context	. 17
•	The Natural Resources Inventory / Open Space Index	.18
•	Resource Scoring	22

#### Chapter 3 - Existing Policy & Laws

•	The City Comprehensive Plan	33
•	Ulster County Open Space Plan	.35
•	Zoning Code	35

#### Chapter 4 - The Open Space Vision

Priorities For Protection	41
• The Hudson River, Shoreline & Uplands	.41
• The Rondout Creek, Shoreline & Uplands	44
• The Esopus Creek, Shoreline & Uplands	46
Other Stream Corridors	46
• Neighborhood Parks & Open Spaces	48

#### TABLE OF CONTENTS (CONTINUED)

Urban Agriculture	. 49
• Kingston's Urban Forest	. 51
Open Space for Stormwater Management	. 53
• City-Wide Trail System	. 55
Kingston Open Space Vision Map	57
Implementation	59
Conclusion	. 62

APPENDIX A: Public Meeting Notes & Comments APPENDIX B: Natural Resource Scoring

#### **DOCUMENT REFERENCES**

- (1) Mark Correll et al. 1978. The Effects of Greenbelts on Residential Property Values: Some Findings on the Political Economy of Open Space. Land Economics, and Darryl F. Caputo. 1979. Open Space Pays: The Socioenvironomics of Open Space Preservation. Morristown, NJ Conservation Foundation. Land Economics.
- (2) American Farmland Trust. September 2016. Cost of Community Services fact Sheet. https://www.farmlandinfo.org/sites/default/files/ Cost\_of\_Community\_Services\_Studies\_AFT\_FIC\_201609.pdf
- (3) Margaret Bonner and Francis Gray. 2005. Cost of Community Services Study. Town of Rochester, NY.
- (4) New York State Hudson River Estuary Program. Climate Change in the Hudson Valley, A Summary for the Public. https://www.dec. ny.gov/docs/remediation\_hudson\_pdf/ccinthehvms.pdf
- (5) For this state-designated significant habitat, a habitat impairment test must be met for any activity that is subject to consistency review under federal and state laws, or under applicable local laws contained in an approved local waterfront revitalization program. If the proposed action is subject to consistency review, then the habitat protection policy applies, whether the proposed action is to occur within or outside the designated area. Additional information about significant coastal fish and wildlife habitats can be found at https://www.dos.ny.gov/opd/programs/consistency/scfwhabitats.html
- (6) Riparian came to English from the same source that gave us "river" the Latin riparius, a noun deriving from ripa, meaning "bank" or "shore." "Riparian" refers to things that exist alongside a river (such as riparian wetlands, habitats, trees, etc.). Source https://www. merriam-webster.com/dictionary/riparian

#### ACRONYMS / ABBREVIATIONS

• C	٩C	Conservation	Advisory	Council	OF THE	City of	Kingston)

- GIS GEOGRAPHIC INFORMATION SYSTEM
- NRI NATURAL RESOURCES INVENTORY
- NYS New York State
- NYSDEC New York State Department of Environmental Conservation
- NYNHP New York Natural Heritage Program (of the NYSDEC)
- OPRHP OFFICE OF PARKS, RECREATION AND HISTORIC PRESERVATION (OF NYS)
- OSI OPEN SPACE INDEX
- PDR Purchase of Development Rights
- SAV SUBMERGED AQUATIC VEGETATION
- SBA SIGNIFICANT BIODIVERSITY AREA
- USACOE UNITED STATES ARMY CORPS OF ENGINEERS

## CHAPTER 1 INTRODUCTION

## **OVERVIEW**



n 2017, the City of Kingston and the Kingston Conservation Advisory Council (CAC) began the process of developing a Natural Resources Inventory and Open Space Index for the entire city. The goal of this data-collection effort was to better understand what natural resources existed in the city so that informed planning decisions could be made with regard to future growth and the conservation of these elements which are considered assets to the city. It is believed that this knowledge-based approach will not just help to protect the visual aesthetic quality of the city and inform local planning decisions, but also help to maintain clean drinking water, protect natural habitats, provide recreational opportunities and position the city to mitigate impacts from future climate change trends. The findings of this comprehensive work were then utilized as part of a public planning project to develop the City of Kingston Open Space Plan - this document - a strategy for the responsible stewardship of these important resources for future generations.

## **EXECUTIVE SUMMARY**

#### **OPEN SPACE VISION**

Kingston's open space system is an interconnected network of parks, paths and preserves that add to the quality of life in the city. The city and its rivers are intertwined in history—and this natural and cultural legacy includes both protected uplands and restored shoreline. Enhanced waterfront access and riparian habitats coupled with naturalized stormwater management systems create the foundation of Kingston's green infrastructure network. The city's comprehensive trail system connects revitalized and expanded parklands and other community recreation resources with local and regional destinations. Community gardens and expanded urban agricultural opportunities help connect people with nature. Kingston is celebrated as a "Tree City" by the Arbor Day Foundation, recognizing the importance of an urban tree canopy and improved care of Kingston's vital city trees. Together these open space resources provide a beautiful and healthy framework for Kingston's continued revitalization; yielding benefits to the quality of life and economic vitality for all who live, work, and play in our treasured city. Source: USEPA website www.epa.gov, Climate Change Basic Information, as it appeared on January 19, 2017.

he Open Space Plan for the City of Kingston, Ulster County, New York identifies the natural resources and related areas of the community that help to:

- Improve water quality
- Reduce flood damage
- Maintain habitats for wildlife
- Reduce noise pollution
- Improve air quality
- Enhance outdoor recreation opportunities
- Protect scenic resources
- Strengthen property values

Forming a foundation of the plan was an extensive Natural Resources Inventory (NRI) developed by dozens of dedicated volunteers, commissioners, consultants and generous stakeholder groups in 2017-2018 and documented in a report and mapping documents compiled by John Mickelson of Geospatial & Ecological Services. This comprehensive inventory included geophysical aspects (geology, terrain, etc.), land cover, urban forests and biotic systems, hydrological systems, recreation resources, historic and cultural resources, among others, and considered factors affecting the environment climate change and related effects such as increased flood risk.

Community input was sought throughout the planning process and in particular in review of the natural resources inventory, identifying conservation priorities and in creating an overall vision for an open space network in the city.

Three notable areas within the city which have significant natural resources include the coastal and upland region of the Hudson River, the coastal and upland area associated with the Rondout Creek and the lowlands and waterfront along the Esopus Creek. The plan recommends several actions to address resource conservation in these areas and includes conservation targets for those and other areas for implementation over the next 10 years:

- 5,000 additional linear feet of public access created along the Hudson;
- 500 additional acres of permanently protected land in the uplands along the Hudson;
- 1,000 new street trees planted;
- 5,000 additional linear feet of public access secured along the Rondout;
- 60 additional acres of permanently protected land in the uplands along the Rondout;
- 2,500 linear feet of compromised urban stream corridor restored to a more natural condition;
- 10 new community gardens established in city neighborhoods;
- 50 acres of farmland and natural areas protected along the Esopus;
- 1 new neighborhood park created in Midtown area

These are not unambitious goals and continued and expanded community partnerships will

be needed to achieve that which is envisioned. First and foremost, collaboration with willing landowners who share this conservation interest will be of great importance. As well, conservation partners like the Kingston Land Trust and Scenic Hudson are among the key players who can help the community advance its goals. Other nonprofits including the Hudson Valley YMCA and Riverkeeper, among others, have complementary programs and several county, state, and federal departments and agencies have programs that match well to the projects and actions needed to implement Kingston's Open Space Plan. City departments and agencies and the elected leadership will all continue to be important to the advancement of the plan.

It is important to recognize that this plan is visionary and conceptual in nature—its implementation will require subsequent technical work in terms of feasibility studies and establishment of priority sites for protection; initiation of more



*Figure 1.* Young citizens helping establish conservation priorities.

detailed, project-specific planning and design; and development of program-wide and project-specific financing strategies. By advancing the open space conservation targets described in this plan into projects that are implemented, the quality of life for Kingston's citizens will be enhanced with benefits that will continue in perpetuity for both current and future generations. We hope that you participate in these very important activities months ahead.

## WHAT IS AN OPEN SPACE PLAN?

An open space plan is a document which outlines the desired goals for the future preservation and enhancement of both the natural and man-made resources which are important to the quality of life in a community. While many people often think of open space simply as farm fields, wetlands or attractive scenery, it is not limited to that. Open space in this sense can include important historic sites or structures; cultural attractions which draw tourists; underground water sources; and public recreation areas such as parks, beaches and gardens. Even downtown streetscapes—the public realm in which people work, play and meet in a city—are an essential component of our community open space. These features contribute to the beauty of our neighborhoods, our health and our overall quality of life. These factors, in turn, contribute to the economic health of the community as well.

It is important for a community to have a plan for the preservation of these resources in much the same way as any family saves for their children's education or their retirement—they are an investment in our future. As populations grow and new development occurs, open space resources are often lost over time. Taking a look at the long-term picture, it makes sense to identify what is most important to us so that steps can be taken to preserve or enhance these resources for our grandchildren. An open space plan is the strategy to do just that.

The forested areas, rivers, wetlands and other natural resources within the City of Kingston are all part of a system. Ideally, this system must remain balanced and relatively unbroken in order to function properly as a water filtration system or wildlife habitat, but this does not mean that every acre must remain forever untouched. There are many different land uses and land development strategies which can allow for continued growth and economic development while still protecting open space. For example, conservation "cluster" development and development transfer strategies can help to keep sensitive lands



Figure 2. Ulster County Open Space Plan - Resources Map.

open while allowing denser development elsewhere. Likewise, outdoor recreation and agriculture also help to promote tourism and economic activity while protecting the land.

Unlike the more rural towns and villages of surrounding Ulster County, Kingston is a bustling riverfront city. Because of this, there is relatively little land area today which remains undeveloped compared to the surrounding communities. Currently, the city has approximately 7% of its total land area devoted

to protected open space. This lags behind a majority of other municipalities in the county, yet is still notable considering its urban industrial history. Today, with relatively little natural open space and forests left to maintain, it is important as ever to identify the areas which should be protected or enhanced. This plan will help to identify the resources here in Kingston which contribute to the health, well-being and quality of life of the community, and help to provide a strategy for the city to ensure that it remains healthy for future generations.

Municipality	Total Acreage	Protected Open Space Acreage	% In Protected Open Space
Town of Shandaken	79,781	55,739	70%
Town of Denning	64,932	43,487	67%
Town of Hardenburgh	51,189	27,918	55%
Town of Olive	42,045	17,830	42%
Town of Kingston	4,772	1,764	37%
Town of Wawarsing	84,971	26,701	31%
Total for Ulster County	737,599	227,434	31%
Town of Hurley	22,649	6,837	30%
Town of Rochester	57,109	16,296	29%
Town of Woodstock	43,818	12,803	29%
Village of Ellenville	1,231	147	12%
Town of Gardiner	28,418	3,184	11%
Town of New Paltz	20,707	2,299	11%
Town of Rosendale	12,738	1,413	11%
Town of Marbletown	35,669	3,163	9%
Village of Saugerties	1,437	118	8%
City of Kingston	5,625	381	7%
Town of Saugerties	36,286	2,307	6%
Town of Esopus	26,868	1,444	5%
Town of Shawangunk	36,286	1,544	5%
Village of New Paltz	1,088	57	5%
Town of Lloyd	21,357	851	4%
Town of Ulster	18,774	504	3%
Town of Marlborough	16,993	299	2%
Town of Plattekill	22,856	348	2%

#### Figure 3. Permanently Protected Open Space in Ulster County

Source: Ulster County Open Space Plan; Catskill Center for Conservation and Development and Open Space Institute, 2006

Open natural spaces such as forests, rivers, fields and wetlands contribute in many different ways to our health and quality of life, which is why having a management plan for them is so important. While many people can appreciate the obvious visual benefits of beautiful scenery, open space can also help to improve our communities in many other ways which are not readily visible.

#### **Property Values**

Having the natural landscape to provide a counter-balance to the built environment helps to strengthen and increase local property values, as it can often provide a more visually appealing setting. This is especially true with preserved lands which cannot be developed. If a prospective buyer knows that the lands adjacent to them will remain undeveloped, they have much more certainty in what they are buying. Many economic studies have demonstrated that proximity to parks and greenbelts in more urban areas can increase nearby property values by as much as 15 - 20%.<sup>(1)</sup>



Figure 4. T.R. Gallo Waterfront Park

#### **Recreation and Tourism Dollars**

Tourism and recreation are an important part of any community, and having recreational opportunities which attract visitors and residents helps to provide money to local businesses. The Hudson River, Rondout and Esopus Creeks provide significant recreational and tourism potential, with waterfront activities, kayaking, marinas and docks which can be a draw for visitors. Supporting these assets is an investment in local businesses and the future.

#### **Reduced Tax Burden**

Development of land in any community has tax implications to provide additional services such as roads, police, fire, schools and utilities to the community. Studies conducted across the U.S. over the last 30 years on the impacts of different types of development have shown that for every dollar of tax revenue received, the municipality sometimes has to spend more to provide services in return. Residential development was found to be the most costly, requiring about \$1.16 in services for every tax dollar received. Farmland costs significantly less—generally requiring about \$0.37 per dollar of revenue, followed by commercial development at \$0.30.<sup>(2)</sup> Because the cost to service open space is so low, the combined costs of open space and commercial development was found to be around \$0.18 per tax dollar received in the Ulster County town of Rochester.<sup>(3)</sup> Open space helps to provide a balance to offset the high cost of residential services.

#### **Cleaner Water**

The conservation of open space helps to protect and enhance the water quality of both surface waters such as ponds and streams and sub-surface water sources. The natural riparian buffers along streams and the filtration function of wetlands and forests helps to purify water runoff from pollutants before it enters back into the local water system. This results in cleaner water downstream and underground in aquifers, and a reduced need to rely on costly filtration plants to generate clean drinking water.

#### **Reduced Flooding**

As communities develop, the additional roads, buildings and parking lots create impervious surfaces which prevent rain from being slowly absorbed into the ground and replenishing streams and the local water table. Instead, the water accumulates and becomes runoff, moving quickly across impervious surfaces where it collects pollutants and is eventually discharged in high volumes to storm drains and streams. This rapid flow of water contributes to flooding, and as more impervious surfaces are created, the more this effect is compounded. Open space areas conversely provide places for rain to be absorbed back into the ground naturally. Likewise, wetlands and floodplains provide stormwater storage areas which temporarily hold rain water and mitigate the flow into developed areas.

#### **Environmental Health**

Preservation of open space helps to support the functioning of natural ecological systems which local flora and wildlife rely on to survive, and from which human communities receive benefits called "ecosystem services." Maintaining large areas of unfragmented natural land provides important habitat and corridors for wildlife. The trees and plants which live in these areas helps to purify the air we breathe. A balanced natural system is important as degradation of certain plant or animal species can have a negative ripple effect on others.

#### **Agriculture & Food Supply**

Local agriculture and community farms help provide a reliable source of food and community gardens can provide locally-grown foods at low cost. Having a local food source is important not just for security but also helps to reduce the amount of energy spent transporting goods long distances to national grocery chains. Having fresh-picked, nutritious foods in your neighborhood—and learning how to grow them—is an important consideration and provides us with a connection to our foods when we know where they came from.

#### Human Health & Quality of Life

Outdoor parks, playgrounds and trails all provide recreational opportunities where walking, running or hiking contribute to healthy living and exercise. A community which has access to these amenities is more likely to take advantage of them, contributing to the health of the community. Likewise, the more access they have, the more likely they are to use them. And while many people think of open space as large forested areas or parks, in more urban communities these can take many other forms such as community gardens, pocket parks and corner playgrounds. Even a consistent planting of mature street trees—which often go unnoticed by many people as the general backdrop scenery of a street have a profound impact on the landscape and our



**Figure 5.** Kingston's stockade district is graced with mature street trees, which greatly contribute to the mood and character of the neighborhood. If these trees were to be taken away, the street would have a very different feel, and likely lower property values.

health. Such trees provide a regular repository of shade on hot summer days, and provide fresh oxygen in cities where air quality is often lower. They also provide welcome scenery and relief from the paved urban hardscape and make the city a more inviting place to live and work.

#### **Climate Change Resiliency**

The effects of climate change are anticipated to be felt locally in the coming decades, and proper open space planning provides us the opportunity to be better prepared for it. As a community bordering three rivers, Kingston will likely see the effects of rising water levels and flooding, along with rising temperatures, extreme weather, and the spread of invasive species. Knowing in advance what changes will likely occur provides us the opportunity to prepare for them - a process known as 'climate resiliency.'

The NYSDEC's Hudson River Estuary Program notes the following expected changes and risks associated with climate change over the coming decades: <sup>(4)</sup>

- Heat waves becoming more frequent and lasting longer, with the number of summer days exceeding 90 degrees Fahrenheit doubling by the year 2020, and quadrupling by 2050.
- Precipitation becoming more varied and extreme, with potential for shortterm droughts and heavier rainfall events. Today's "100-year flood" is expected to become 50% more likely by 2020.
- Since 1900, sea level in the lower Hudson River has risen 15 inches. It is projected to rise another nine to 27 inches by 2050, increasing flooding in coastal areas.
- Invasive species and nuisance plants will thrive under elevated atmospheric CO2 levels, making them spread faster and harder to contain.

#### WHAT IS CLIMATE CHANGE?

Climate change refers to any significant change in the measures of climate lasting for an extended period of time. In other words, climate change includes major changes in temperature, precipitation, or wind patterns, among other effects, that occur over several decades or longer.

- Humans are largely responsible for recent climate change. Over the past century, human activities have released large amounts of carbon dioxide and other greenhouse gases into the atmosphere.
- The majority of greenhouse gases come from burning fossil fuels to produce energy, although deforestation, industrial processes, and some agricultural practices also emit gases into the atmosphere.
- Greenhouse gases act like a blanket around Earth, trapping energy in the atmosphere and causing it to warm. This phenomenon is called the greenhouse effect and is natural and necessary to support life on Earth. However, the buildup of greenhouse gases can change Earth's climate and result in dangerous effects to human health and welfare and to ecosystems.

Source: USEPA website www.epa.gov, Climate Change Basic Information, as it appeared on January 19, 2017.

Some actions to mitigate adverse impacts of climate change include: Planting more trees in the city to provide shade and clean air; conserving wetlands and forests to help manage stormwater, recharge groundwater and reduce flooding; conserving land in floodplains and riparian areas to reduce damage from storms and serve as natural flood-storage areas. Avoiding the development of these areas now prevents flood damage to future investments and maintains flood storage potential that help keeps surrounding areas from being inundated.

## THE CHALLENGES OF OPEN SPACE

Maintaining open natural space also presents challenges, as finding the desired balance between preservation and development often raises questions about the true value of property, property owners' rights to develop it, and the municipal income lost from taxes.

#### Population Growth vs. Development Style

In a newly-established or growing town, the single largest threat to open space is typically the population growth. The City of Kingston is a well-established city which has already been developed over many decades, and as such has a relatively low or steady population growth compared to many new towns. This however should not mean that there is no threat. The threat of land development more often depends on the type of development which is trending. Compact "traditional" development is a much more efficient use of land, while contemporary "sprawl" eats up available undeveloped land area at a much higher rate. The historic development styles of our past are still giving way to the convenience of suburban parking lots and big box stores, where the more rural areas outside of the city center are now in highest demand. Cities such as Kingston have already developed much of their "developable" land years ago, and often times the land which still remains today exists only because it has more difficult terrain, or is not as conveniently located. The remaining open space here—like in cities all over the country—will continue to be developed as the local options become fewer and higher-value targets. However proper planning now will help to ensure that these remaining areas can still be better preserved.



Figure 6. The intersection of Broadway and Brewster Street.

## THE PLANNING PROCESS

#### The Process of Developing this Plan

In 2018, Behan Planning and Design—a land-use planning consulting firm based in Saratoga Springs was selected to assist the City of Kingston with the preparation of the open space plan. The plan was overseen by the seven-member Kingston Conservation Advisory Council (CAC), who met regularly every month to review information and coordinate decisions with the consulting team. The mission statement of the CAC is: *Ensure the conservation of the City of Kingston's natural resources and the enhancement and protection of its environment while fostering unified action on environmental matters.* 

Among other regular duties, the CAC was responsible for overseeing the successful evolution of all of the information developed in the natural resource inventory into a clear and concise open space plan which would help guide future land use decisions in the city. In order to do this, it was important that the public be involved in the decision making process and have a voice for ideas and concerns.

The CAC hosted a public informational meeting on June 22, 2018 to present the findings of the Natural Resource Inventory (NRI), and formally announce the beginning of the open space planning process. Approximately 50 people attended this meeting, and all were encouraged to sign up for future meeting announcements.

On September 25, 2018, the first public workshop was held at the Kingston Library to develop open space visioning ideas. This workshop was open to the public, with specific stakeholders directly invited, including those who signed-up at the informational meeting and those who owned significant tracts of vacant land within the city. Over 40 people attended this workshop, which included table discussions with aerial maps and resource prioritization exercises. The resource prioritization exercises asked participants to "vote" for the preservation of different resources by spending an allotted number of stickers on different categories.



*Figure 7.* Participants at each workshop table were invited to draw on maps to share their ideas for conservation, recreation and other community enhancements.

#### Figure 8. Resource Prioritization Results

Local Resource to Protect / Enhance	Total Score
Street Trees & Streetscapes	87
Trails & Bike-Hike Paths	77
Parks & Recreation Areas	57
Hudson River Shoreline	57
Urban Agriculture	51
Esopus & Rondout Creeks	49
Open Fields & Forested Areas	46
Historic & Cultural Sites	45
Wetlands, Ponds & Streams	36
Scenic Views	36

## THE PLANNING PROCESS

### A SAMPLING OF ATTENDEES' IDEAS FROM THE SEPTEMBER PUBLIC VISIONING WORKSHOP

#### **Conservation & City Enhancements**

- Protection of the Esopus Creek floodplain.
- Preservation of the undeveloped lands west of the railroad tracks, in the vicinity of Wilbur Ave., Chapel St., and Mason Hill Road.
- Preservation of undeveloped lands in southwest area of the city, upland from the Rondout Creek.
- Kingston Plaza upgrades sidewalk connections to surrounding areas and more greenspace / sustainable stormwater solutions.
- > Uncover or "daylight" buried streams such as Tannery Brook / Twaalfskill.
- Redeveloped commercial properties could incorporate more greenspace, softer landscaping in lieu of pavement.
- >>> Support of urban agriculture with more community gardens.
- Protection of water quality from combined Hudson River sewer overflows, turbidity from Esopus upstream impoundment operations.

#### **New Recreation Opportunities**

- Riverfront promenade along the Hudson River.
- ≈ Removal of debris from Esopus Creek to allow paddling/kayaking.
- > Bringing back Clearwater Park and Lawton Park.
- >> More playgrounds, pocket parks, street trees in midtown areas of the city.
- ≈ Kayak launches or public access on Esopus Creek on Kingston side.
- ➢ Pocket parks along trails such as Greenline, Wallkill Valley Rail Trail, Empire State Trail.
- ➢ Academy Green upgrades.
- >> Safe pedestrian crossing of active railroad and sound buffers.
- Additional marina/dock space along Rondout.

### THE PLANNING PROCESS

After the workshop, a public comment period was provided where people could submit additional ideas and considerations to the CAC. A highlight of some of the ideas which came out of that meeting are presented on the next page. (A full copy of the notes and written public comments collected at this workshop is provided in the Appendix.)

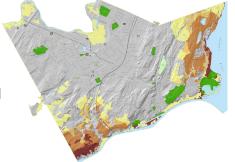
The input gathered from this meeting was used to begin defining goals and strategies for the open space plan. Not surprisingly, the public provided a wide variety of suggestions on many facets of recreation and open space protection. It was important to review these ideas, and determine what needed to be incorporated into the plan. The CAC and consultants met to review the summary material from the workshop and discuss the potential projects or efforts which were derived from the public input. A review was also conducted to determine if there were additional considerations which should be incorporated into the plan.

As part of this review, a series of resource-analysis "heat maps" were developed in GIS (Geographic Information Systems) using the data from the NRI, which looked at the geographic location of various natural and cultural resources found throughout the city. The CAC, using some

of the resource prioritization input from the first public workshop, developed a scoring system for each of the various resources. Areas where more of these resources overlapped received a higher score. This allowed the CAC to visualize what geographic lands were more important or sensitive to development. When combined, the Figure 9. An example of one of the GIS "Heat overall maps were used to identify priority areas for conservation.

The resulting heat maps and ideas collected at the first public

meeting were then used to develop preliminary recommendations for discussion. Areas of the city which contained overlapping priority resources were considered for different conservation approaches, as well as potential community improvement projects. At this point, it was important to bring the discussion back to the public to get their feedback on these ideas and help determine what resources, efforts



Map" analysis, showing areas of the city *most vulnerable to trending climate change* impacts. Multiple maps were developed for different topics and then combined together to identify the priority areas of the city for conservation.

#### **SUMMER 2018**

### IDENTIFY NATURAL RESOURCES

#### PUBLIC WORKSHOP September 2018

DETERMINE WHAT IS IMPORTANT

#### Fall 2018 / Winter 2019

### IDENTIFY PROJECTS

#### PUBLIC WORKSHOP Spring 2019

#### REVIEW COMMUNITY PRIORITIES

#### **SUMMER 2019**


#### FINALIZE PLAN

#### City of Kingston Open Space Plan - Introduction

## THE PLANNING PROCESS



*Figure 10.* Participants at the open space workshop utilized a series of table maps to draw out ideas and identify areas for future recreation and preservation.



**Figure 11.** Participants at the open space workshop were asked to vote for categories of different local resources they would most like to see enhanced or protected using a series of voting stickers (Photo: Susan Hereth). Below: Draft Open Space Plan presentation May 2019 (Photo: City of Kingston).



and projects should be given priority. This would assist the city with general guidance on the best short and long-term implementation goals, and develop a timeline for implementation.

In May of 2019, the draft Open Space Plan was presented to the public at City Hall. The goal of this presentation was to review the major findings and recommendations of the plan and confirm that local residents and city leaders agreed with the direction and specific details of the planning document.

John Mickelson, the author of the Natural Resource Inventory, joined Laura Heady of the Department of Environmental Control in speaking about the findings of the Natural Resource Inventory which was used as the foundation for this plan. Greg Shaheen of the Kingston Land Trust also spoke about conservation techniques for future trails and land management.

The presentation included a recap of the major concerns identified in the plan, including coastal flooding, invasive species management, brownfield redevelopment, pollution and shoreline habitat. A draft vision statement was shared for discussion, as well as a summary of the proposed "10-year goals" for the City of Kingston which covered the topics of the Hudson River shoreline, Rondout Creek corridor, Esopus Creek corridor, community gardens, neighborhood parks, street trees, trail connections, farmland, and restoration of stream corridors. (*A full copy of the notes collected at that meeting is provided in the Appendix*.)

At the conclusion of the presentation, it was noted that a public comment period would be left open until June 14th for any additional comments and questions. The public comments from this presentation and draft review were then used to help finalize the plan.

# **CHAPTER 2** RESOURCE INVENTORY AND ANALYSIS

## THE REGIONAL CONTEXT

HARDENBURGH

he City of Kingston, bounded on the north and south by major tributaries to the Hudson River, was a logical location for the only city in Ulster County to develop. Two of the three major waterways in the county—the Esopus and Rondout Creeks—collect their watershed rainwater and transport it downstream to the east side of the city in the Hudson River. The Esopus Creek, traveling through the

mountains from the Ashokan Reservoir, today is the primary source of drinking water for New York City. These waters, once important decades ago for travel and the transport of merchandise, continue to be important today as a source of drinking water and recreation. (The residents of Kingston now get their drinking water from Cooper Lake, miles upstream in Woodstock.) Along with water, the Catskill Mountains to the west provide recreation, tourism, untamed open space and many other natural resources which are important to the area's economy and quality of life.

With these many essential and valued resources, it is prudent to protect

certain lands and features as protected open space. Protected open space is any public or private land permanently protected from development, such as forest preserves, dedicated parkland, parkways, and nature preserves. In developed areas such as cities, protected open spaces can include parks, cemeteries vegetated buffer strips, historic sites, and even setbacks on private property.

The distribution of protected open space varies widely across the county. Although as much as 30% of Ulster County is made up of protected open space, a majority of this land is located in the western regions concentrated around the Catskill Mountains. The eastern region of the county has significantly less protection, despite a prevalence of wetlands and consolidated aquifers. As the only city in the county, and a hub of activity along the north-south I-87 corridor, the City of Kingston faces much different development pressures and threats than the more



OLIVE

WOODSTOCK

MARBLETOW

HURLEY

SHANDAKE

DENNING

SAUGERTIES

ULST

V. SAUGER



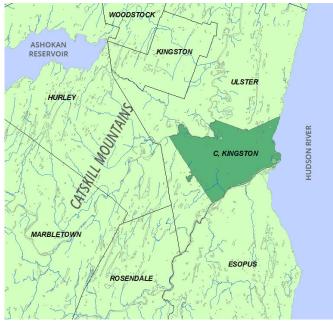


Figure 13. The City of Kingston and surrounding environs.


#### Natural Resources Inventory (NRI) and Open Space Index (OSI)

The Natural Resources Inventory was compiled in 2018 through Estuary Grant funding, and is an established foundation for this open space plan. Through the diligent work and contributions of dozens of dedicated staff, volunteers, commissioners, consultants and generous stakeholder groups, a wide array of data, reports, maps, and topical and spatial information has been assembled into a Natural Resources Inventory (NRI) and an Open Space Index by the city with the Kingston Conservation Advisory Council (CAC) working with consultant John Mickelson of Geospatial & Ecological Services. This work was completed in 2018, and provided an essential foundation for the preparation of this open space plan. It will also continue to serve as an information base for other future planning initiatives and decisions which will help conserve the city's natural resources.

Designed to be user-friendly and compatible with modern geospatial technologies (e.g. Google Earth), Kingston's NRI provides powerful, simple and free spatial tools for easy access by all. A broad array of natural resource, cultural and open space features are included: biophysical resources (geology, soils, and terrain), hydrological resources (water and aquatic habitats), biological resources (vegetation, habitats, flora, and fauna), recreational resources, urban agriculture, historical and cultural resources, scenic resources and climate.

The Open Space Index provides a breakout of some 20 important natural resource and open space variables, summarized using tax parcels as the unit of analysis. The various geographic information system (GIS) layers will greatly enhance current and future mapping in the city and ensure that GIS operators will have easy access to the comprehensive map library. To augment and expand the utility of these primary aids, the vast majority of layers that went into constructing each map were converted to KML format, for use within Google Earth. Natural resource and open space categories were organized into groups as a method for presenting and discussing both the open space (cultural) and the natural and biotic elements in the NRI process. The general organization of the NRI is listed in the sidebar to the right.

#### **Natural Resource Inventory**



<u>GEOPHYSICAL</u> Geology, Soils, Terrain

LAND COVER AND BIOTIC SYSTEMS Land Cover, Habitat Studies

<u>URBAN FOREST</u> Resources, Stresses and Threats

<u>HYDROLOGICAL SYSTEMS</u> Hudson River, Rondout Creek, Esopus Creek, Riparian Zones, Surface Ponds, Human Drinking Water Supply, Stresses and Threats

FLORA AND FAUNA Resources, Stresses and Threats

RECREATIONAL RESOURCES Resources, Stresses and Threats

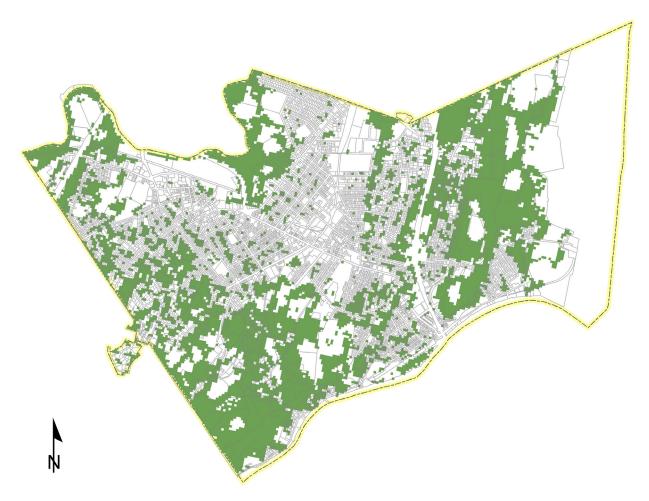
<u>URBAN AGRICULTURE</u> Resources, Stresses and Threats

HISTORIC AND CULTURAL Resources, Stresses and Threats

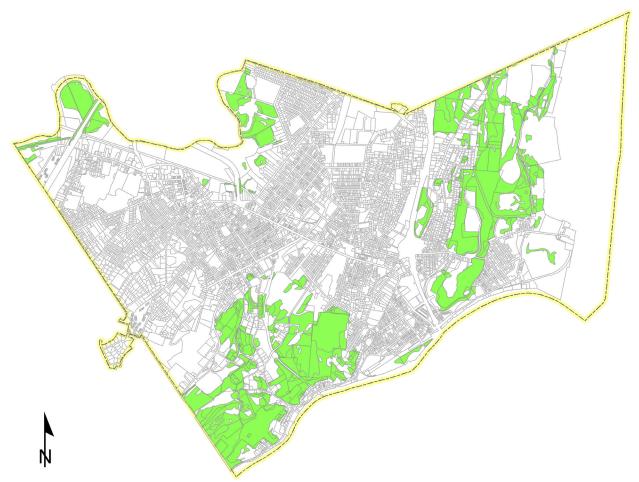
CLIMATE AND POTENTIAL ENVIRONMENTAL CHANGES

It is not surprising that many of the high-value terrestrial biodiversity resources identified in the NRI fall within three large natural areas remaining in Kingston. The first falls within the coastal and upland regions adjacent to the Hudson River shoreline. The second area contains the floodplain forests, riparian zones, marshes and adjacent grasslands along the Esopus Creek. The third area includes the large forested areas within the southwestern corner of Kingston, within the Twaalfskill Basin. The Hudson River and the Rondout Creek contain much of the rare, endangered and special concern species. Fisheries here are also very regionally significant both from an ecological as well as a recreational perspective.

At a more detailed level, the NRI identifies a comprehensive array of important natural resources, some of which are illustrated below in maps for reference. The interested reader is encouraged to view the full report—which can be found at www.kingston-ny.gov/nri—and the associated digital maps for a more complete picture of these important local natural systems. The data from this comprehensive NRI/Open Space Index was used to help establish priority areas for conservation identified later in this plan. See page 22 - Scoring the Resources.



*Figure 14.* FOREST COVER - NRI map indicating the current geographic extents of the urban forest canopy within the City of Kingston. This measurement included area with 40% or more of tree canopy coverage.



**Figure 15.** BIOLOGICALLY IMPORTANT TERRESTRIAL AREAS - NRI map indicating the current geographic extents of known terrestrial (non-aquatic) biological habitats. Biologically important areas are defined as those found to contain significant and valuable habitat, plant and/or animal species, biodiversity features or ecological functions. Maintaining contiguous (non-fragmented) natural habitat areas is important for the breeding and survival of local animal life. For the purposes of mapping analysis, aquatic habitats were identified separately.

The overarching results of the NRI analysis found that a large majority of the high-value terrestrial biodiversity within the city was generally found in three large clusters around the urban center: the coastal and upland regions to the east along the Hudson River; the coastal and upland regions along the Rondout Creek to the south; and the floodplain forests, riparian zones, marshes and grasslands along the Esopus Creek to the north. Overall, the Hudson River and the Rondout Creek together were responsible for much of the rare, endangered or special concern species which were identified.

The NRI noted in the executive summary that these findings aligned very closely with those of previous habitat studies conducted by the New York State Department of Environmental Conservation (NYSDEC) and Hudsonia, Ltd., a not-for-profit institute for environmental research and education. (City of Kingston, NY Natural Resources Inventory 2018. Appendix F, Section 1. Species Tables from: 2014 Natural Areas and Wildlife in Your Community: A Habitat Summary Prepared for the City of Kingston - May 2014. NYSDEC L. Heady)

Using the findings of this NRI, an Open Space Index (OSI) was developed. The OSI database gives the city the ability to identify—by individual tax parcel—the presence and size of select natural resources. This is an important tool which can be utilized to identify the potential impact to important conservation features at the earliest stages of development review, giving land-use and design review boards (including but not limited to the Kingston Planning Board, Landmark Commission, Heritage Kingston Committee), as well as applicants, knowledge of sensitive features on-site. It is the hope of

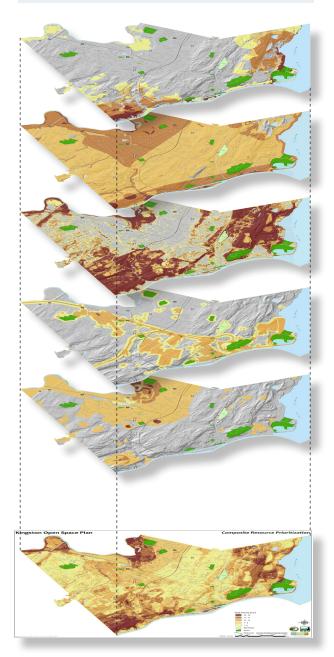


*Figure 16. RIPARIAN BUFFER AREAS - NRI map indicating the current geographic extents of riparian areas alongside streams, creeks and other watercourses. Natural riparian areas help to catch and filter out pollutants and trash from stormwater before they get back into the water, helping to preserve local water quality.* 

the city that this tool will be used to locate sensitive conservation features on a site or nearby before detailed engineering plans are developed, reducing design costs to applicants and protecting natural features.

**Next Step - Developing The Open Space Plan.** The detailed geographic data compiled from the NRI was then carried forward to be used in the development of this open space plan. By combining the findings of all of the different resource layers developed in the NRI, it is possible to assign them relative value scores, and then visualize how these scores add together when all of the resource maps are overlayed on top of each other. Using this method, it is possible to develop resource "heat maps"

### The Mapping Analysis



**Figure 17.** IDENTIFYING PRIORITY AREAS - Each of the individual natural resource categories scored and mapped, showing higher-value (higher-scoring) resources as increasingly darker areas on the map. All of the different resource map scores are then overlayed together into a composite map of all natural resources in the city. This composite map illustrates the areas where there is an overlap of multiple high-value resources, which is used to identify priority areas for conservation.

which show the highest-scoring areas which would be priorities for future conservation, as illustrated on the next page. This mapping analysis method provides us with a sound and data-driven guide to making future land conservation decisions.

**Scoring the Resources.** In the winter of 2018-2019 the Kingston Conservation Advisory Council reviewed the data compiled during the NRI and worked to develop and refine a scoring system which could be applied to the mapping. Since some resources are considered to be of higher value than others, it was important to develop a relative scale within each category. For example, among the various water resources found in the city, NYSDEC regulated wetland and vernal pools areas were assigned three points, while other wetlands were assigned two points. Likewise, higherclassification streams were assigned more points than lower class streams, and buffer areas immediately adjacent to resources were generally assigned higher values than those further away. This point method allowed for a logical and fine-grained approach to looking at the relative value of prioritization. The complete listing of all assigned point values for each type of resource can be found in the Appendix.

Using Geographic information System (GIS) software, the values of each feature were then scored within each category to provide the relative scale of priority. The categories were:

*Water Resources* (wetlands, hydric soils, riparian buffers, surface waters, streams, soil permeability, unconfined aquifers, flood plains and vernal pools)

*Ecological Resources* (terrestrial habitat, aquatic habitat, terrestrial corridors, tree canopy, sub aquatic vegetation, steep slopes)

Cultural & Recreation Resources (historic and cultural sites, existing parks, existing and planned trails)

*Agricultural Resources* (active farmland, community gardens, farmland soils, agricultural land within 200 feet of waterways, agricultural buffers)

*Climate Resiliency* (areas of climate resilient landscape and features, based on results from The Nature Conservancy analysis and Scenic Hudson SLAMM tidal wetland data, projected sea level rise).

The results of this GIS analysis provided maps illustrating the high and low scoring areas within each category. It is important to note that each category is initially scored only against itself first—to identify the highest scoring resources within that category—before the results of all categories are combined together. This is done specifically to avoid the pitfalls of trying to compare the importance of a particular wetland up against the merits of a specific historic site, an apples-to-oranges comparison. The resulting heat map for each category then gives us a visual illustration of the most important areas within each category, as shown in the individual maps on the following pages.

### The Composite Map

The results of these individual category maps are then later compiled together into a composite map which overlays all of the categories together. The composite map, shown below and on page 29, illustrates the areas in the city where there is an overlap of multiple high-value resources from multiple categories, shown in increasingly darker shades of orange and brown.

As can be seen in the map, there are notable concentrations of overlapping priority resources found in three areas of the city: the eastern shore along the Hudson River and associated upland areas; the southern corner along the Rondout and associated upland areas; and along the northwestern border along the Esopus Creek corridor. The results of this composite map were utilized to identify the high priority areas for conservation within the city.

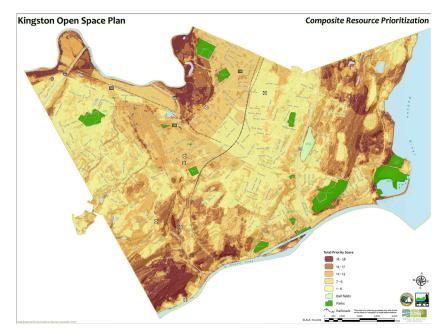
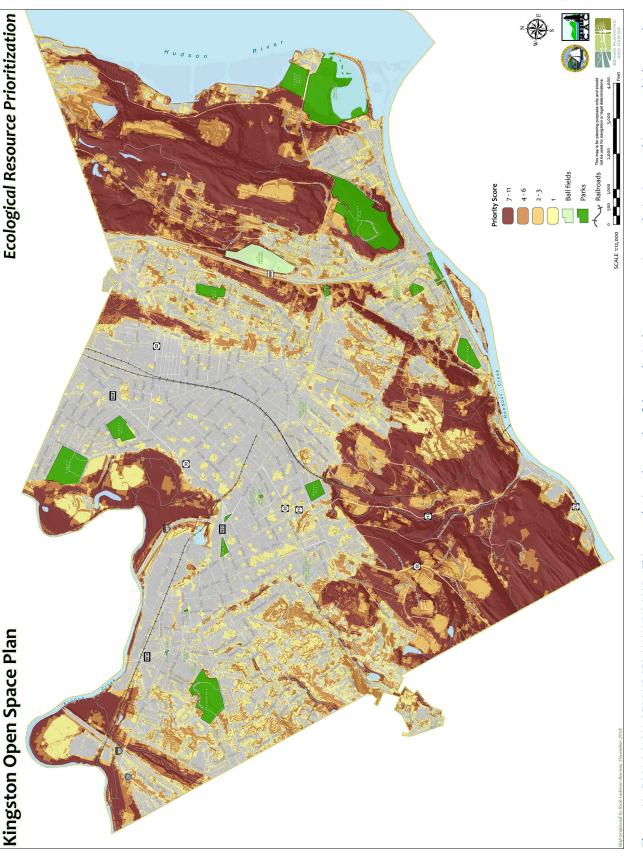
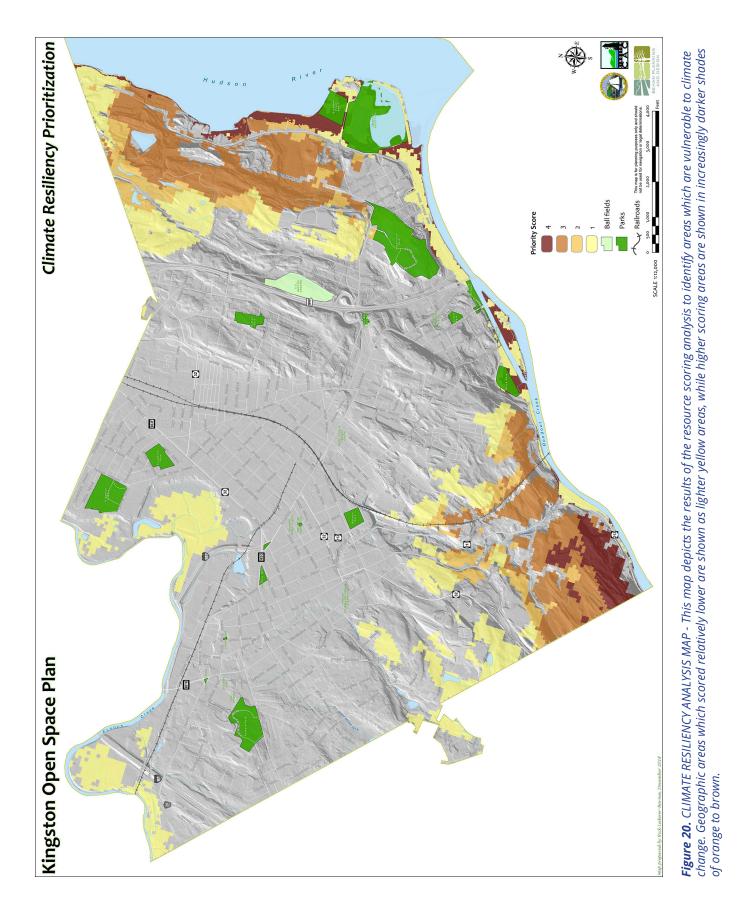
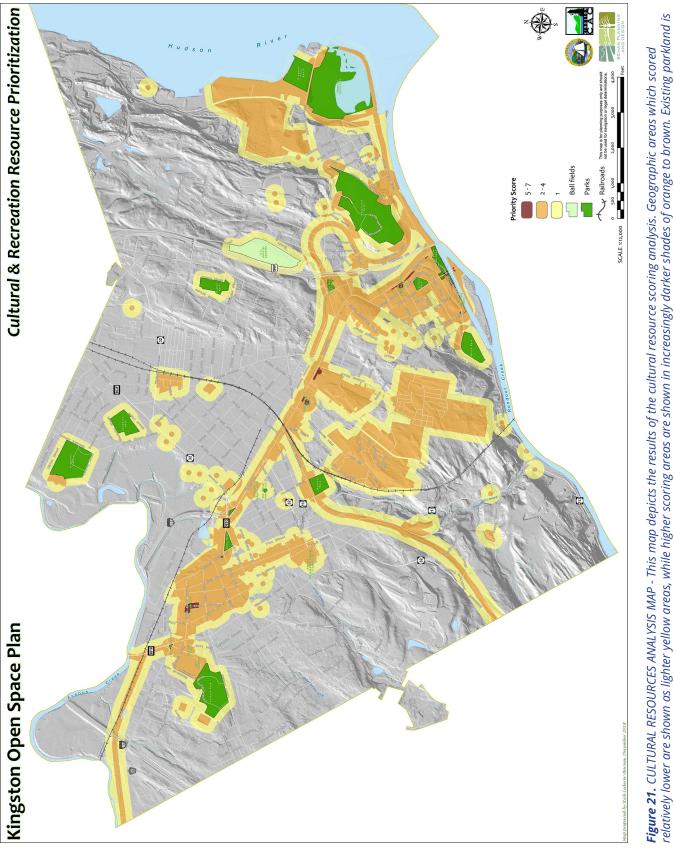


Figure 18. COMBINED COMPOSITE MAP - See page 29 for larger detail view.

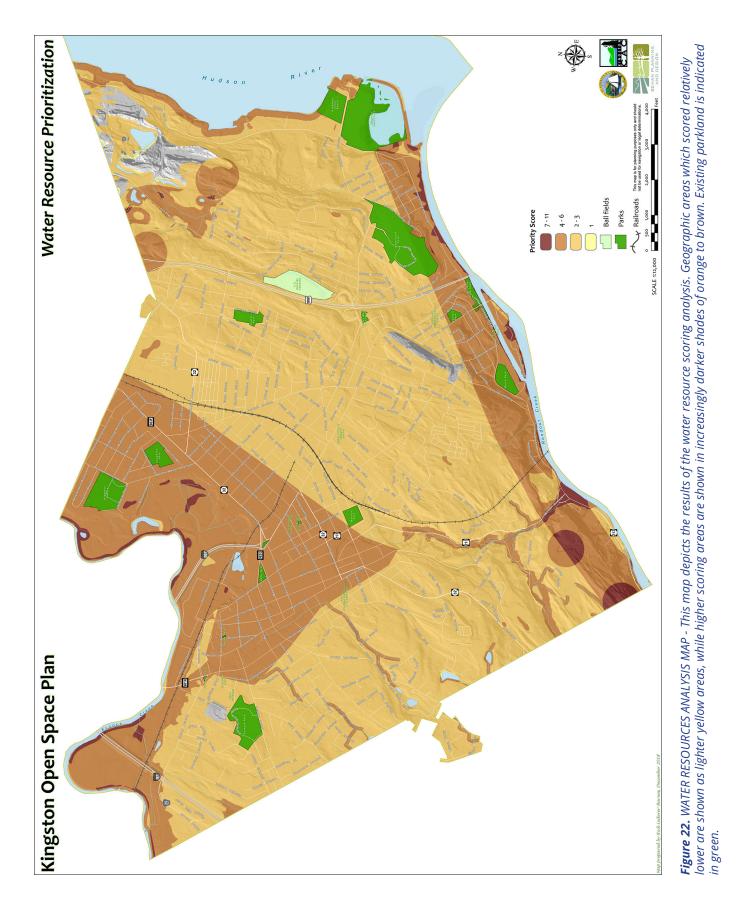


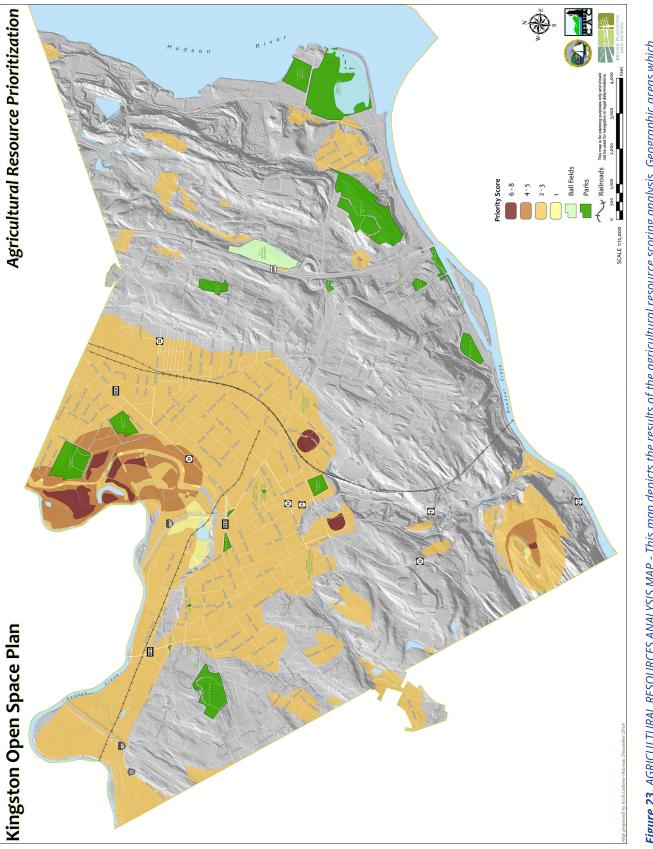




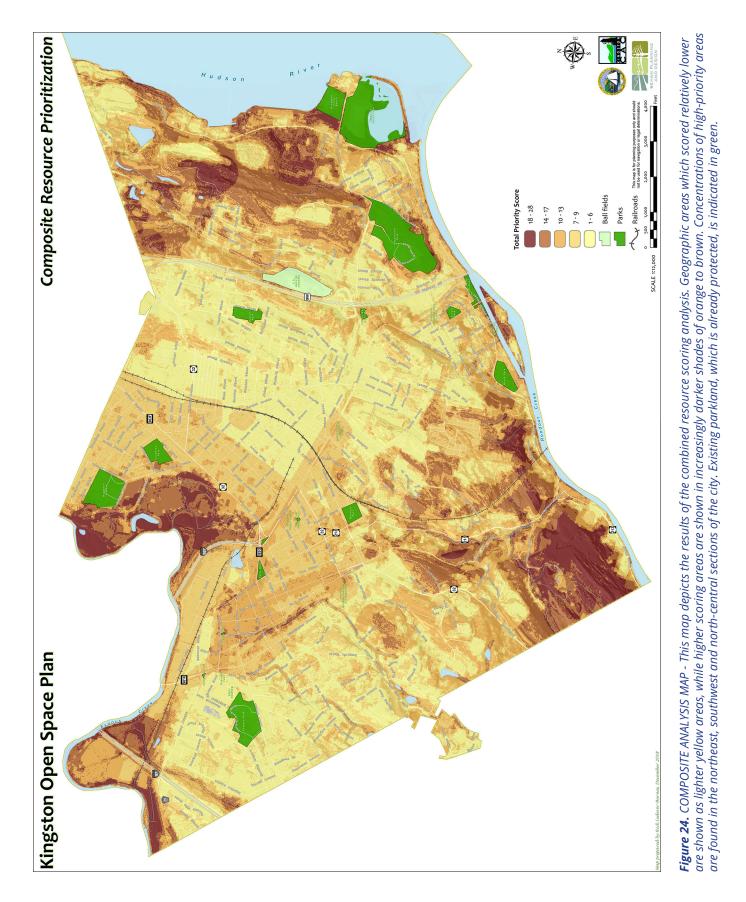


indicated in green.





scored relatively lower are shown as lighter yellow areas, while higher scoring areas are shown in increasingly darker shades of orange to brown. Existing Figure 23. AGRICULTURAL RESOURCES ANALYSIS MAP - This map depicts the results of the agricultural resource scoring analysis. Geographic areas which parkland is indicated in green.



# CHAPTER 3 EXISTING POLICY & LAWS

Every municipality is guided by official policies and laws which shape the future direction of the community. In terms of land use and future growth, these most often take the form of comprehensive plans and zoning ordinances. Together, these documents define —and sometimes dictate—exactly how future growth can be allowed to occur. However, they are often out of date and may not always align with the goals and recommendations of a newly developed open space plan. This section looks at existing policies, plans and laws which relate to the City of Kingston to identify areas where they support the findings of this plan, or areas where they may be in conflict and should be updated.

#### **Comprehensive Plan - Kingston 2025**

The City of Kingston's comprehensive plan—*Kingston 2025*—was completed in 2016 and includes open space conservation as a key program element. Some of the planning principles outlined in the comprehensive plan which most relate to open space conservation include:

- It is preferable to focus future development on lands in existing developed areas (in-fill), and in obsolete heavy commercial and industrial areas (brownfields) than on virgin undeveloped land (greenfields);
- Recreational offerings must be diverse and robust including both public and private and indoor and outdoor options;
- Land use planning must not only consider existing physically and environmentally constrained land, but also land that may be constrained in the future due to rising sea level and global climate change;
- Conservation of open space and sensitive habitat is as crucial as development of those areas that are well suited to use of land;
- Sustainable approaches to stormwater management (green infrastructure like green roofs, rain gardens, porous pavement and landscaped swales) are preferable as being more efficient and less prone to failure.




Figure 25. City of Kingston Comprehensive Plan

City of Kingston Open Space Plan - Existing Policy & Laws

Many of the goals expressed in the comprehensive plan are also supportive of open space conservation, including the following objectives:

**Objective 1.2:** Promote sustainable practices and green technologies be incorporated in any proposed redevelopment consistent with Climate Smart Communities Certification Program.

**Objective 1.3:** Promote urban agriculture as a sustainable practice as a part of local and regional food systems change, with a focus on Midtown.

**Objective 2.5:** Promote social interaction through the provision of neighborhood gardens, community gardens, parks and other open spaces.

**Objective 3.1:** Promote open space preservation throughout the city, but especially in outlying areas.

**Objective 3.2:** Identify and protect scenic views as seen from roadsides, parks, waterfronts, and other areas frequented by the public.

**Objective 3.2.1:** Support the City's Tree Commission's efforts to ensure the sustainable management of the city's trees.

**Objective 3.3:** Promote protection and conservation of environmentally constrained lands and important natural resources.

**Objective 9.6.4:** Provide a trail along the Esopus Creek.

**Objective 10.1.2:** Evaluate the use of natural buffers and green shoreline infrastructure to reduce flood risk and erosion and conserve natural resource functions.

**Objective 10.2.2:** Promote appropriate private redevelopment of Island Dock, as governed by sound planning for sea level rise, along with construction of a new passive/interpretive park at its eastern tip.

**Objective 10.2.3:** Provide continuous public access to the Hudson River Waterfront from Block Park to Kingston Point and on to the Town of Ulster via the future Hudson Landing Promenade.

**Objective 11.2.1:** Promote a waterfront trail along the Hudson River.

#### The Ulster County Open Space Plan

By identifying county-wide resource patterns, Ulster County's plan helps to establish a framework for coordinating open space conservation and management efforts. Kingston's Open Space Plan is wellaligned with Ulster County's plan.

The core elements are illustrated in the graphic from the county plan which include:

- 1. Protected Open Space
- 2. Water Resources
- 3. Working Landscapes
- 4. Landforms and Natural Resources
- 5. Recreation Resources
- 6. Cultural and Historic Resources
- 7. Ecological Communities

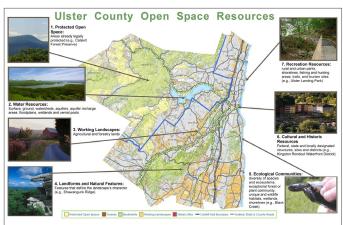


Figure 26. Ulster County Open Space Plan - Resources Map

The county's plan recognizes the importance of water-related resources including the major river

systems in the City of Kingston along with stream corridors and water supply areas such as local reservoirs and groundwater aquifers. In developed communities like Kingston, the county's plan highlights the importance of protecting marginal spaces or landscaping and tree cover as part of the built landscape. Of note, green infrastructure opportunities in the county were prominently featured in National Geographic's magazine December 2016 issue entitled "Dreaming Green".

#### **Kingston Zoning Code**

Zoning codes and subdivision regulations directly establish the city's land use patterns and have great influence over development intensity. Zoning can also influence the city fiscally, controlling the amount of land set aside for residential, commercial or industrial development. This eventually impacts how the city looks and feels, and what areas are more likely to be developed. Looking at the zoning in comparison to the location of known natural resources can often inform us of what natural resource areas may be threatened, or areas where there may be a conflict between the city's conservation goals and the current land use regulations.

The current zoning for the City of Kingston is divided up among various residential and commercial/industrial districts which generally follow the topographic contours of the local geography. The relatively flat, upland areas of the city on either side of the Broadway corridor Studies estimate that for every dollar of tax revenue collected, residential development requires \$1.16 in services (such as schools, roads, water and sewer) while open space and farmland only requires \$0.36.

Source: American Farmland Trust. 2000. Cost of Community Services Studies Fact Sheet. http://www.farmlandinfo.org

#### City of Kingston Open Space Plan - Existing Policy & Laws

are generally reserved for the higher intensity commercial uses and single or two-family residential neighborhoods. This is also where you find many of the higherintensity manufacturing and multifamily residential developments. Conversely, the hilly terrain found on the outskirts of the city along the southwest and northeast quadrants are generally reserved for the lowest-intensity uses such as the RR and RRR residential districts. In general, this land use pattern works well with the goal of preserving sensitive natural areas, since the hillier outlying areas

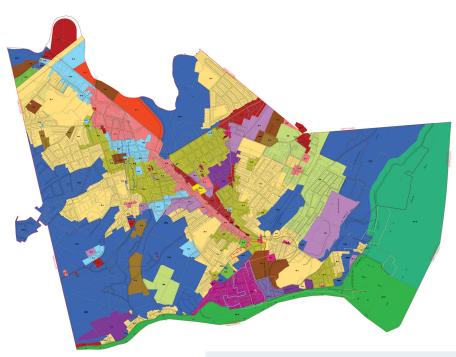


Figure 27. Kingston Zoning Map

which contain a majority of the sensitive natural resources in the city are where the lowest intensity uses are allowed. However, there are some exceptions, discussed below.

Minimum Lot Size of Residential Districts. While the current zoning allows for a relative scale of different residential lot sizes, the lowest density residential zones in the city still permit lot sizes as small as 7,500 s.f. and 12,500 s.f. in the RR and RRR zones respectively—which is less than one-third of an acre per home. In many communities, the density of three or four units per acre would be considered urban, and are not conducive to the goal of preserving natural areas or open space. The hilly, natural terrain of the RR and RRR district areas is more in keeping with a less land-consumptive development pattern that emphasizes land conservation and development densities appropriate for a more rural and natural setting. While it is noted that cluster developments are currently permitted in the RRR district, such high densities make it uncertain if they would ever be of any use. The average density in these districts should be considered for a reduction to encourage resource conservation and minimize the impact of the development

### **Kingston Zoning Districts**



footprint. In other words, separate lot size from density and decrease overall density.

**RRR/RR District Allowed Uses.** 'General hospitals and nursing or convalescent homes' are listed as a permitted use in the RR and RRR district. Hospitals do not seem appropriate for the outlying upland areas of the city. It should be clarified that nursing or convalescent homes may be permitted, perhaps by special permit only, but that a standalone hospital is not intended to be included in these areas.

**Southwest - "Rondout Uplands."** The southwest quadrant of the city—referred to here as the Rondout Uplands—contains a significant portion of the priority natural resource areas, and should be prioritized for conservation. While most of this area is currently zoned RRR (Single family homes, minimum lot size 12,500 s.f.) there are some notable exceptions. Included in this area are two significant districts: General Manufacturing (M2) and Two Story Residence (R4). The R4 district allowed uses includes multifamily development and townhouses, and has already been largely developed with the Orchard Hill Apartments complex. The M2 district is intended to provide space for uses which involve "a heavy dependence on trucks and potentially noisy or otherwise objectionable industrial activity", and includes general manufacturing. This area has not yet been developed. Both of these district areas should be considered for rezoning, considering their high conservation value, or if reasonable protective conditions on additional development should be implemented.

**Northeast - "Hudson Uplands and Coastal Area."** The northeast quadrant of the city—referred to here as the Hudson Uplands—also contains a significant portion of the priority natural resource areas identified in the inventory and should be prioritized for conservation. While most of this area is currently zoned RRR, there is a large area zoned as Light Manufacturing (M1) which has only been partially developed to date. This district area should be reviewed to determine if rezoning would be appropriate, considering its high conservation value, or if reasonable protective conditions on any additional development can be implemented.

**North Central - "Esopus Valley."** The northern quadrant of the city—referred to here as the Esopus Valley—contains the third significant natural resource area and should be prioritized for conservation. A large section of this valley along the bend in the creek is currently zoned as RRR, however there are areas to the west which are zoned for varying levels of commercial and high-intensity residential which could negatively impact the scenic creek corridor. To help protect against this, a provision in the zoning for these districts or an overlay should be considered which limits encroachment along the water and provides greenspace for a natural buffer, walking trail or promenade. The O&W Rail Trail, which is part of the Kingston Greenline, passes through this area and connects to the regional trail network. A connection here to a local waterfront trail would create a wonderful attraction. The existing development incentives for the RF Rondout Creek District (§ 405-31) and accompanying design standards for a pedestrian esplanade are an excellent model for this, and could be considered along the Esopus provided that the accompanying development incentives are removed.

#### City of Kingston Open Space Plan - Existing Policy & Laws

At the northernmost tip of the city, west of Interstate 87, there are significant farm fields which are currently being utilized as a seed sanctuary and community solar farm. This land is currently zoned as General Commercial (C3). Although it is proximate to other commercial development, these parcels are largely cut-off and difficult to access from the commercial corridor. Adjacent to these parcels, just on the east side of Interstate 87, is another area which is rich with natural resources. This land is currently zoned for Limited Office (O2), however it is vacant, with a small stream bisecting it into the Esopus. Given the suitability of the soil along the creek, the high value of natural resources and the active agricultural use, these undeveloped areas along the south bank of the creek should be considered for a much less intensive zoning, and possibly considered for waterfront park and kayak access.

# **CHAPTER 4** THE OPEN SPACE VISION

#### **Priorities for Protection**

The results of the geographic information system analysis of the resource prioritization (scoring) system confirmed the earlier biotic or habitat assessments by Hudsonia Ltd. and the NYSDEC Hudson River Estuary Program: There are three areas of notable terrestrial biodiversity resources that are highlighted in the open space vision map for the city on page 57.

A series of conservation targets are established to create tangible objectives for advancing the open space vision for the City of Kingston over the next decade. These targets include consideration of the distribution and extent of existing resources and community goals and needs as expressed as part of the public involvement process for the formation of this plan. These targets are approximate and should be refined and updated as more detailed steps are taken to implement the plan and as conservation projects are completed. It is recognized that this plan is prepared at a point in time when several related activities have been underway for a number of years and that the targets are generally intended to comprise future accomplishments, some of which may be currently on the cusp of becoming realized.

#### The Hudson River, Shoreline and Uplands

A unique set of circumstances has left the city with a waterfront along the Hudson that is much less developed than its bustling past would have projected—and unlike the more urbanized waterfront of the New York City area, just 92 miles downriver, Kingston has an opportunity to maintain and restore its riparian<sup>(6)</sup> edge as a more extensive naturalized shoreline—though the changing climate is creating new challenges along the waterfront due

### VISION STATEMENT

Kingston's open space system is an interconnected network of parks, paths and preserves that add to the quality of life in the wetlands are recognized for the benefits they management systems create the foundation of Kingston's green infrastructure network. *The city's comprehensive trail system connects* revitalized and expanded parklands and opportunities help connect people with nature. Kingston is celebrated as a "Tree City" the importance of an urban tree canopy and improved care of Kingston's vital city trees. Together these open space resources provide a beautiful and healthy framework

### City of Kingston Open Space Plan - Open Space Vision

to sea level rise and increasing extreme weather events.

The Hudson itself has undergone a transformation toward improved water quality as a whole over the past half-century thanks to the benefits from the federal Clean Water Act and state and local actions to prevent pollution coming from sewage, stormwater and non-point sources. However pollution prevention is both an ongoing and increasing call to action as the threats to the river's health—and all surface waters in the region in general—requires ongoing vigilance and continued action to reduce the flow of pollutants into the system to ensure long-term ecosystem health and human safety.

On the Hudson River shoreline, Kingston is facing a tremendous opportunity and a tremendous challenge—to restore a more naturalized system from a landscape that has been compromised by many years of industrial use. While there are important and globally rare habitats of freshwater tidal




Figure 28. Hudson River Restoration Plan

marshes and intertidal shore areas, the compromised landscape includes filled wetlands, marshes, and floodplains, hard-engineered shoreline and filled off-shore areas along with stormwater runoff and combined sewer overflows. Invasive plant species such as water chestnut (*Trapa natans*) have infiltrated native habitat and adding to water quality concerns.

Fortunately, there is a growing body of guidance available on ways to restore the river and its habitat including the recent publication "Hudson River Comprehensive Restoration Plan" (Partners Restoring the Hudson. 2018. Hudson River Comprehensive Restoration Plan: Recommendations for the New York–New Jersey Harbor & Estuary Program Action Agenda and the New York State Hudson River Estuary Action Agenda. New York, NY. The Nature Conservancy.)

The parts of the system being explicitly considered for protection, restoration or re-imagining in the Hudson River restoration plan are called ecosystem characteristics, and restoration objectives are called targets. Together, these form Target Ecosystem Characteristics (TECs). As stated in the restoration plan "an ecosystem characteristic is an attribute of the estuary which is considered to have significant ecological or societal value. To develop a TEC, it is necessary to first describe what the attribute is, what ecological or social function it serves in the system, and establish a justification for management activity." The restoration plan identifies "habitats and biological communities" with the following characteristics directly affiliated with natural resource attributes:

- Shallow Water and Intertidal Habitats
- Hudson River Shorelines and Riparian Areas

- Tributary Connectivity and Barriers
- Resilient Plant and Animal Communities
- Fisheries

The plan further identifies certain "drivers of conditions" that are considered critical elements that strongly influence natural resource attributes:

- Sediment
- Contaminants
- Storm and Wastewater

Finally, the restoration plan addresses "people and shoreline communities" around certain key elements that support and inform human interactions with the estuary:

- Public Access
- Navigation Safety and Natural Resource Interactions
- Estuary Education
- Resilient Waterfronts and Community Shorelines

Some of the major concerns identified for the area of the river that includes Kingston include coastal flooding, invasive species management and brownfield remediation. Specific open space opportunities and ideas identified include:

- Restore/naturalize the Hudson's shoreline habitat to the maximum extent practicable.
- Complete the riverfront trail (Empire State Trail) and secure additional public access to the river.
- Recognize the Kingston-Poughkeepsie Deepwater Habitat (NYS designation as a Significant Coastal Fish and Wildlife Habitats under the Coastal Management Program) for habitat protection, fishing, deep-water excursion vessels. The Kingston-Poughkeepsie Deepwater is a critical habitat for most esuarine-dependent fisheries originating from the Hudson River.<sup>(5)</sup>
- Recognize the Flats, (NYS designation as a Significant Coastal Fish and Wildlife Habitats under the Coastal Management Program) one of the largest contiguous areas of shallow, freshwater, tidal flats in the Hudson River, as a rare and valuable habitat.
- Conservation/preservation of the larger section of upland habitat area.
- Expand Opportunities for water views and scenic overlooks.
- Protect the habitat and water quality of Kingston Point Beach.
- Provide shoreline habitat enhancements.

### City of Kingston Open Space Plan - Open Space Vision

**Conservation Targets.** Look to permanently protect approximately 500 acres of land in the "Hudson Uplands" area. This conservation target is based on securing permanent protection on a portion of the vacant/underutilized uplands area currently in private ownership that are to be dedicated to open space through the development process. This figure also recognizes the potential that a major conservation partner (Scenic Hudson) may be purchasing the lands of the Kingston Landing/AVR project.

Along the Hudson Riverfront, a target of approximately 5,000 additional linear feet public access is recommended. This figure represents a goal of securing public easements/ownership and installing improvements as/if needed on about 2/3rds of the shoreline area that is currently in private ownership along the Hudson.

# The Rondout Creek Corridor, Shoreline and Uplands

From its confluence with the Hudson River up to the falls in Eddyville (about 3.6 miles upstream), the Rondout Creek is a tidal estuary and an important spawning area for migratory fish and an overwintering area for bass. The rich history of the Rondout corridor is still evident in many ways along the waterfront. Today the Rondout Creek corridor continues to transition to a more complete tourism and recreational corridor with several popular marinas, restaurants, historic sites and other attractions and featuring a popular waterfront promenade. The Rondout offers tremendous continued opportunity for the city. Specific open space opportunities and ideas identified include:

• Develop a greenline trail system for the entire creek corridor: a more formal promenade in

### IMPORTANT HABITATS

As highlighted in the Kingston Natural Resource Inventory. "Aquatic systems also contain and influence a great deal of the important habitats and rare biodiversity resources that remain within the city limits. Important deep open- water, tidal and inter-tidal mudflats, shoreline habitats and submerged aquatic vegetation communities are home to some of the most significant and rare species in Kingston."



Photo of the rare plant Delmarva Beggar-ticks (Bidens bidentoides) (Image by Timothy G. Howard from New York Natural Heritage Program. 2017. Online Conservation Guide for Bidens bidentoides. Available from: http://acris.nynhp.org/ guide.php?id=8750. Accessed October 29th, 2018.)

the lower reaches, with a more informal shared-use path in the upper reaches.

- Develop a blueway trail on the creek with access for paddlers and rowers.
- Collaborate with the owner of the Island Dock property as a combination open space park and low impact development site—consider making site for a "paddler's paradise".
- Protect upland undeveloped vacant lands and open spaces as parks and preserves, using low impact conservation-based design, taking advantage of southern aspect/solar orientation and views.
- Limit fragmentation of woodlands—develop management plans and "Friends-of" groups for protected open spaces.
- Preserve and restore naturalized shoreline including vegetated buffers for stream corridors leading to and including (where feasible) the Rondout and recognize, protect and restore the habitat resources that led to the designation by NYS of the Rondout Creek as a Significant Coastal Fish and Wildlife Habitats under the Coastal Management Program.



Figure 29. Boats on the Rondout.

- Improve trash can / trash pickup along the waterfront.
- Make upgrades to the existing dock access and additional marina space.

**Conservation Targets.** In the forested areas above the creek, the "Rondout Uplands," the target of approximately 60 additional acres would be permanently protected. The Natural Resources Inventory recognized the large area of intact forest in the city; yet very little of the uplands above the Rondout are protected with conservation easements or similar designation. The 60-acre target is a fairly ambitious goal which would protect about half of the intact forest in the Rondout Uplands.

Along the Rondout shoreline, establishing a target of approximately 5,000 additional linear feet of public accessible shoreline is recommended. In terms of opportunity, there is a total of about 15,000 linear feet (+/- 3 miles) of shoreline in total along the Rondout in the city plus an additional 5,000+ feet along the shore of Island Dock. The public access could be visual/pedestrian access such as an improved promenade and/or include physical access such as kayak launches/landing areas, as well as

### City of Kingston Open Space Plan - Open Space Vision

more naturalized areas. It is noted that not all of the shoreline needs to be hardened with bulkheads and that more naturalized shoreline treatment should be encouraged where appropriate and feasible in areas outside of docking areas or areas planned for bulkheads or similar treatments. (See for example the Hudson River Estuary Program on sustainable shorelines www.hrnerr.org/hudson-riversustainable-shorelines)

#### The Esopus Creek Corridor and Lowlands

This relatively intact open space corridor comprises a broad, flat basin containing rich alluvial soils that supports an abundance of agricultural and farming operations. Specific open space opportunities and ideas identified were:

- Create walking paths along the water, with trail/open space connections to Ulster County Linear Park rail trail. The O&W Rail Trail, which runs from Washington Avenue to the town line and Hurley beyond, is an excellent start to continue building off of.
- Create appropriate sites for kayak and canoe launches along the south side of the creek.
- Recognize and support the Hudson Valley Farm Hub's mission and the Native American Seed Sanctuary project and build upon this unique and compelling project. <u>http://hvfarmhub.org/</u> <u>about/seed-sanctuary/</u>
- Recognize the existing farmland, floodplain and wetlands along the creek that provide good opportunities for long-term conservation as preserved land.
- Improve shoreline management and the removal of debris, management of the tree canopy, including vegetated shoreline buffers.

**Conservation Targets.** Working toward a 10-year goal for permanently protecting 50 additional acres of land including active farmland and natural areas is recommended. This 50-acre target represents a majority of land in agricultural use in the city. Given it is such a rare occurrence and agriculture is such an important part of the city's history, the target was set to protect most of the remaining land in agriculture. Woodlands, wetlands and other natural buffers to farmland could be included in this acreage target. (Note: this target does not include urban gardens; a separate category.)

#### **Other Stream Corridors**

The city's upland watershed and tributary streams including Main Street Brook, Tannery Brook and the Twaalfskill systems are important resources in themselves and for their impact on the water quality and health of the receiving waters. The Tidal Rondout Creek Watershed Management Plan (Milone and MacBroom, 2015) has a goal that is applicable city-wide: "Restore tributary streams and subwatersheds to improve water quality." By reducing sediment and pollutant loading in the city's watersheds, the overall goal of improving water quality and long-term health of the receiving waters



Figure 30. One of the many stream corridors in Kingston.

can be achieved.

In addition to treatment of stormwater before it enters a receiving stream, in the city's watersheds that are more highly developed, it will be important to identify ways to also treat the stormwater that has already entered tributary streams before discharging into the Hudson, Rondout or Esopus. As noted in the Rondout watershed plan, this method entails the capture of a portion of the silt and sediment load before it reaches these water bodies through the use of water quality and sediment basins at key locations along the tributary streams within the subwatersheds. This subwatershed-scale approach requires the strategic siting of facilities such as bypass channels and large basins to handle stormwater runoff from subwatershed drainage areas.

A very informative and inspiring project by Emily Vail assessed the land use history, patterns and processes around the Tannery Brook (www.tracingtannerybrook.com). That Tannery Brook initiative recommended consideration of entire watersheds, including both above and below-ground components and suggested a wide range of tactics to address stormwater management that can be considered for application in other watersheds in Kingston as well.

**Conservation Targets.** A goal of restoring/improving the natural character of approximately 2,500 linear feet of stream corridor is recommended as a 10-year goal. As a reference for this target, Tannery Brook and its major tributary, Main Street Brook run a total of about 12,700 linear feet through the city. With these corridors as a basis, this target would naturalize about 20% of the length of these corridors into more of their native riparian habitat—to the extent this is practicable. This effort would include stream bed and stream bank restoration, reestablishment of natural cover (plantings) and similar treatments; recognizing that these streams are challenged with the existing

#### City of Kingston Open Space Plan - Open Space Vision

urban environmental conditions including high runoff related to the land cover character of the contributing watershed area. The 2,500 foot restoration target represents a beginning of what would be a process of more extensive restoration with a long-term goal to be established in future phases and after more detailed feasibility analysis.

# **Neighborhood Parks and Open Spaces**

Expanding access to open space and recreation facilities was a common theme heard during the public outreach, particularly within some urban core neighborhoods where there is an abundance of hardscape and relative lack of greenspace. Fortunately, the city has benefitted from the foresight and generosity of earlier generations who developed the park system along with current generations who continue the tradition of adding to the Kingston's park system in response to the evolving community needs. Of note, the importance of offering outdoor recreation and nature experiences to children is increasingly recognized.

This open space plan reflects one of the important guiding principles of the Parks and Recreation Master Plan for the City of Kingston (January 2013) which strongly supported providing recreational opportunities near residential populations—in particular in areas where there was not a nearby open space or park resource available. One of the neighborhoods noted during this open space planning process was the Midtown area, particularly north of Broadway. It is recommended that this need can be addressed in a number of ways, including expanding the city's existing greenway

trail and linear park system, and adding small pocket park opportunities along the trail. It is also recommended that the city secure and improve a new open space and recreation site within the midtown neighborhood. Ideally, this new site or sites could provide active recreation (e.g., field play/indoor recreation) combined with passive recreation (e.g., walking paths, landscaped parklands, community gardens) in a location convenient to the surrounding neighborhood.

**Conservation Targets.** Creating one new neighborhood park in the midtown of the city is recommended to address the dire need for this area that has been




Figure 31. The Kingston Parks & Recreation Master Plan

described as a "park desert", and to serve a core environmental justice area of the city. Recognizing the city has an extensive park system, this target of establishing a new neighborhood park in the Midtown Kingston area was drawn from the Natural Resources Inventory which highlighted the lack of park resources in this densely populated area of the city and this need was reiterated during



**Figure 32.** Kingston's history can be understood in many ways by looking through the lens of the park system—from Academy Green Peter Stuyvesant negotiated a peace treaty with the Esopus Indians on July 15, 1660 to the parks created during and after the city's industrial heyday to the newest additions including the Midtown Linear Park being developed along the former Ulster & Delaware Railroad corridor. Fortunately, Kingston's park history has been well documented including Kingston's Magnificent City Parks, 1992, by Ron Woods (Author), William Dederick (Illustrator), and the brochure on the city's park and recreation department's website offers a quick and interesting snapshot of the park history and an overview of available facilities and programs.

the public involvement activities conducted as part of the open space planning process. Designed primarily for informal recreation often with paths, benches and attractive landscape architectural elements, neighborhood parks often have playgrounds and ideally are large enough (1+acres) to provide open lawn areas that enable varied use and free play. This city's Parks and Recreation Master Plan recommended a new park of half-acre (minimally) to an acre, but preferably between two-and three-and-a-half acres in size.

In the short-term, a smaller "pocket park" of one-quarter acre or more may be more feasible to establish, with the larger neighborhood-scaled site would be further explored as part of a community visioning session to determine the park type, size, character and facilities and a feasibility study to evaluate potential sites and select a preferred site.

### **Urban Agriculture**

With leadership from local agencies like the YMCA, urban agriculture is recognized in Kingston as an important aspect of city life—for adults as well as for young people. The Kingston YMCA's Farm Project works with preschoolers through high-schoolers bringing young people to the farm in Midtown to work and learn about nature, agriculture and where their food comes from. Participants 14-18 years old can also help run the farm stands and earn an hourly wage. (Kingston Land Trust's South Pine

Street Farm is an earlier urban agriculture demonstration project and originated the "Dig Kid Project" later incorporated into the student farming program operating at the YMCA Farm.)

The city's comprehensive plan notes the opportunity to potentially acquire through purchase, blighted properties and vacant lots in order to provide new public spaces either solely or as part of a larger public/private redevelopment project. These public spaces could be used for traditional pocket parks or urban agriculture and community gardens as appropriate. More than 800 acres of land in Kingston are classified as vacant, including 38 acres owned by the City of Kingston. While every effort should be made to promote investment in blighted properties, those properties that are beyond saving and that tend to be located in the most at-need areas of the city should be considered for incorporation into the network of community gardens. The Kingston Land Bank, for example, is well positioned to work in collaboration with other local agencies and non-profits for identification of vacant/underutilized parcels suitable for conservation uses such as community gardens.

Once a predominant land use in the city's history, there remains several larger areas of working farmland in the city. These are located along the Esopus Valley, taking advantage of those fertile floodplain soils. The valley farmlands, though fragmented by development including roads and highways, are part of the core of agricultural resources being actively promoted by a local organization: The Hudson Valley Farm Hub. The Farm Hub is a non-profit education and demonstration farm founded in 2013 with a mission to foster equity and ecological resilience in the regional food system. Its service area stretches southward from the City of Kingston through the towns of Ulster, Hurley and Marbletown across the vast fertile land known as the "Hurley Flats." This landscape was shaped by the receding glacier 10,000 years ago, leaving a legacy of mineral rich soil— some of the best farmland in New York State. <u>http://hvfarmhub.org/about/history/</u>

A unique and important project taking place in Kingston's open space resources at the Farm Hub is

the Native American Seed Sanctuary. In partnership with the Akwesasne Mohawk Tribe of northern New York and the support of Seedshed (https:// seedshed.org/) the project is growing Native American varieties of corn and sunflowers for the purpose of seed saving, and, by extension, helping to preserve the rich agricultural and cultural heritage of the Native American people. Once harvested, the seeds and the food they grow are repatriated to their home communities to keep these varieties and their stories alive.

The importance of these types of agricultural



*Figure 33.* The Native American Seed Sanctuary at the Hudson Valley Farm Hub.

activities as part of the community's natural and cultural heritage is recognized. As the history of the growth of the city and region has demonstrated, farmland is the place where development eventually takes over. Protecting the remaining productive farmland in Kingston is a key element of this open space plan. Working with the farmland owners to create a long-term farmland protection strategy will provide a foundation for the continuance of agricultural uses. The strategy would include taking full advantage of all tools available including securing funding support through the New York State Department of Agriculture and Markets Farmland Protection Program and a similar program offered through the United States Department of Agriculture.

**Conservation Targets.** Creating one new community garden per year over the next ten years is suggested as a reasonable goal to bring the benefits of urban agriculture to a broader base of Kingston residents, particularly in areas where they can help to serve environmental justice areas.

### **Kingston's Urban Forest**

Kingston is well established as a "Tree City USA" city, a recognition from the Arbor Day Foundation. The city has completed a monumental task of completing a tree inventory characterizing 3,937 street trees and park trees. The report is available on the city's website (*www.kingston-ny.gov/trees*). Neighborhoods graced with healthy canopies of street trees add tremendously to the aesthetics, livability, and local ecosystem; providing beauty, relief from the 'hardscape' of the city and filtering

## LAND MATCHING

The Kingston Land Trust has launched an online resource that allows residents in and around Kingston to make use of underutilized private and public land. Through the website portal, approved stewards (people seeking land) and landholders (people who own or manage land and are seeking stewards) can search for each other based on location and shared land use interests. Land listings can range from a corner of a residential yard to an entire agricultural field. The land matching portal will help foster beneficial uses, such as gardening, farming, community gatherings, wellness activities, foraging, ecological land management, outdoor classrooms and play spaces.



Interests, whe hope that this program will lace to the conversion of underwed lace into green an while thereghening lies our committy, low rare encouraged to coasta each other to end right R and to work out the details of a mutually beneficial and use arrangement. The KLT encourages that are acciding and an encourages that preparability. For more information, check out our press release here.


Review the KLT Land Use Guidelines (in the drop-down below)
 Create a profile (hy dicking on one of options in the drop-down below)

the air of dust and producing oxygen while absorbing carbon dioxide, a greenhouse gas.

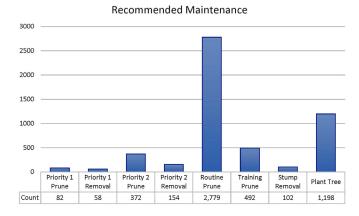
While a tremendously valuable resource, maintaining a healthy street tree and urban forest system is labor intensive and costly. Sometimes poorly planned trees cause damage to sidewalks, curbs, and other expensive infrastructure. Fortunately, there are methods to accommodate street tree planting and healthy growth in a variety of urban conditions.

Street trees and the larger urban forest are recognized as key components of the open space resources in the city and implementation of an enhanced management program will support the many benefits these trees provide while helping minimize the expense of maintaining a healthy urban forest. A top priority for city neighborhoods is continued management of the city's extensive street tree program; adding/replacing trees as needed and pruning and maintaining the existing stock and introducing street trees in areas where there are few to no street trees, deploying the latest methods of landscape architecture and urban forestry to create a beautiful, healthy and long-lived canopy of trees for the people to enjoy. Specific open space opportunities and ideas identified for the urban forest include:

- There is wide consensus on the need for more neighborhood parks, playgrounds in the urban residential neighborhoods, particularly in Midtown.
- Thanks to the tree inventory, the city has detailed digital data on every street tree—



*Figure 34.* Kingston Gold: A striking ginkgo biloba tree in full fall glory gracing a historic Kingston neighborhood.



**Figure 35.** The Kingston tree inventory provides details on the size, species, age, health and life expectancy of over 3,000 street trees in the city. This report identifies specific trees for priority removal and pruning, as well as recommends the planting of over 1,000 new trees to replace lost inventory.



**Figure 36.** Protecting existing trees appropriately when doing needed construction. Utilization of structural soil for street tree plantings along sidewalks and other paved areas allows installation of hardscape features such as concrete or bluestone walks and granite curbs without damage from healthy tree root growth. Underneath the tree in the image below is a large bed of CU ™Structural Soil extending several feet in either direction around and below the root ball.



species, diameter, height, age and anticipated lifespan—which can be used to develop and implement a comprehensive street tree planting program that will start to fill in and identify empty spots for planting, trees which will need replacement in upcoming years, and a rotation schedule. This planting effort is perfect for a sponsorship or adopt-a-tree program.

- The city code should be reviewed with an eye toward finding requirements in the city tree ordinance that complicate or undermine the goals of this open space plan.
- Pollinator habitats should be encouraged and promoted throughout the city to help support the regional bee population and other pollinators.

## **Open Space for Stormwater Management**

Urban stormwater management in American cities historically could be considered as an "out of sight, out of mind"-type of approach where streams were channelized and directed into large culverts and street-side catch basins and storm sewers shunted the flow into a combined sewer system that was sent into receiving rivers. Many Hudson River cities like Kingston still are challenged with retrofitting the remnants of those combined sewer systems into a more sustainable approach. As cities continue to improve wastewater treatment systems and separate storm sewers from sanitary sewers, an expanded perspective is emerging.

The expanded perspective first recognizes the importance of maintaining intact natural areas of natural stream corridors, floodplains and upland forests so these resources can perform their respective "ecological services" that help maintain surface water quality. These natural "green infrastructure" systems left undisturbed will keep water resources clean and healthy. However, we live in a world that is continually being more intensively used where undisturbed natural systems are becoming increasingly modified and fragmented by all forms of human use. Maintaining natural areas as green infrastructure is an important strategy to maintain high quality surface waters. For urbanized areas, where development processes have occurred and will continue, the idea of employing natural processes in formalized stormwater management systems is emerging as a proven method of maintaining and even improving stormwater runoff quality. This "green infrastructure" approach to urban stormwater management is a refreshing alternative to relying increasingly on solely "grey infrastructure" approaches that often contribute to declining quality as stormwater flows through the system.

And so, the resource protection priorities in this open space plan reflect an ecological approach to stormwater management:

• Protect large areas of intact forests and natural areas.

# GREEN INFRASTRUCTURE

The green infrastructure concept recognizes the interconnected ecosystem of forests, rivers, farms, parks, wetlands, naturalized stormwater management facilities and other natural and naturalized man-made features that, when fully deployed will help ensure clean air, water and food. These natural systems sustain our environmental health, economy and quality of life. Just as we need to maintain the built infrastructure of our roads, utilities and buildings to sustain the economic activity—our green infrastructure must also be protected and maintained to keep a balanced system to sustain our health and well-being.



*Watershed-based stormwater ponds can provide:* 

- Flood storage capacity
- Water quality improvement
- Outdoor recreatior
- Fish and wildlife habitat

- Recognize the importance of maintaining naturalized stream corridors.
- Improve compromised natural areas and restore/replant with trees, shrubs and grasses/perennials.
- Reduce impervious areas and introduce permeability into parking and similar areas with constructed stormwater management solutions such as raingardens and bioswales.
- Identify key drainage basins to retrofit using green infrastructure techniques for stormwater management.

Looking forward using a green infrastructure approach, it may be possible, for example, to address the need for a new city park in Midtown Kingston by also incorporating other needed stormwater management improvements. In a larger sense, the open space plan can be considered the foundation of the green infrastructure system for the city.

## **City-wide Trail Systems**

Kingston has been working for many years on creating a city-wide network of shared-use paths and trails connecting key areas of the city together. This open space plan recognizes those efforts and incorporates the notion of a city-wide system as an important amenity for the community. This overall system, branded by the Kingston Land Trust and the city as the Kingston Greenline, would also serve as a hub to regional trails including the Empire State Trail which is expected to be completed by 2020.

The trail system can serve as a linear park and as a transportation alternative, offering walking, and bicycling opportunities providing both recreation and mobility benefits. A welldesigned trail system can become a great amenity to neighborhoods, starting in part as a "complete streets" approach to accommodating non-vehicular paths along existing streets, and later evolving to become dedicated offroad multi-use paths where space and funding permit. "Complete Streets" is a term used to describe ordinary city streets that are designed to encourage people of all ages and abilities, by any mode of transportation to use them. The concept of complete streets is an adopted policy of the city and since 2010 the Complete Streets Advisory Council was established by the Common Council to advise the city on ways Kingston can implement complete streets principles in its planning, design and construction activities.



**Figure 37.** KINGSTON POINT RAIL TRAIL — The Kingston Greenline is an example of an urban railway corridor being converted into a successful multi-use path and cherished community amenity. The city continues to expand this route and connect through the downtown and part of a linear park and loop system. Photo courtesy of the Kingston Land Trust.

**Conservation Targets.** Five miles of new trails of dedicated and shared-use paths. There are many trailway projects being planned, designed and constructed in the city. This five-mile trail target supports the concept of completing the ongoing/planned projects on what would be equivalent to the total approximate distance of an east-west corridor and a north-south corridor of shared-use paths dedicated to use for pedestrians and bicyclists in the city over the next decade. Recognizing some projects planned underway such as the Empire State Trail—would be part of this goal, the segments of on-road bike lanes would not be counted in measuring the target for this category. (Note: some overlap exists between this category and the shoreline public access category.)

As part of this trails effort, steps should be taken to ensure that the trail corridors preserve portions of vegetated space along the trail route which enhance the natural beauty of the route, provide buffers from commercial activity where needed and provide bee pollinators and habitat for small wildlife.



# **OPEN SPACE VISION MAP**



- Recognizes Hudson River Valley National Heritage Area
- Advances Empire State Trail
- Creates valuable community amenity



# **500** ADDITIONAL ACRES PERMANENTLY PROTECTED

- Intact upland forest habitat
- Important natural habitat and ecological resource area
- Dramatic scenic overlook opportunities



# MANY NEW YORK STATE COMMUNITIES HAVE ESTABLISHED CONSERVATION FUNDS

In the Hudson Valley Region:

In November 2006, New Paltz town and village voters overwhelmingly approved a \$2 million bond to implement the open space plan. The Towns of Gardiner and Marbletown also approved open space bonds in the amounts of \$1.5 million and \$1 million respectively in 2006.

In November 2005, voters in the Town of Beekman, Dutchess County, NY supported a \$3 million open space bond by a 2.5 to 1 margin.

In 2003, voters in the Town of Red Hook, Dutchess County, NY approved a \$3.5 million open space bond by an approximately 80 percent margin to purchase the development rights from interested farmers. The Town's investment is being leveraged with dollars from a Dutchess County matching grant program, technical assistance from Dutchess Land Conservancy, and follows significant investment by Scenic Hudson, a regional conservation organization. The Town adopted an open space plan in 2000.

In 2000, voters in the Town of Warwick, Orange County, NY approved a \$9 million bond for open space and farmland protection. The local goal is to protect approximately 3,000 acres of the Town's farmland and open space. A study for the Town of Warwick estimated that the continued development otherwise would cost taxpayers an estimated \$4 to \$5 million per year in additional school taxes.

# In New York State:

In 2004, voters in the Town of Webster, Monroe County, NY approved a \$5.9 million bond program, and subsequently have secured matching grants from the federal government, New York State, and Monroe County to leverage their local dollars to meet their program budget of close to \$7.9 million. The 2002 fiscal model prepared for the town and school district showed that for every dollar invested in open space conservation, town residents would save an equal dollar in avoided costs associated with growth. Hence, in that community, there was no net cost of investing in open space land acquisitions.

# LAND TRUSTS IN KINGSTON

Land trusts are private not-for-profit organizations dedicated to the mission of preserving land. Many land trusts preserve land through the use of a voluntary conservation easement. This is a flexible tool that restricts development of a property. Conservation easements can be donated by landowners for significant tax benefits. In communities with a purchase of development rights program, they can also be sold. Conservation easements are a good way to preserve land while keeping property on the tax rolls.

Each land trust in the region has a specific mission and geographic area of interest. If a landowner is interested in conservation, the best way to obtain more information is to explore the websites and contact a relevant land trust working in the Kingston area:

# Kingston Land Trust

www.kingstonlandtrust.org (845) 877-LAND

Scenic Hudson www.scenichudson.org (845) 473-4440

Open Space Institute www.openspaceinstitute.org (212) 290-8200

# **CONSERVATION FINANCING OPTIONS**

# **Open Space Local Appropriations**

Local government can appropriate funds (through local budget authority) collected through property taxes to purchase lands or development rights, etc. This type of budget allocation can be a one-time annual appropriation or a multi-year appropriation. Local appropriations are limited to available funds and are weighed against other public costs, often producing limited results for open space conservation.

# Municipal Bonds

A local government can issue a bond to finance special projects, such as open space preservation. A municipal bond allows a municipality to raise capital applicable for investment in capital projects and repay the debt (bond principal and interest) over time. Bonds can be retired in 20 years or 30 years, for example. A municipal bond can be placed on a ballot during a local election for voter approval, or it can be subject to permissive referendum. Under permissive referendum, the municipal board may take an action without a vote, however, voters have an opportunity to petition the decision and require a ballot measure. Successful municipal bonding requires extensive public outreach and education, but provides the opportunity to obtain dedicated funds for an open space program.

# **Recreation Fees**

The city already collects a recreation fee (in lieu of parkland) which is used to meet recreational needs in the community. In the future, the amount collected should be evaluated to confirm adequacy toward meeting the recreational needs of the city as it grows.

# Private Fundraising

Many communities have successfully raised funds to support conservation efforts through private fund raising events such as dinners, concerts, and festivals. Partnerships with local land trusts and other organizations can be a successful way to raise funds through private sources.

# **Development Mitigation Fees**

Mitigation costs can be developed through a comprehensive Generic Environmental Impact Statement (GEIS) process under a town-wide build-out. This process would help to identify impacts of the full build-out of the town and create measures to mitigate such impacts. Several communities are using the tools developed through such a process to obtain funds for land conservation through the private (development) sector. This works by requiring developers to pay a mitigation fee for development impacts to open space. For example, the Town of Clifton Park (Saratoga County, NY) recently adopted open space incentive zoning, which provides a density bonus incentive to landowners in exchange for open space amenities. For single-family residential increases under the incentive zoning, each bonus dwelling unit requires the preservation of three acres of open space or payment of \$30,000.

# Open Space Incentive Zoning

Incentive zoning (or amenity zoning) allows a landowner or developer to work with a municipality to obtain specific incentives in exchange for providing desired community amenities such as open space conservation. Incentives may include modifications to density, allowed uses, setbacks, or other zoning controls. The landowner or developer may provide, in exchange, dedicated open space, trail access, park land, or potentially cash (in lieu of land) to contribute to a purchase of development rights (sale of conservation easement to the city/land trust) program.

# Real Estate Transfer Tax

A real estate transfer tax is a one-time fee paid by the buyer of real estate property. It is collected when real estate sells and has typically been set at 1-2% of the amount of the sale that is over the median value of homes in the area. The real estate transfer fee provides an ongoing source for land conservation projects—money that essentially will be paid to willing landowners for land for conservation. This is an interesting option to finance conservation for many communities because it does not raise taxes. (When authorized in a New York State municipality, the enabling legislation is known as the Community Preservation Act.)

# **IMPLEMENTATION**

A partnership approach is recommended to advance the open space plan. With that approach as a guiding principle the following partnerships can become the foundation for advancing the plan:

## **Partners**

- Landowners—These are very important partners with whom the city will collaborate to advance the conservation vision expressed in this plan. Organized efforts to reach out to landowners—in particular those with large acreage holdings in priority conservation areas will be important to discuss potential shared vision and goals and to explore ways to work together for the long-term conservation of the important resources present on the land.
- Land Trusts— Continued and expanded collaboration with land trusts including the Kingston Land Trust and Scenic Hudson will



 "Plans are only good intentions unless they immediately degenerate into hard work."
 ~ Peter Drucker, Business Consultant

be tremendously important to turn the vision in the plan into reality. The Kingston Land Trust has extensive information on the economic benefits of open space, which can be used to help generate support from the local business community.

- Other Non-profits—As organizations vested in securing positive futures for the community, expanding relationships with non-profit organizations and forging new relationships centered on common goals will yield mutual benefits. Organizations like the YMCA and Hudson Valley Farm Hub, for example, are already working on projects that are perfectly aligned with the plan. Environmental advocacy organizations including Riverkeeper, among others, have been fastidious in efforts to protect and improve water quality in the Hudson and the related benefits to fisheries, water supplies and long-term economic sustainability. Look to strengthen these relationships and expand relationships with other similar non-profits that have program goals that can be matched with the open space plan.
- *Ulster County and New York State Agencies*—The city and the county have partnered on numerous open space and related initiatives and this open space plan provides a solid foundation upon which expanded partnership opportunities can be framed. Natural partnerships already exist with agencies like the New York State Department of Environmental Conservation Hudson River

# **IMPLEMENTATION**

Estuary Program (funding partner for this open space plan), the NYS Department of State and Hudson River Greenway. The elements of the plan can be matched with the program objectives and funding priorities for each of these and the several other state agency partners of the city.

- *Federal Agencies*—Forestland and farmland conservation have long been priorities, respectively, of the U.S. Forest Service and the U.S. Department of Agriculture. Building relationships with these and other federal agencies can be helpful in securing financial and other support for the forestland, farmland and other natural resource protection elements of the open space plan.
- *General Public*—Citizens and property owners in the city can continue to be volunteers in service to support the city's programs and projects and also serve as shareholders of the benefits that will accrue as the plan is implemented. At some point in time, the city may need to secure additional public support for funding open space projects and the ongoing support of the general public will be of great importance.
- **Business Community**—The private sector can continue to be a key partner. For example, in the real estate development process, the private sector can help participate in the creation of the amenities envisioned in the plan such as public waterfront access—resulting in a benefit to both the development project and the general public.

# **City of Kingston**

Conservation Advisory Council (CAC)/City Staff— It is important to recognize the significant level of
effort that will be required to properly implement the open space plan. After the adoption of the
plan, the city staff and the CAC will focus on implementing the plan and will need to create a more
detailed action agenda and timeline to help guide the overall advancement of the program. Some
communities have identified the need for an open space coordinator and/or appointed an open
space commission or added that responsibility to an existing staff or board member to take lead
responsibility. Collaboration with other city boards and departments will continue to be important, in
particular those with missions that overlap with the action and policy recommendations outlined in
this open space plan.

# Additional Planning/Technical Work

This plan provides an overall vision for the future of open space in the city. It will become a "point of departure" for more detailed planning that will be needed to fully establish the scope and details of future conservation projects. Some of the next steps (future phases include):

- Establishing priority sites for protection—this would be a more detailed look at the priority areas to identify parcels, potential partners and specific implementation requirements such as project financing strategies and grant applications. For local parks, a neighborhood-centered conversation will be required to identify what type of park the neighborhood needs, what features and program elements should be developed.
- Detailed planning and design development—Individual or groups of projects will need site-specific conservation plans including delineation of areas to conserve, areas where development may be appropriate. There will be the need to identify potential green infrastructure opportunity areas for example and coordination with other/future planning project such as a bike/trail master plan.
- Zoning and code amendments—The city will consider potential modifications to the city code including zoning ordinance, subdivision regulations, urban forestry, and stormwater management to conform to the recommendations outlined in this open space plan.

Figure 38. Conservation Targets Summary - Kingston Open space Plan				
Local Resource	Ten-yea	ear Goal for Protection / Enhancement		
Street Trees	1,000	Additional street trees planted.		
Hudson Uplands	500	Additional acres permanently protected.		
Hudson Riverfront	5,000	Additional linear feet public access.		
Rondout Uplands	60	Additional acres permanently protected.		
Rondout Shoreline	5,000	Additional Linear feet public access.		
The Esopus Creek Valley	50	Additional acres farmland and natural areas permanently protected		
Other Stream Corridors	2,500	Linear feet naturalized stream corridor restored		
Neighborhood Parks	1	New neighborhood park in Midtown area		
Urban Agriculture	10	Number of new urban community gardens		
Greenway Trails	5	Miles of new trails		

### Figure 38. Conservation Targets Summary - Kingston Open Space Plan

# CONCLUSION

t's a spring day in 2030, you and a friend decide to ride your bikes around town. You head toward the Hudson and start up Hudson Uplands Overlook Trail and take a rest to enjoy the commanding viewpoint looking east from the upper edge of the 300-acre preserve rising above the bustling neighborhood at the former Hutton Brickyard. A dedication plaque at the overlook recognizes the contributors to the preserve project dedicated in 2025. Eagle, hawk and osprey are riding the updrafts right in front of you. On the river below the water is clear -- still too cold for most kayakers but the sailboats are cutting across the waves getting ready for the weekend regatta. You roll downhill to the Empire State Trail along the Hudson and head south to wrap around Kingston Point then upriver along the Rondout. It's so busy on the eastern end of the waterfront promenade that you get off and walk your bikes and check out the kayak shack, where rentals begin next weekend.

After enjoying a beverage at your favorite waterfront restaurant, you roll the bikes onto the self-serve solar-powered ferry (cool quiet ride is worth the \$5 scan of your credit card) and cross over to the new park at the foot of Island Dock, where you count at least 100 people walking the Island Loop path. You think about coming back next here weekend for the annual Island Dock Spring Festival—lots of food and games for the kids could be nice.

Riding back to the mainland, past the new Rondout kayak launch, you observe the construction progress on an historic complex being renovated and a new building complementing the old going up right nearby. The bike path narrows slightly as Wilbur hamlet comes into view and it's time for a few slices and a decision—do we pedal power up the hill along the Twaalfskill or walk our bikes up along the new nature path. Walking up the path was a good decision and time for a rest at the overlook shelter, jointly named after the benefactor and land trust that partnered for its completion. At the top of the rise Midtown now is in view and its time to visit the new neighborhood park. Your friend is impressed with the small stream that used to run under the new park that was daylighted thanks to a grant from New York State and is now a centerpiece of the park's design. Kids are lining up to ride the mini zip line and the small community garden is just starting to sprout green. As you roll down the bike path, feeling tired but refreshed, you are glad the last stop is the Esopus Park and Preserve at the bend of the river. Looking down the quiet side street, the new street trees are budding out nicely. After locking the bikes up at the preserve, the row of colorful outdoor hammocks lined up along the Esopus are perfectly inviting as you climb in to enjoy the well-deserved nap. The air is fresh and clean, the sun is perfectly warming and the rest has never been better.

This is what the City of Kingston envisions for our future, a multi-faceted network of outdoor spaces and activities which not only enhance our quality of life but also function as a strong attraction for tourists, businesses and future homeowners to come to this city. In this way, the open space amenities described in this plan act as an economic generator, providing Kingston with the recreational and aesthetic features more and more families value in choosing where to live, work and play. We believe that with strong leadership and concerted effort, this vision can become realized.

We hope that you will join us in this very important effort.

"Whether you think you can, or you think you can't—you're right."

~ Henry Ford

# APPENDIX A

# PUBLIC MEETING Notes & Comments



# MEMO

October 3, 2018

## Kingston Open Space Plan Public Workshop Notes

On September 25, 2018, a public workshop was held at the Kingston Public Library to present an overview of the Kingston Open Space Plan, and solicit input from the public. After the initial presentation, the participants were invited to participate in table mapping discussions at three different tables. The following is a summary of the notes collected at each table.

## Table One Notes: City Wide Map

- **1. Rondout Creek.** Need access for paddlers, rowers, etc. The area along East Strand Street was specifically identified.
  - a. Trash cans and pickup needed along Kingston Point Rail Trail.
  - b. More trash pickup along waterfront.
  - c. Dock access needs to be upgraded in the area around TR Gallo Waterfront Park / Island Dock / Wurts Street crossing.
  - d. Island Dock this peninsula should be made into a park.
  - e. Block Park a walkway is needed here which connects the park.
- 2. Esopus Creek. Protect the floodplain here.
  - a. Remove debris from waterway so it can be used for paddling. Log jams block the way.
- **3. Hudson River.** Waterfront promenade which follows river from Kingston Point Beach north to city line.
- **4. Land for Preservation.** The currently undeveloped land west of the railroad tracks, in the vicinity of Wilbur Avenue, Chapel Street and Mason Hill Road this land area should be preserved.
- 5. Clearwater Park. Bring back Clearwater Park.
- 6. Lawton park property. Bring back Lawton Park.
- 7. Rail Trail. Complete the rail trail along the abandoned rail line.
- 8. Cemeteries
  - a. Houghtaling cemetery marker
  - b. Houghtaling cemetery at Pine Street Professional park
  - c. African-american burial ground on Pine Street

112 Spring Street, Suite 305 Saratoga Springs, New York 12866 Phone (518) 583-4335 151 South Main Street, Suite 200 New City, New York 10956 Phone (845) 499-2060

Fax (518) 583-6970

Page **2** of **8** 

9. Industrial park. Need trails in open areas around Arconic manufacturing plant.

### **10. General Observations**

- a. Need more playgrounds
- b. Need more pocket parks
- c. More benches that face each other

## Table Two Notes: City Center Map

- **11. Lack of greenspace / playspace / street trees.** The residential neighborhood generally between Route 32 and O'Neil Street, north of Broadway has a lack of greenspace, park or street trees.
  - a. This area would benefit from a local pocket park or playground.
  - b. A park is needed on the block bounded by Oneil, Bruyn, Smith Ave and Downs Streets Kingston Housing Authority property.
- **12. St. Mary's Cemetery.** A former open field and playfield across the railroad tracks from St. Mary's Cemetery (owned by the cemetery) used to be used as a playfield. Now that cemetery is expanding into this area, that local greenspace is lost.
- **13. The Lace Mill.** Property at The Lace Mill, corner of Cornell Street and Progress Street needs new plantings very barren landscape right now and not attractive.
- **14. Kingston Plaza.** This site generates a lot of traffic / activity and is a major local circulation hub. Many improvement opportunities here.
  - a. Large parking lot a lot of impervious area, could benefit from green infrastructure program to soften area, manage stormwater better.
  - b. Need sidewalks which connect plaza to uptown areas.
  - c. Should ideally have a vehicular + pedestrian connection from Albany Ave, crossing 587, to the back/side of Kingston Plaza. Currently have to drive all the way around through city to get to this plaza.
  - d. Have 587 revert to highway, plan for greenspace.
- **15. Esopus Creek.** Need to open up parts along the Esopus for walking paths, outdoor enjoyment.
  - a. Add more kayak launches, next nearest launch is quite a ways away.

### 16. The Greenline

a. Opportunities to have small parklettes, green space along the Greenline. Potential for more formal park where Greenline comes out of tunnel to Kingston Plaza.

### 17. Academy Green

a. This existing park space is underutilized. No one uses it. Opportunity to make this better and more interesting.

Page 3 of 8

- b. City removed benches to discourage homeless people from using it.
- c. Was the subject of a green infrastructure proposal, but that didn't get funded.

### 18. Future Roundabout – Intersection of Albany Ave & Broadway

a. Greenspace here will be lost, but maybe opportunity for new greenspace with future design?

### 19. Tannery Brook Stream / Twaalfskill Brook

- a. Much of these waterways have been covered / paved over. Need to daylight these streams.
- b. Program underway to "culturally daylight" the Tannery Brook by celebrating its path and drawing/artwork along route to make people aware of its presence.
- c. Emily Vail is doing Masters thesis on Tannery Brook.

### 20. Broadway

- a. General opportunity to provide some pocket parks along Broadway.
- b. Corner lot at intersection of Broadway and Henry Street unpleasant corner. Could this high-visibility corner include greenspace? A pollinator habitat?
- c. Vacant lot on Broadway between Henry and Cedar potential for urban park space.
- d. Parking lot behind Deisings Bakery, between Saccoman Lane and Green Line. Could put in a pocket park here, basketball courts, youth activities. Is all of this parking needed?
- e. Overpass for Greenkill Avenue, above Broadway. This area is ugly. Used to be able to get from Broadway up to Greenkill, but since they rebuilt bridge, cannot get up anymore. Should be a way to get up and down. People still climb up hill.
- f. Intersection of Broadway and Prince Street Planet Wings. This is a high-visibility corner, opportunity for a park.
- g. Need more trash and recycling bins, benches.
- h. Students from Kingston High School often travel west along Broadway, and/or cut through YMCA across tracks to neighborhood beyond. Needs to be a safer route.
- **21. YMCA.** YMCA has a community farm off of Susan Street. Working with landscape architect to expand farm and improve it.
  - a. Potential for multi-use path which would connect from YMCA to cemetery in the south, running parallel to railroad tracks.
  - b. Cemetery has many people who use it as a park for walking, outdoor enjoyment.
  - c. Property behind YMCA reportedly was identified as part of Brownfield Opportunity Area Midtown Forum, potential development by RUPCO as a park.
- **22. Rail Trail.** Proposed rail trail which follows abandoned railbed along Greenkill Ave. Easements with adjacent landowners are needed.

Page 4 of 8

- a. Crossing at Wilbur Avenue is potentially an issue bridge abutment was removed, grade change back up to railbed level from road.
- **23. Empire State Trail.** Major new trail through city. Should look at trail route and identify areas for small parks along the path, places where people can stop and relax, and/or access points to get on/off.
- **24. Redevelopment.** Industrial building and ballfields at South Clinton Ave and Greenkill this property is planned to be redeveloped ("Metro").
- **25.** Active Railroad Line. Rail traffic is quite loud, shakes nearby houses in neighborhood. There needs to be a sound buffer along active rail line, with trees or vegetation to help mask noise.
  - a. High school kids cut through path over railroad tracks by YMCA.
  - b. There needs to be a safe crossing for people to get from one side of the tracks to the other it is a barrier.
  - c. Many people use Wiltwyck Cemetery as an open space to walk, enjoy outdoors, like a park.
  - d. Parcel adjacent to cemetery between railroad tracks and Wilbur Ave this is owned by the city. Is there potential to expand park-like setting of cemetery to here, provide connection across tracks to neighborhoods on the west side?
  - e. Twaalfskill Brook runs through this area, gets buried. Should be daylighted.
- **26. Lawton Park Property.** This property by South Wall Street was considered for a housing development years ago, but it never happened. Still undeveloped. Potential opportunity to make this into an actual park?

### 27. Pine Street

- a. Vacant flag lot property identified on map is believed to be a historic burial ground for African Americans. Potential for historic site / interpretive / recognition?
- b. Existing commercial/medical office development on Pine Street Professional Plaza. This is currently underutilized, has much more parking than it uses. Site could be consolidated / cleaned up to provide some of that as greenspace. Potential for Food trucks.
- c. Pine Street Professional Park this site is believed to be historic burial ground.
- d. South Pine Street there is an existing community garden at 27 S. Pine Street.
- **28. Interior Block Open Space.** There is an interior block space bounded by Johnston Ave, Emerson, Main Street and Pearl Street – houses all around it with undeveloped space inside. Could this be an opportunity for a public space?

### 29. Community Garden

- a. There is an existing community garden in the vacant lot on Liberty Street, one block behind Library.
- 30. Henry Street / Pine Street neighborhood

a. There is a need in this residential area for a local playground / park space with adult activities.

### 31. Large lots on hill, southwest of Washington Ave

- a. This area has many large lots, undeveloped forested areas, Some vacant land. Would owners here be interested in conserving the land, protecting their privacy?
- b. Vacant parcel shown on map between Conway Place and Marius Street is not actually vacant has a house on it.

# Table Three Notes: City Wide Map

### 32. Esopus corridor

- a. Esopus Creek corridor has some active farm fields including the Native American Seed Sanctuary on an oxbow of the creek just west of the NYS Thruway.
- b. Other fields further downstream west of the North Manor Avenue include some habitat near wetland and tributaries noted as fragile by a participant.
- c. Area in general very flood-prone. Consider encouraging native tree plantings/maintaining tree cover along stream bank as a riparian buffer (though may need to resolve any issues associated with tree cover with flood control berm located in the area.)
- d. Creek has river access on north side at Town of Ulster Park—could create additional access on south (city) side. Creek has tree/debris areas blocking canoe/kayak navigation that is problematic.
- e. Participants noted ongoing concern over creek water quality, especially turbidity related to upstream activities including operation of dam/impoundments at Ashokan Reservoir.
- f. Corridor adjacent part of O&W Rail Trail project.
- g. Concern over combined sewer overflows contributing to water quality problems. Continue to need to retrofit/upgrade storm and sanitary sewer system to address this.

### 33. Rondout corridor

- a. Includes low-lying relatively flat areas prone to flooding as well as very steep upland areas nearby. Erosion problems noted along northern shoreline at outlet to Hudson.
- b. River access provided by several marinas important to maintain. Participant noted there was additional demand for boat/marina access that was not being met due to limited supply of dock space.
- c. Several larger parcels of primarily wooded land along upland areas along/near Rondout. Many of these have open space/habitat/scenic value. Several large parcels "private estates" in the area.
- d. Old hamlet of "Wilbur" at upper reach of Rondout in city perceived as physically disconnected from rest of city due to steepness of terrain and lack of pedestrian facilities (no sidewalks or publicly accessible paths along Wilbur Avenue).

Page 6 of 8

- e. Historic area (Bluestone port, Fitch Bluestone Company Office, etc.)
- f. Former quarry upland area—steep, wooded, some river views, "ice caves", bat habitat
- g. Downstream bike and pedestrian connections would be very good for residents of area connecting from Wilbur along waterfront to Strand Street out to Kingston Point.

### 34. Hudson corridor

- a. River very important habitat—concerns for water quality from discharge from storm sewer system and combined sewer overflows (where sanitary sewer combines discharge with storm sewer during major storm events, bypassing treatment facility). Of particular concern at Kingston Point Beach.
- b. Deep channel river access is potential to be recognized (e.g. at former Hutton Brickyard site off North Street).
- c. The Kingston-Poughkeepsie Deepwater Habitat (runs about 25 miles from near mouth of Esopus to Wappingers Creek) is one of the largest spawning areas for Atlantic sturgeon and is important for a number of species.
- d. Public waterfront access important—waterfront promenade (Kingston Greenline concept). Consider concept of continual connection north into Town of Ulster
- e. Lot of great views of Hudson River from this corridor.
- f. River shoreline habitat enhancements possible?

### 35. Other Streams

- a. Many participants interested in exploring options to "daylight" some of the streams that have been piped underground over the years; e.g., Tannery Brook.
- b. Concept of adding "green infrastructure" to urban environment; e.g., bioswales along drainage corridors, creating wetland treatment systems for stormwater runoff prior to discharge to receiving water, etc.. See <u>https://www.dec.ny.gov/lands/58930.html</u>

### 36. Street Trees, Parks Greenways, and Trails

- a. Interest in continuing to improve street tree management program in city—participants like the tree inventory and concept of infill of urban street trees.
- b. Consider updating city code to address street trees (more adaptive to setting, conditions and neighborhood, adding and removing certain species, etc.).
- c. Many participants wanted to continue city effort to improve pedestrian and biking facilities to better connect neighborhoods with park, open spaces and other destinations.
- d. Improve park connections (e.g., entrance to Hasbrouck Park "worst entrance ever" to a park—kind of invisible between two houses.)
- e. Cornell Park could use natural play space, arts/performance space (solar band stand). Consider potential for community garden on land adjacent to park to north.

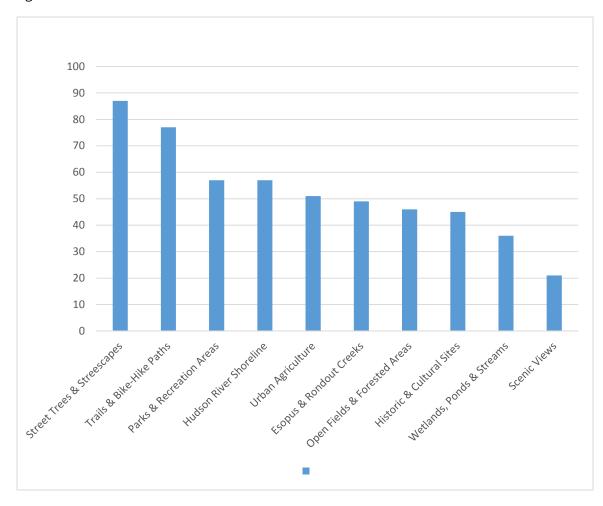
Page **7** of **8** 

- f. Future pocket park opportunities exist around city—create sites that have nice street frontage and are highly visible from the street to enhance public safety. Green space and park space needed in neighborhood between Albany Avenue and Cornell Street.
- g. Opportunities to protect undeveloped open spaces—in particular larger blocks of open land (e.g. west side of NYS Rt. 9W west of East Chester Street).
- h. Need safe RR crossing near active rail line and Greenkill Avenue.
- i. Encourage maintaining and adding pollinator habitat in all open spaces (e.g. species that support butterflies, bees, hummingbirds, etc.,) See <u>https://www.nwf.org/Garden-for-Wildlife/About/National-Initiatives/Plant-For-Pollinators</u>

Resource Prioritization Exercise		
Local Resource to Protect / Enhance	Participant Score	
Street Trees & Streetscapes	87	
Trails & Bike-Hike Paths	77	
Parks & Recreation Areas	57	
Hudson River Shoreline	57	
Urban Agriculture	51	
Esopus & Rondout Creeks	49	
Open Fields & Forested Areas	46	
Historic & Cultural Sites	45	
Wetlands, Ponds & Streams	36	
Scenic Views	21	

## Results of Prioritization Exercise:

Page 8 of 8



-	N	RESOUR	CE PRIORITI	ZATION	-
/	PARKS &	HISTORIC &	TRAILS & BIKE-	OPEN FIELDS	
	RECREATION AREAS	CULTURAL SITES	HIKE PATHS	& FORESTED AREAS	AGRICULTURE
		00000	<u>400000</u>	0000	00000
-		00000	00000	00000	000000
			0000000	00000	00000
		000	00000	46	51
	57 HUDSON RIVER	45 ESOPUS &	PONDS, 77	SCENIC	STREET TREES &
-	SHORELINE	RONDOUT	WETLANDS & STREAMS	VIEWS	STREETSCAPES
-	0000	CREEKS	000000 000000 000000	0000	0000000000
	00000	00000	00000	000	0000000
	000000	00000	- 00000	2	0000000
	57	49	20	41	000000
		-			6



### Kingston Conservation Advisory Council Monthly Meeting FINAL Minutes Kingston City Hall Common Council Chamber Date: May 14, 2019 6:00pm

**Council Members** Elizabeth Broad (excused), Lorraine Farina, Emilie Hauser (Vice-Chair), excused, Lynn Johnson, Kevin McEvoy (Secretary), Julie Noble (Chairperson), Casey Schwarz **Common Council Liaison:** Andrea Shaut (excused)

**Guests (partial list):** John Behan (Behan Planning), Gerald Berke, Tanya Garment, Laura Heady (DEC HREP), Steve Ladin, John Mickelson (Consultant for Kingston Natural Resources Inventory), Rich Schiafo, Rennie Scott-Childress (Kingston Common Council), Greg Shaheen (Kingston Land Trust) Officer Shultis (KPD), Don Tallerman, Emily Vail (HRWA), Ariel Zangla (Daily Freeman). See sign in sheet for full list.

- I. Welcome Guests and Public Comment: The Chairperson called the meeting to order at 6:05pm. Steve Ladin discussed the lagoon near Kingston Point Park as an area rich in habitat. Tanya Garment discussed the forest remnants of the Delaware Forest at the Kingston Business Park property as a significant area to be protected.
- II. Modifications to the Agenda: None
- **III. Review and Approval April 2019 Monthly Meeting Minutes:** Upon motion duly made by Casey, and seconded by Lynn, the minutes to the April meeting as amended were approved unanimously by the council members present.
- IV. Open Space Plan Public Meeting: Special Guest John Behan: Chairperson Julie Noble provided an introduction to John Behan, of Behan Planning, the consultant hired by the City to produce the Open Space Plan. Julie Noble also thanked Kingston Land Trust for their participation in the project. John provided a slide presentation of the draft Open Space Plan and next steps. John began with defining an open space plan as a document which outlines the desired goals for the future preservation and enhancement of both the natural and man-made resources which are important to the quality of life in a community and its benefits to protect water resources, maintain habitat, improve flood control, reduce noise pollution, provide recreation, conserve farmland, conserve scenic resources, steer future zoning policy and protect property values. John continued by presenting the importance of the role of the public in providing input to the plan including the takeaways and highlights from the Sept 25, 2018 public workshop (see notes on City website with link provided at bottom of this section). John read the open space vision from the draft plan. He briefly reviewed the Natural Resource Inventory, which was used in conjunction with CAC input to provide a spatial analysis of various resources to provide prioritization and a composite map which recommended three notable areas for protection, coastal and upland areas along and near the Hudson River, lowlands along the Esopus Creek and coastal and upland regions of and near Rondout Creek. Concerns along the Hudson River such as coastal flooding, invasive species management, brownfield remediation and ongoing effluent pollution were presented with specific recommendations to restore and naturalize the shoreline habitat, complete the Empire State Trail and secure public access, protect larger sections of upland habitat and secure scenic views and overlooks. Rondout Creek was discussed with respect to the Greenline, a blueway trail for kayaks and canoes, protecting upland areas using low impact conservation design and preserving and restoring shoreline habitat and stream corridors in tributaries of the creek. Esopus Creek was presented as providing access for recreational water based uses such as kayaks and canoes, connection to the Linear Park Uptown section of the Greenline, preserving wetlands, farmlands and shoreline habitat. John Mickelson and Laura Heady spoke from the audience concerning the Natural Resource Inventory, the Habitat Summary and the Hudsonia Habitat Map utilized in the development of the draft Open Space Plan.

John Behan then went over the Open Space Vision Map which illustrated 10 year goals including the Hudson shoreline and uplands, the Rondout Creek corridor and uplands, the forest matrix of the City and community gardens, neighborhood parks, protecting and restoring stream corridors and planting new street trees in the built urban sections of the City as well as protecting farmland, wetlands and providing trail access to Esopus Creek area. Greg Shaheen, John Mickelson and Laura Heady, speaking from the audience, each discussed conservation techniques with respect to trail and land management. John Behan discussed implementation of the open space plan and the importance to work with various partners including landowners, land trusts and other non-profits, various governmental agencies, business interests and the public. Next steps presented were adoption of the plan, collaboration between interested partners, establishing priorities, implementation of zoning to include recommendations from the Open Space Plan, documenting input from this meeting, discussing priorities with CAC and revising the draft plan, based on comments heard today and during the public comment period. The Chairperson informed the attendees regarding the open public comment period for the Open Space Plan closing June 14 with comments to be sent via email to: <a href="mailto:cac@kingston-ny.gov">cac@kingston-ny.gov</a>. The City website link to the Open Space Plan is below: <a href="https://www.kingston-ny.gov/content/8399/8491/8495/10452/10485.aspx">https://www.kingston-ny.gov/content/8399/8491/8495/10452/10485.aspx</a>

V. Adjournment: Upon motion made by Casey and seconded by Kevin, the Council members present unanimously agreed to adjourn the meeting at 7:28 PM.

# Mission: Ensure the conservation of the City of Kingston's natural resources and the enhancement and protection of its environment while fostering unified action on environmental matters.

Note that website links are informational only. The Commission makes no representations as to content therein. These minutes represent a summarization of the meeting and not a transcription.

# APPENDIX B

# NATURAL RESOURCE SCORING

# Kington NY Open Space Plan – Natural Resource Scoring

# Water Resources - Prioritization Scoring Criteria

Feature	Points	Notes
NYSDEC Wetlands and 100' regulated buffer area	3 points	NYSDEC wetlands are important to water quality due to their size (12.4+ acre).
National Wetland Inventory wetlands and 100' buffer ( <i>outside</i> <i>NYSDEC</i> )	3 points: ≤ 100' from DEC Wetland 2 points: > 100' from DEC Wetland	NWI wetlands within 100' of DEC wetland are considered contributing to the NYSDEC network, regardless of size and thus also receive 3 points.
Other wetlands and hydric soils	2 points	
Riparian buffers	3 points	Using 2018 NYNHP layer
Surface waters and streams	<ul> <li>3 points: within 100' of Class AA or A</li> <li>2 points: from 100-200' of Class AA or A</li> <li>2 points: all non-AA/A surface waters and/or within 100' of Class B, Class C(T) or (TS)</li> <li>1 point: within 100' of Class C</li> <li>1 pt – within 50' of All others</li> </ul>	For area of overlapping water buffers the highest order buffer is used, buffer areas are not "double counted." Since riparian areas are a more defined type of buffer, the riparian score supersedes the stream buffer score in areas of overlap.
Soil Permeability	3 points: Well/Moderately well drained 2 points: Excessively /Somewhat Excessively drained; Poorly/ Somewhat poorly drained	Want to preserve the best draining soil to allow for storm water infiltration and filtering, however development in less suitable soils (excessive or poorly drained soils) could have a larger negative impact on water quality.
Unconfined aquifers	2 points	Potential drinking water source, can be easily contaminated to downstream communities
Floodplains	1 points: floodplain areas outside of other water buffer zones	
Vernal pools	3 points: Vernal pool plus 300' buffer	

# **Ecological Resources - Prioritization Scoring Criteria**

Feature	Points	Notes
Biologically Important Area - Terrestrial	3 points	
Biologically Important Area - Aquatic	3 points	
Tree canopy	3 points	Areas with >40% tree canopy
Terrestrial corridors	2 points	
Sub Aquatic Vegetation	2 points	Areas within 100 feet of sub aquatic vegetation
Steep Slopes	3 points: 8-25% slope 2 points: > 25% slope	Slopes 8-25% are considered developable, however there is an increased risk of water quality degradation. Slopes over 25% are considered less vulnerable to development due to economics, but still large impact if disturbed.

# **Cultural & Recreation Resources - Prioritization Scoring Criteria**

Feature	Points	Notes
Historic and Cultural Sites	2 points 1 point: within 200' of sites	Used historic districts, cemeteries, and large sites as well as 150' diameter buffer around historic points outside of historic district
Existing Parks	2 points 1 point: within 200' of sites	
Existing and planned trails	2 Points – 75' corridor 1 point: within 200' of corridor	

# Agricultural Resources - Prioritization Scoring Criteria

Feature	Points	Notes	
Active Farmland	4 points: 10 - 19 contiguous acres 3 points: < 10 contiguous acres Note largest continuous ag is 19 acres	Larger areas of farmland provide greater production value and are also more critical to keep in production.	
Community Gardens	4 points 3 points: 200' buffer of community garden	YMCA Farm Project, South Pine Street Farm and Rondout Community Garden	
Farmland Soils	3 points: Prime 2 points: Statewide Importance 1 point: Prime if drained	Farmland soils, in theory, provide the best conditions for successful agricultural crops	
Agricultural land within 200' of watercourse	1 point: Applies to farmland only	Ag land close to streams can support water quality if managed properly	
Buffer area of Agricultural land	2 points: Forest within 1/8-mile of farmland 1 point: other non-ag land within 1/8-mile of farmland	Non-ag land in close proximity to farm land buffers the farmland from other uses and also provides areas for potential expansion	

# Climate Resiliency - Prioritization Scoring Criteria

Feature	Points	Notes	
Climate Resiliency	<ul> <li>4 points: Far Above Average (&gt;2 SD)</li> <li>3 points: Above Average (1 SD to 2 SD)</li> <li>2 points: Slightly Above Average (0.5 to 1 SD)</li> <li>1 point: Average (-0.5 to 0.5 SD)</li> </ul>	The Nature Conservancy (TNC) did an extensive analysis for climate resilient landscapes and their results were used as the basis for the scoring.	
Scenic Hudson SLAMM tidal wetland data	4 points: "Resilient" wetlands 4 points: "New wetlands" 1 points: "new wetland conflict" <i>Conflict refers to areas that are</i> <i>currently developed</i>	Scenic Hudson modeled future wetlands based on sea level rise models and classified areas that would lose wetlands (lost), maintain wetlands (resilient), and gain wetlands (new or new with conflict). Areas that will maintain wetlands or are areas that could support future wetlands are most important in terms of climate resiliency. Tidal wetland scores are in lieu of TNC resiliency scores where they are higher, otherwise the TNC score is used as TNC included wetlands in their analysis.	